

ODYSSEY | ODYSSÉE

ADMINISTRATIVE AND FINANCIAL GUIDE





The information is similar in both the English and French versions. Therefore, the English text is intended for language assistants, teachers, instructors, and supervisors working in English. The French text is intended for those working in French.

Table of contents

NOTE TO LANGUAGE ASSISTANTS	1
NOTE TO TEACHERS, INSTRUCTORS, AND SUPERVISORS	1
BACKGROUND	
History	
Objectives of Odyssey	
Management of Odyssey	
ROLE AND RESPONSIBILITIES OF LANGUAGE ASSISTANTS	
Your role as a language assistant	
Description of tasks	
How activities are planned and organized	
Training sessions	
Evaluation of Odyssey	
Personal information	7
What happens in case of withdrawal or resignation?	7
What happens in case of dismissal?	7
ROLES AND RESPONSIBILITIES OF TEACHERS, INSTRUCTORS, AND SUPERV	ISORS OF LANGUAGE
ASSISTANTS	8
Teachers and instructors of language assistants	8
Supervisors of language assistants	
GENERAL ADMINISTRATION	10
Working hours (25 hours per week)	10
Schedule	10
Housing	10
Holidays and days off	10
Criminal records	10
Conditions and release	
Renewal	11
FINANCIAL INFORMATION – SALARY AND BENEFITS	13
Employer	13
Salary	13
Employer's contributions	13
Interprovincial/territorial travel allowance	13
Allowance for the Pan-Canadian Training Session	
Allowance for provincial/territorial or local training sessions	16
Taxes	
Procedure for reimbursement to employer	18

GLOSSARY19
APPENDIX A21
Table of disbursements for the employer
APPENDIX B
Interprovincial/territorial travel allowance
APPENDIX C
Map of Canada23
APPENDIX D
Map of Ontario - See insets, p. 25
APPENDIX E
Map of Quebec - See insets, pp. 29-30
APPENDIX F
Example of Request for reimbursement
APPENDIX G34
Example of Confirmation of completed duties up to November 30
APPENDIX H35
Example of Summary of disbursements
APPENDIX I
List of coordinators

NOTE TO LANGUAGE ASSISTANTS

Congratulations! You have been selected from among many candidates to take up a position as a language assistant. Provincial and territorial coordinators, the Council of Ministers of Education, Canada (CMEC), and the Department of Canadian Heritage are very happy to welcome you among some 400 language assistants who will participate in the program across the country.

You will play a key role in the lives of many young people. You have a unique opportunity to share your culture with them as well as to enhance their second language skills. This experience will also help you practice your own second language and discover another of Canada's cultural communities. Your horizons will be broadened, and doors will be opened to you.

We hope that you will take full advantage of your Odyssey experience, that you will take the time to get to know the culture of the province or territory where you will be working, and that you will make new friends.

We wish you a very successful Odyssey!

NOTE TO TEACHERS, INSTRUCTORS, AND SUPERVISORS

The success of Odyssey is contingent upon the dedication of all involved. We would like to take this opportunity to acknowledge the very important role that you have played and continue to play in this program. Across the country, teachers, instructors, and supervisors like you work tirelessly to ensure that the Odyssey program runs smoothly.

Thank you for the ongoing commitment that has ensured the continued success of the program for over 45 years.

NOTE: A glossary explains the terms used in this guide (see page 19).

¹ Hereinafter called "coordinators."

BACKGROUND

History

To promote Canada's official languages, the Official-Language Monitor Program (OLMP) was created in 1973 for part-time monitors and in 1977 for full-time monitors. Since its inception, the program has welcomed over 37,000 participants.

In 2004, the name and image of the program were modernized, and OLMP became Odyssey for full-time language assistants.

Odyssey remains an excellent example of collaboration between provinces and territories and the Government of Canada. It aims to foster the use of Canada's official languages by giving young people an opportunity to share their language and culture with students in other provinces and territories.

Objectives of Odyssey

There are three streams within Odyssey: English as a second language (ESL), French as a second language (FSL), and French as a first language (FFL).

English and French as a second language (ESL and FSL)

In the ESL and FSL streams, language assistants are assigned to an educational institution to help second-language teachers or instructors encourage students to interact in the language they are studying and to raise their awareness of the culture associated with that language.

French as a first language (FFL)

In the FFL stream, language assistants are assigned to regions where francophones live in a language minority setting but where French is used at all times in educational institutions. Together with teachers, language assistants for French as a first language help to develop students' knowledge of their language and culture and build their cultural identity by instilling pride and a sense of belonging to the francophone world.

This guide applies to the ESL stream.

Management of Odyssey

Funded by the Department of Canadian Heritage, Odyssey is administered at three levels: pan-Canadian, provincial/territorial, and local.

CMEC is responsible for management at the pan-Canadian level. Decentralized administration of the program is provided by the provinces and territories. Local administration is the responsibility of supervisors, who, in cooperation with coordinators, oversee the work of the language assistants.

ROLE AND RESPONSIBILITIES OF LANGUAGE ASSISTANTS

Your role as a language assistant

You will be considered a staff member and will be setting an example for the students. Therefore, your behaviour must be exemplary, and you must observe the rules of the educational institution in which you are working.

Elementary and secondary levels

At the elementary and secondary levels, you will work mostly to prepare activities focusing on oral comprehension and oral expression. You are called upon to create activities reflecting everyday communication situations to help students improve their language skills while experiencing relevant situations in English. These activities will also offer cultural content to those who use English as a second language. You will lead these classroom activities working with the teacher, or you may work with a small group of students in a separate room.

Postsecondary level

In Quebec, some language assistants in the ESL stream may be working at the college level. At the provincial training session that takes place in the fall, specific training on program promotion in language classes is provided to language assistants assigned to work in cégeps.

At the postsecondary level, your role as a language assistant will be somewhat different. You may not necessarily work in a classroom with an instructor. You might be called upon to create and lead activities that will allow students to express themselves in English. You will also need to stimulate exchanges between students to promote language and culture.

Description of tasks

Under the supervision of the teacher or instructor, your tasks may include the following:

- encouraging students to participate in oral communication activities;
- preparing activities that focus on conversation skills and on learning the culture in order to complement the curriculum taught by the teacher or instructor;
- leading small groups of two to 10 students in conversation activities in order to complement the curriculum taught by the teacher or instructor;
- motivating students to learn the language;
- encouraging students to appreciate your culture while respecting other cultures;
- participating in evening and weekend cultural activities;
- leading online language learning activities;
- helping students in the language lab, at the postsecondary level, although this task must be kept to a minimum; helping in the lab is just meant to reinforce students' conversation skills. The teacher or instructor must also be present and remains solely responsible for supervising students.

In addition, you should be available to meet the teacher or instructor at least once a week.

As a language assistant, **you must not undertake** tasks normally reserved for teachers, such as:

- taking full responsibility for an entire classroom;
- replacing a teacher or instructor in a task specific to their position: preparing and delivering course content and supervising students;
- supervising groups of more than 10 students while the teacher or instructor is not in the classroom;
- providing tutoring;
- performing administrative tasks expressly assigned to the teacher or instructor;
- marking assignments or tests or taking part in examination-related tasks;
- taking responsibility for special-needs students or students with behavioural or learning difficulties.

You must be able to work independently, take initiative, and show a strong sense of responsibility. You must inform your supervisor immediately of any problem that might arise in the course of your work.

NOTE: Language assistants do not have the required qualifications to provide services for special-needs students. If you are asked to work with students who have behavioural/emotional disorders or other special needs, your role must be limited to performing language activities. Furthermore, the institution must have received prior approval from the coordinator. Ultimately, the role of language assistants is first and foremost to enrich students' learning, whether in the classroom in the presence of the teacher or instructor or outside the classroom working with small groups, and is never to perform teaching tasks assigned to teachers or instructors.

How activities are planned and organized

Under the supervision of the teacher or instructor, you will work closely on the preparation of cultural and linguistic activities. We strongly recommend that you cultivate a good relationship with this person and meet with them regularly to talk about the outline of your activity plan. They will guide you in your choice of activities and will encourage new ideas.

Students' level of language skills, the frequency of meetings, the availability of instructional materials and facilities, and your flexibility in choosing activities will vary from one institution to another. You should plan activities according to the size of the group of students, and you should be prepared to adjust to each situation to the best of your ability.

Need ideas? Your coordinator will provide you with login credentials to access the Activity Portal where you will be able to sort through fellow language assistants' tried and true activities!

(www.englishfrench.ca/odyssey/activity-portal/)

POSSIBLE TASKS FOR LANGUAGE ASSISTANTS

IN GENERAL, YOU CAN HELP STUDENTS	AT THE KINDERGARTEN AND ELEMENTARY LEVELS, YOU CAN HELP STUDENTS	AT INTERMEDIATE AND SECONDARY LEVELS, YOU CAN	AT THE POSTSECONDARY LEVEL, YOU CAN HELP STUDENTS
review the vocabulary acquired through different activities you have prepared	review the vocabulary acquired through different activities you have prepared	undertake projects with students to make them more aware of Anglophone culture	improve their oral communication skills
learn songs	learn songs	set up an English club, a student radio program in the target language, a debating or reading club, etc.	learn certain terms and expressions (vocabulary enrichment) in small groups
learn games that you will prepare and lead	learn games that you will prepare and lead	put on plays or improvisation activities and keep a personal journal, etc.	become familiar with Anglophone culture through sociocultural activities
take part in conversations in student groups	take part in conversations in student groups	create a correspondence project	set up an Anglophone circle
learn more about the culture of your own region	learn more about the culture of your own region improve their pronunciation	set up a dance group, lead a sport activity, etc.	set up a student radio program in English
	practice speaking during extracurricular activities (e.g., immersion in another class such as physical education)		

Remember to bring along anything that could help you tell students about your home province or territory: posters, videos, music, postcards, tourist brochures, books, slides, photographs, magazines, and other materials.

Training sessions

Pan-Canadian Training Session*

In late August or early September, first-time language assistants participating in Odyssey must attend the **compulsory** Pan-Canadian Training Session. You should also attend the provincial and territorial sessions organized during the year.

If you cannot attend a training session, let your coordinator know as soon as possible.

Absence without justification may lead to a reduction in pay or other disciplinary measures, up to and including dismissal.

The objectives of the Pan-Canadian Training Session are:

- to give you a better understanding of your role as a language assistant
- to give you some key pedagogical tips and techniques to prepare you to work with your students
- to introduce you to your Odyssey support network (coordinators, workshop leaders, current and former language assistants)

Participation in activities and workshops at the Pan-Canadian Training Session is compulsory.

* Please note that due to the COVID-19 pandemic, the in-person Pan-Canadian Training Session will be replaced with a digital online training session in September. Specific details will be communicated to language assistants by their respective provincial and territorial coordinators.

Please note the following:

- Attendance will be taken at the beginning of each workshop.
- Smoking is not allowed in the rooms.
- Language assistants may not keep pets in their rooms.
- Rooms are double occupancy, and you will be paired with another language assistant as a roommate. This is compulsory and determined by the coordinator.
- If your permanent residence is 350 km or more from the training session venue, you may stay at the hotel the evening prior to the opening of the session.

Hotel arrangements are made by the coordinator. You will have another language assistant as a roommate. **It's part of the experience!** For any additional questions or information, you must contact your coordinator prior to arriving at the session.

Provincial/territorial and local training sessions

During the program year, provinces and territories also organize training sessions in which you must participate. Coordinators count in-year training hours as regular working hours. Get in touch with your coordinator to obtain more information.

² Lists of coordinators is found in Appendix I.

Evaluation of Odyssey

During the program year, you will receive one or more evaluation questionnaires that you must complete as directed by your coordinator. These evaluations help your coordinator evaluate your work. In addition, the CMEC Secretariat sends out an electronic survey to help gauge participants' experience in the program.

Personal information

You must provide your coordinator or supervisor with your mailing address, email address, and telephone number. It is important that you inform them as quickly as possible of any change in your personal information. If you have special needs during your stay, please contact your coordinator or supervisor. Language assistants are asked to keep their Odyssey online profile up-to-date, should any changes occur to their contact information.

What happens in case of withdrawal or resignation?

If you decide to withdraw your application *prior to* taking up your position (withdrawal) or to leave your position *during the program year* (resignation), you must immediately inform your educational institution, your supervisor, and your coordinator by providing written notice of your reasons and, in the case of resignation, the date of your departure. In addition, if you resign, you must settle all your financial obligations at the time of your resignation.

Language assistants who leave their positions prior to the end of the program year will not receive a travel allowance to return home. There may be further implications in other provinces or territories.

What happens in case of dismissal?

If a supervisor determines that you are not properly carrying out your tasks, you will be informed in person and in writing that you have been placed on probation. If no improvement is noted during the probationary period, the supervisor will consult the coordinator to decide on the next steps.

In the case of dismissal, the supervisor will provide you with at least two weeks' written notice, setting out the reasons for your dismissal and the date you are to leave your position. If the supervisor determines that it is preferable for you to leave immediately, you will receive two weeks' salary in lieu of notice.

ROLES AND RESPONSIBILITIES OF TEACHERS, INSTRUCTORS, AND SUPERVISORS OF LANGUAGE ASSISTANTS

Teachers and instructors of language assistants

As a teacher or instructor responsible for a language assistant, your first task is to ensure that the language assistant fits in comfortably in the workplace.

You are also responsible for the following:

- giving the language assistant a tour of the institution and introducing them to the staff and administration
- helping the language assistant become familiar with the guidelines of the educational institution
- providing the language assistant with information about the education system of the host province or territory
- briefing the language assistant on language learning activities organized in the educational institution
- coordinating and planning the language assistant's schedule in collaboration with them
- discussing the role of the language assistant and that of the teacher or instructor within Odyssey
- providing liaison with other teachers or instructors
- advising the language assistant on the choice of activities, while encouraging them to explore new ideas
- meeting the language assistant at least once a week

NOTE: Language assistants do not have the required qualifications to provide services for special-needs students. If they are asked to work with students who have behavioural/emotional disorders or other special needs, their role must be limited to performing language activities. Furthermore, the institution must have received prior approval from the coordinator.

Supervisors of language assistants

The supervisor is designated by the employer to coordinate the language assistant's activities and to administer Odyssey at the local level.

As a supervisor, you must ensure that the language assistant is treated fairly and equitably. You must also stay in close contact with the educational institution and the coordinator.

As the person responsible for relations between the language assistant and the employer, you are required to do the following:

Don't forget to congratulate language assistants for a job well done. Encourage them in their efforts!

- assign the language assistant to an educational institution in consultation with the coordinator
- ensure that the language assistant is greeted at the workplace
- inform staff, especially the principal of the school or the head administrator of the postsecondary

institution and the faculty, of the language assistant's role and the role of the teacher(s) or instructor(s) who will work with them

- ensure regular follow-up with the language assistant and teaching staff throughout the year at the educational institution
- facilitate processes related to payroll, reimbursement of expenses, and all other administrative matters

If the language assistant is not performing appropriately in their position, you must follow these steps:

- 1. discuss the expectations of the establishment and the rules of the program with the language assistant to ensure that all parties understand the role of a language assistant
- 2. advise the language assistant in person and in writing that they have been placed on probation
- 3. consult the coordinator to decide on the next steps if no improvement occurs during the probationary period
- 4. if the situation continues, give the language assistant a dismissal notice* with the coordinator's approval, specifying the reasons for dismissal

Supervisors are to ensure that language assistants **do not perform the work** normally assigned to teaching staff, for example:

- taking full responsibility for an entire classroom
- replacing a teacher or instructor in a task specific to their position
- supervising groups of more than 10 students while the teacher or instructor is not in the classroom
- providing tutoring
- performing administrative tasks expressly assigned to the teacher or instructor
- marking assignments or tests or taking part in examination-related tasks
- taking responsibility for special-needs students or students with behavioural or learning difficulties

NOTE: Language assistants may help students with language labs at the postsecondary level, but this task must be kept to a minimum.

^{*}Language assistants are to receive two weeks' salary following the notice of dismissal. It is up to the educational institution to decide whether the language assistant will continue working during those two weeks or leave the position immediately.

GENERAL ADMINISTRATION

Working hours (25 hours per week)

Language assistants work at an educational institution for nine months (early September to late May), 20 hours per week of work with students and up to 5 hours per week of preparation, for a total of 25 hours per week.

The educational institution may count time spent by language assistants on other activities with students (e.g., theatre club, leading a lunch-hour student radio program, immersion weekend, field trips, and cultural evenings) as working hours.

NOTE: Verify with the coordinator the policy in place concerning recess and short breaks between classes.

Schedule

- Language assistants must provide their coordinator with their timetable no later than September 30. The schedule must be signed by the language assistant and their supervisor.
- Language assistants must inform their supervisor of any subsequent change to their schedule.
- Language assistants should inform their supervisor of any issue related to hours or working conditions (e.g., too many students, excessive hours).

Housing

The coordinator of the province that you will be working in may be able to assist you in finding accommodation. Many language assistants have used websites like Kijiji and Craigslist, local newspapers, or online housing postings to find appropriate accommodation. Be proactive in your search to find housing! Please note that some landlords may require a letter of reference and the first and last month's rent.

Holidays and days off

Holidays, days off, and institutional closings due to unforeseen circumstances (weather, strikes, etc.), or sick days are determined by the coordinator, with the educational institution's approval.

Criminal records

Language assistants must provide criminal record and vulnerable sector checks to the hiring school board. Language assistants will not be able to start working without this verification. The administrative process for obtaining criminal record and vulnerable sector checks will vary for each school board. It is therefore recommended that language assistants contact their respective school board before obtaining their documents. The acceptance letter will provide

language assistants with the name of the agent responsible for the verifications required at their school board.

The agency check should be obtained in the region where the permanent residence of the language assistant is located. It may be that your police department requests a document of understanding for the criminal record check. If that is the case, if you live in Quebec, please contact your school board in order to obtain a personal invitation requesting a criminal record check with the registry of vulnerable people. The invitation should contain the date, the contact information of the school board outside Quebec, the name of the language assistant and a confirmation that this language assistant is hired.

Please note that a criminal record check may require eight to 10 weeks to obtain and that you cannot start work without it. A fee is generally charged for the check. The criminal record check must be provided prior to the start of your employment; however, you can apply for the program before receiving it.

Conditions and release

By accepting a position with Odyssey, language assistants explicitly undertake to do the following:

Odyssey may be considered as a co-op placement. If you are continuing your studies, you may receive credits for it. Check with the institution where you wish the credits to be transferred.

- accept and abide by the policies and regulations of the host educational institution that employs them
- respect and abide by any and all laws of Canada and of the province or territory and the municipality in which the educational institution is located
- release the Corporation of the Council of Ministers of Education, Canada (CCMEC), the provinces and territories, their agents, and staff from any claim, action, loss, or damage that the language assistant may have against the CCMEC, CMEC, and its Secretariat in any way related to Odyssey.

Renewal

It is possible for a language assistant to participate in Odyssey a second time. It should be noted that this privilege is not granted automatically and that renewal is not guaranteed since priority may be given to first-year applicants.

A language assistant who wants to apply for a second time should do the following:

- update their online profile for the following school year
- provide two copies of one or two letters of recommendation if applicable from the teacher or instructor or the principal of the educational institution where they are currently employed

The letter of recommendation must be sent directly to the coordinator of the province or territory in which the language assistant is currently working.

Second-year candidates will be notified if they have been accepted at the same time as first-year candidates.

If a language assistant wants to participate in Odyssey the following year, they will not have to take part in an interview. However, language assistants who wish to participate *in the other official language* will be required to attend an interview. If an experienced language assistant is re-applying after several years of not participating, they may be requested by the coordinator to submit a recommendation letter from Odyssey and participate in an interview.

FINANCIAL INFORMATION – SALARY AND BENEFITS

Employer³

The employer is the school board, division, district, authority, or the educational institution where the language assistant works. Every language assistant signs an employment contract with his/her employer. **Please note that language assistants are not unionized.**

Salary

The gross salary is \$25,000, covering September to May. It includes vacation or holiday pay, as well as any other benefits paid by the employer to the language assistant.

Payment terms may vary depending on the employer, but language assistants are to receive a payment **at least** once a month. The first payment is to be made only after the language assistant has started work, but no later than one month after they take up the position.

Although payment for statutory holidays, the holiday season, spring break/reading week, and professional development days varies among provinces and territories, language assistants **must be** remunerated for those periods.

Employer's contributions

The employer will pay the employer's contributions to the Canada Pension Plan (CPP) or the Régime des rentes du Québec (RRQ), Employment Insurance (EI), and any other compulsory provincial/territorial plans. Employer's contributions are not refundable. Language assistants' contributions are deducted from their salary.

Interprovincial/territorial travel allowance4

Beginning- and end-of-year travel

At the beginning and end of their placements, language assistants, including those taking up their positions after December 31, are eligible for the interprovincial/territorial travel allowance if they must move outside their home province or territory to work and if their permanent residence is more than 200 km from their workplace. This allowance will compensate part of the travel costs incurred between their permanent residence and their workplace.

Any language assistant assigned to work in a location (outside Quebec and the territories) situated more than 300 km from an airport serviced by a major airline would receive an additional amount of \$100 when travel allowances are calculated in Appendix B.

NOTE: For administrative purposes, both Ontario and Quebec are divided into two regions (see Appendix D and Appendix E).

³ The table of disbursements for the employer indicates the salary and the allowances is found in Appendix A.

⁴ The amount of the travel allowance is set out in Appendix B.

Language assistants who are from out of province/territory but who are recruited locally are not eligible for the beginning-of-year travel allowances. However, they are eligible for the end-of-year travel allowance.

Language assistants who leave their positions prior to the end of the program year will not receive a travel allowance to return home.

Coordinators will inform the employer and the office of the Official Languages unit, CMEC Secretariat, **by September 15 at the latest**, of the amount of the travel allowances to be paid.

Employers will **automatically** pay the beginning-of-year travel allowance to eligible language assistants **within 20 working days following the beginning of their employment,** according to the rates set out in Appendix B.

Similarly, employers will **automatically** pay the end-of-year travel allowance to eligible language assistants **15 days prior to the end of their employment,** according to the rates set out in Appendix B.

Language assistants who start **after December 31** will receive the beginning- and end-of-year travel allowances.

NOTE: The beginning- and end-of-year travel allowances are non-taxable.

Mid-year travel allowance

Language assistants who are required to move outside their home province or territory to work and whose permanent residence is more than 200 km from their workplace are entitled to a mid-year travel allowance.

Coordinators will inform the employer and the office of the Official Languages unit, CMEC Secretariat **by September 15 at the latest,** of the total amount of mid-year travel allowances to be paid.

Employers must automatically make the following payments to eligible language assistants:

- the first portion of the mid-year travel allowance in early December
- the second portion of the mid-year travel allowance in January after the academic year resumes

The mid-year travel allowance is taxable and must be entered on the T-4 (Relevé 1 in Quebec) issued by the employer.

Depending on budget availability, coordinators may have a limited budget amount available to assist language assistant placements in remote regions. If awarded in a given year, this amount is taxable and must be reported by the employer in the miscellaneous column in Appendix H1.

Allowance for the Pan-Canadian Training Session

Compulsory Pan-Canadian Training Session* (First-year language assistants)

*Please note that due to the COVID-19 pandemic, the in-person Pan-Canadian Training Session will be replaced with a digital online training session in September. Specific details will be communicated to language assistants by their respective provincial and territorial coordinators. Therefore, the travel allowance for the Pan-Canadian Training Session will not be applicable in the 2021–22 school year.

Language assistants will be eligible for a \$225 (taxable benefit) allowance to assist with online learning, technology, and equipment needs. Employers shall **automatically** pay this allowance to language assistants, as soon as possible and within 20 working days following their official start date.

Please disregard the rest of this section, as it is not applicable for the 2021–22 school year.

Language assistants are reimbursed for part of the expenses they incur to travel from their permanent residence to the Pan-Canadian Training Session and then to their workplace.

Travel expenses incurred between a language assistant's permanent residence and the training session venue are deemed to be training expenses. The part of the travel expenses from the training session to the workplace is covered by the beginning-of-year travel allowance. For language assistants returning to work in their home province or territory following the Pan-Canadian Training Session, the total amount of expenses is considered a training expense.

Language assistants who live outside the province of Quebec are eligible for a travel allowance, according to the rates set out in Appendix B.

Language assistants residing in Quebec and assigned to work outside the province will be compensated **according to the schedule below** for their travel to the training session. Expenses incurred to travel from the Pan-Canadian Training Session to the workplace are considered to be travel allowances as set out in Appendix B.

• 0 to 200 km: no reimbursement

between 201 km and 400 km: \$75

between 401 km and 600 km: \$100

• between 601 km and 850 km: \$175

more than 851 km: \$300.

Language assistants assigned to work in Quebec will be compensated, as set out above, for their travel from the Pan-Canadian Training Session to their workplace.

Language assistants will not be reimbursed for extra costs incurred to return home before taking up their duties.

Coordinators will inform the employer and the office of the Official Languages unit, CMEC Secretariat, by September 15 at the latest, of the total amount of each travel allowance to be paid.

Here are three examples of travel from a language assistant's residence to the session and then to the host province.

Example 1

Language assistant with a permanent address in Ontario South assigned to work in Newfoundland and Labrador

From Ontario South to Quebec South: \$200

- training session allowance

\$200 + \$550 = \$750

From Quebec South to Newfoundland and Labrador: . . . \$550

interprovincial travel

Example 2

Language assistant with a permanent address in British Columbia assigned to work in Quebec North (Saguenay)

From British Columbia to Quebec South: \$625

- training session allowance

- travel within Quebec (211 km)

\$625 + \$75 = \$700

Example 3

Language assistant with a permanent address in Quebec South (Montreal) assigned to work in Quebec South (Sherbrooke)

From Quebec to Sherbrooke (237 km): . . .

- travel within Quebec

From Montreal to Quebec (254 km): \$75

training session allowance

\$75 + \$75 = \$150

NOTE: When accommodation expenses for language assistants are paid directly by the province or territory, they are not reimbursed by CMEC.

Allowance for provincial/territorial or local training

sessions

Most expenses are reimbursed at fixed rates indicated by coordinators. These expenses must not exceed the established rates of CMEC's reimbursement policy. Exceptional requests must be authorized by the Official Languages unit, CMEC Secretariat.

Language assistants must fill out a Request for reimbursement (Appendix F) to obtain the reimbursement of costs incurred when attending provincial/territorial or local training sessions. This form must be provided to the employer, along with original receipts for accommodation and transportation, as indicated by the coordinator. Receipts are not required for meals.

Coordinators will set out in writing the requirements in respect of accommodation, meals, and travel expenses and provide these to employers and to the CMEC. No advance payments will be made for travel and accommodation expenses incurred to participate in training sessions. The

employer will reimburse language assistants for expenses incurred as soon as possible following receipt of the *Request for reimbursement*.

Language assistants must provide the *Request for reimbursement* to their employer within 15 days following the end of the training session.

Taxes

Salary

The salary is **taxable** and must be included on the T-4 (Relevé 1 in Quebec) issued by the employer to the language assistant.

Travel allowances

Travel allowances paid at the beginning and at the end of the employment period and those paid for attendance at provincial or territorial training sessions **are not taxable** nor are they subject to CPP or RRQ, EI, or any other provincial or territorial plan because the travel is required for the job. However, mid-year travel allowances are taxable and subject to CPP, RRQ, EI, and any other provincial or territorial plan because the trips are vacations or for pleasure.

TABLE OF TAXABLE AND NON-TAXABLE PAYMENTS

SALARY	TRAVEL AT BEGINNING AND END OF YEAR	MID-YEAR TRAVEL	TRAVEL FOR TRAINING SESSIONS
Taxable	Non-taxable	Taxable	Non-taxable
T-4 (Relevé 1 in	Not subject to CPP* or	T-4 (Relevé 1 in	Not subject to CPP*
Quebec) issued by the	RRQ,** EI,*** or any	Quebec) issued by the	or RRQ,** EI,*** or
employer	other provincial or	employer	any other provincial
	territorial plan		or territorial plan

^{*}Canada Pension Plan (CPP) ** Régime des rentes du Québec (RRQ) *** Employment Insurance (EI)

Procedure for reimbursement to employer

CMEC will make three payments to the employer during the program year. The gross monthly salary is not to exceed \$2,778, and the gross total salary is not to exceed \$25,000 for the mandate.

REIMBURSEMENT PROCEDURE

STEPS	1 st PAYMENT (ADVANCE)	2 nd PAYMENT	3 rd AND LAST PAYMENT
	This payment is an advance	This payment covers the actual	This payment covers the balance
	to cover the estimated	eligible expenses associated	of actual eligible costs associated
	eligible expenses associated	with the employment of a	with the employment of the
	with the employment of a	language assistant from	language assistant for the months
	language assistant from	September to the end of March	of April and May that are
	September to the end of	(less advance received) and is	included in the fiscal year of April
	November.	included in the fiscal year of the	1 to March 31.
		program from April 1 to March	
		31.	
1 st step	The coordinator prepares	The educational institution	The educational institution
	the Confirmation of	completes the Summary of	completes the Summary of
	completed duties up to	disbursements (Appendix H1)	disbursements (Appendix H2) for
	November 30 (Appendix G)	for the actual expenses from	the actual expenses of the
	and approves it in the	September to March (less the	months of April and May and
	database. Once approved,	advance received) and sends a	sends a signed and scanned copy
	CMEC automatically	signed and scanned copy to the	to the coordinator for approval
	receives an email	coordinator for approval by	by June 15.
	notification.	April 15.	
2 nd step	CMEC verifies Appendix G	The coordinator verifies the	The coordinator verifies the
	and prepares an Electronic	content of the Summary of	content of the Summary of
	Funds Transfer (EFT) for	disbursements (Appendix H1),	disbursements (Appendix H2),
	payment to the educational	approves it in the database, and	approves it in the database, and
	institution.	forwards a signed and scanned	forwards a signed and scanned
<u> </u>		copy to CMEC by email.	copy to CMEC by email.
3 rd step	No further action is	CMEC compares the	CMEC compares the information
	required.	information provided in	provided in Appendix H2 with
		Appendix H1 with that in the	that in the database, prepares an
		database, prepares an EFT for	EFT for payment to the
		payment to the educational	educational institution.
		institution.	
Remarks		If applicable, enclose a copy of	
		the Appendix F (Request for	
		reimbursement) along with the	
		receipts. The employer must	
		keep all original receipts for any	
		subsequent audit.	

It is important to forward the *Summary of disbursements*, as well as the *Confirmation of completed duties up to November 30*, within the timelines indicated above. Please note that if this is not complied with, the institution may not be assigned a language assistant the following year.

GLOSSARY

Beginning- and end-of-year travel allowances

Allowances paid to eligible language assistants toward the cost of one return trip from their permanent address to their workplace. Travel must take place at the beginning and at the end of the year.

Coordinator

Person responsible for the administration of Odyssey at the provincial/territorial level.

Email address

Language assistant's email address to allow for easy communication.

Educational institution

Establishment where the language assistant works.

Employer

The school board, division, district, authority, or educational institution for which a language assistant works.

Employer's contributions

Contributions paid by the employer to the Canada Pension Plan (CPP) or the Régime des rentes du Québec (RRQ), Employment Insurance (EI), and any other compulsory provincial/territorial plan.

Language assistant

Person hired by an educational institution to participate in Odyssey for a period of nine months, for 25 hours per week (20 hours working with students and 5 hours of preparation).

Mid-year travel allowance

Allowance paid to eligible language assistants to compensate the cost of one return trip to their home from their workplace.

Official Languages unit, CMEC Secretariat

Team responsible for the administration of Odyssey at the Council of Ministers of Education, Canada.

Pan-Canadian Training Session

A compulsory training activity, held at the end of August or early September, organized by the Council of Ministers of Education, Canada and reserved for language assistants taking part in Odyssey for the first time.

Pan-Canadian Training Session travel allowance

Allowance paid to eligible language assistants for travel expenses incurred to attend the compulsory Pan-Canadian Training Session.

Permanent address

Address of the candidate's permanent residence as indicated on the application form. This address is used to determine travel-related reimbursements.

Provincial/territorial or local training sessions

Training activities organized by each respective coordinator on behalf of their ministry or department of education for language assistants. These sessions usually take place in the host province or territory but can also take place in another province or territory at the coordinator's discretion.

Provincial/territorial or local training session travel allowance

Allowance set by the coordinators and paid to eligible language assistants to reimburse travel and accommodation expenses incurred to attend provincial/territorial or local training sessions. These expenses must not exceed the established rates of CMEC's reimbursement policy.

Salary

Salary paid to language assistants. Language assistants receive a maximum of \$25,000 for nine months at 25 hours of work per week.

Supervisor

Person who supervises a language assistant and administers Odyssey at the local level.

Temporary address

A language assistant's address in the host province or territory during the employment period.

APPENDIX A

Table of disbursements for the employer

ITEM	AMOUNT	PAYMENTS	DEDUCTIONS*	RECEIPTS
Salary	\$ 25,000 for nine months	First payment no later than one month after the language assistant takes up their duties	yes	n/a***
Interprovincial/ territorial travel allowances	Travel between province/territory of permanent residence and host province/territory (beginning- and end-of-year and mid-year travel)	 First payment within 20 working days after start of employment in September Second payment in early December Third payment in January Fourth payment 15 working days prior to end of employment 	noyesyesno	n/an/an/an/a
Travel allowance for provincial/ territorial or local training session	Determined by coordinator	As soon as possible after language assistant has submitted a request for reimbursement**	no	yes

^{*} The "Deductions" column indicates contributions made to the Canada Pension Plan (CPP) or the Régime des rentes du Québec (RRQ), Employment Insurance (EI), and any other compulsory provincial or territorial plan.

^{**} In some provinces/territories, reimbursements are paid automatically.

^{***} n/a = not applicable

APPENDIX B

Interprovincial/territorial travel allowance Information for coordinators and financial officers

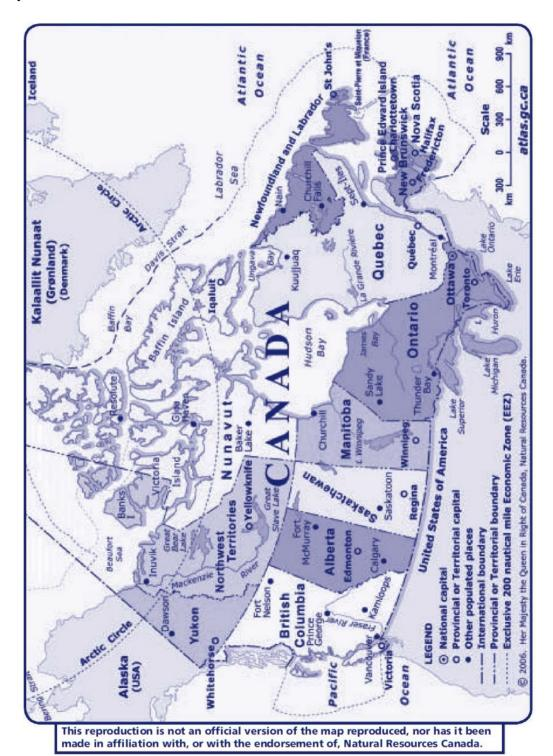
NOTE: These payments are made automatically to language assistants in September, December, January, and May. These amounts go toward **travel expenses** and have been calculated based on the average of travel costs at various times of the year.

	ВС	AB	SK	MB	ONS	ONN	QCS	QCN	NB	NS	PE	NL	YK	NT	NU
ВС	0	200	325	375	550	600	625	725	725	725	750	975	525	675	1325
АВ	200	0	200	325	450	550	575	650	625	650	650	900	575	525	1200
SK	325	200	0	200	425	475	550	600	550	575	575	825	700	650	1250
МВ	375	325	200	0	375	200	400	550	475	525	525	750	750	650	1100
ONS	550	450	425	375	0	0	200	400	325	350	375	575	950	850	750
ONN	600	550	475	200	0	0	325	425	400	425	425	650	975	950	925
QCS	625	575	550	400	200	325	0	0	200	275	325	550	1025	875	850
QCN	725	650	600	550	400	425	0	0	200	325	325	650	1150	1125	975
NB	725	625	550	475	325	400	200	200	0	200	200	475	1075	1050	925
NS	725	650	575	525	350	425	275	325	200	0	200	425	1100	1075	950
PE	750	650	575	525	375	425	325	325	200	200	0	475	1075	1100	1100
NL	975	900	825	750	575	650	550	650	475	425	475	0	1125	1125	1100
YK	525	575	700	750	950	975	1025	1150	1075	1100	1075	1125	0	675	1425
NT	675	525	650	650	850	950	875	1125	1050	1075	1100	1125	675	0	900
NU	1325	1200	1250	1100	750	925	850	875	925	950	1100	1100	1425	900	0

	Legend					
ВС	British Columbia	NB	New Brunswick			
AB	Alberta	NS	Nova Scotia			
SK	Saskatchewan	PE	Prince Edward Island			
MB	Manitoba	NL	Newfoundland and Labrador			
ONS	Ontario South	YK	Yukon			
ONN	Ontario North	NT	Northwest Territories			
QCS	Quebec South	NU	Nunavut			
QCN	Quebec North					

APPENDIX C

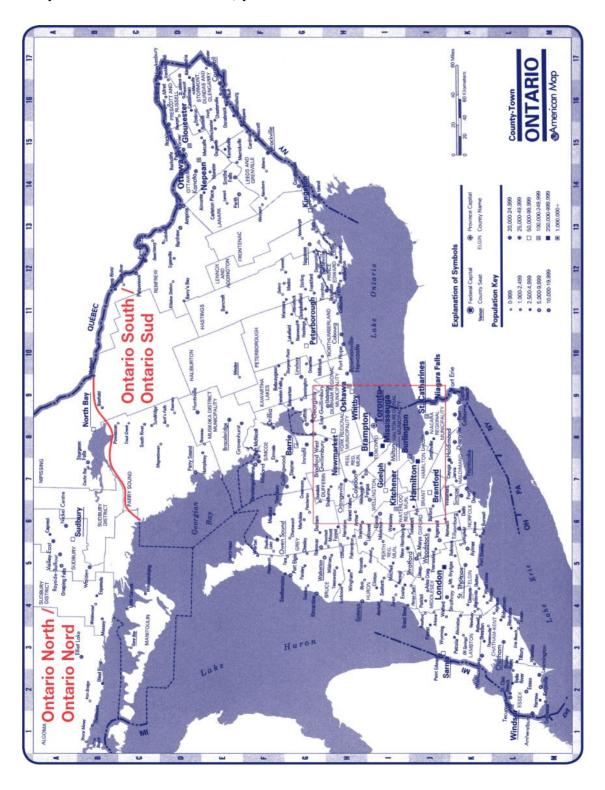
Map of Canada



23

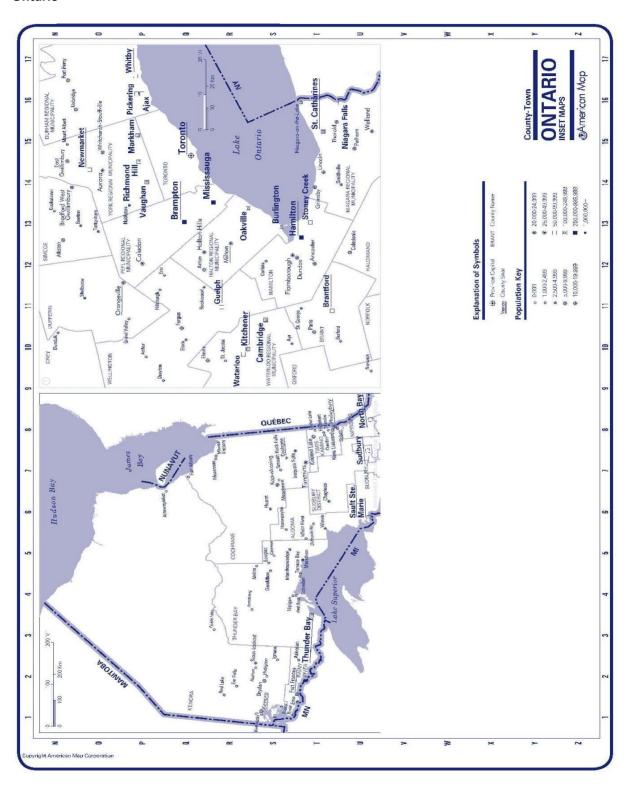
APPENDIX D

Map of Ontario - See insets, p. 25



INSETS

Ontario



INDEX

Map of Ontario

DIVISIONS

Name of (50 Divisions)		Location
Division	Population	
ALGOMA DISTRICT		T-5
BRANT COUNTY		
BRUCE COUNTY		
CHATHAM-KENT DIVISION	109,650	L-3
COCHRANE DISTRICT		R-5
DUFFERIN COUNTY	45,657	H-7
DURHAM REGIONAL MUNICIPALIT	Y 458 616	H-9
ELGIN COUNTY	79 159	K-5
ESSEX COUNTY	350,329	L-2
FRONTENAC COUNTY	136,365	F-12
GREY COUNTY	87 632	G-5
HALDIMAND COUNTY	41 028	K-7
HALDIMAND COUNTYHALIBURTON COUNTY	15 321	D-9
HALTON REGIONAL MUNICIPALITY	339.875	1-8
HAMILTON DIVISION	467 799	J-7
HASTINGS COUNTY		E-11
HURON COUNTY		1-4
KAWARTHA LAKES DIVISION	67,926	F-9
KENORA DISTRICT	63 335	0-1
LAMBTON COUNTY	128 975	K-3
LANARK COUNTY	59 845	E-13
LEEDS AND GRENVILLE COUNTIES	96 284	F-14
LENNOX AND ADDINGTON COUNTI		E-12
MANITOULIN DISTRICT	11 413	C-3
MIDDLESEX COUNTY	389 616	J-4
MUSKOKA DISTFICT MUNICIPALIT	V 50.463	E-8
NIAGARA REGIONAL MUNICIPALIT	V 403 504	J-8
NIPISSING DISTRICT		A-7
NORFOLK COUNTY		K-6
NORTHLIMBERI AND COLINTY	81 792	H-10
NORTHUMBERLAND COUNTY OTTAWA DIVISION	721 136	D-14
OXFORD COUNTY		J-6
PARRY SOUND DISTRICT		C-6
PEEL REGIONAL MUNICIPALITY	852 526	H-7
PEEL REGIONAL MUNICIPALITY PERTH REGIONAL MUNICIPALITY	72 106	1-5
PETERBOROUGH COUNTY	123 448	F-10
PRESCOTT AND RUSSELL COUNTIL	FS 74.013	D-16
PRINCE EDWARD DIVISION		H-12
RAINY RIVER DISTRICT	23,163	T-2
RENFREW COUNTY	06 224	D-11
SIMCOE COUNTY	320,885	F-7
STORMONT, DUNDAS AND	028,000	1-7
GLENGARRY COUNTIES	111 201	E-16
SUDBURY DISTRICT		B-6
SUDBURY DIVISION		B-5
THUNDER BAY DISTRICT		R-3
TIMISKAMING DISTRICT	27,013	T-7
TORONTO DIVISION	2 295 424	
WATERLOO REGIONAL MUNICIPALI		J-6
WELLINGTON COUNTY	171 205	J-6
WELLINGTON CCUNTY YORK REGIONAL MUNICIPALITY	502 445	H-8
TOTAL1	0 753 573	H-0
IVIALI	0,100,010	

CITIES AND TOWNS

Note: The first name is that of the city or town, second, that o' the division in which it is located, then the population and location on the map.

Actor Halton Regional Municipality 7 632 0-15

Acton, Halton Regional Municipality, 7,632	Q-12
Ailsa Craig, Middlesex County, 1,044	J-4
Ajax, Durham Regional Municipality, 64,430	P-16
Alexandria, Stormont, Dundas and	
Glengarry Courties, 3,531	D-17
Alfred, Prescott and Russell Counties, 1,228	D-16
Alliston, Simcoe County, 8,225	N-13
Almonte, Lanark County, 4,611	E-14
Alvinston, Lambion County, 1,037	K-4
Amherstburg, Essex County, 10,245	M-1
Ancaster, Hamilton Division, 23,403	T-12
Amprior, Renfrew County, 7,925	D-13
Arthur, Wellington County, 2,139	P-10
Atikokan, Rainy River District, 3,961	

Attawapiskat, Kenora District, 1,258		
Ayrt. Waterloo Regional Municipality, 3,151 Bancroft, Hastings County, 79,191 Barry's Bay, Renfrew County, 1,086 Dath, Lennox and Addington Counties, 1,389 Beaverton, Durham Regional Municipality, 3,009 Bell River, Essax County, 2,886 Beleville, Hastings County, 3,7083 Gelle River, Essax County, 4,531 Belleville, Hastings County, 3,7083 Gellen, Chatham-Kent Division, 4,873 Liblind River, Algoma District, 3,152 Bobicaygeon, Kawartha Lakes Division, 2,753 Bonfield, Nipfssing District, 1,765 Bowmanville-Newcastle, Durham Regional Municipality, 27,594 Brandford West Gwillimbury, Simcoe County, 20,213 Brampton, Peel Regional Municipality, 268,251 Brandford West Gwillimbury, Simcoe County, 20,213 Brantford, Brant County, 84,764 Brighton, Northumberland County, 4,584 Brickelle, Leeds and Grenville Counties, 21,752 Frissels, Huron County, 1,131 Burford, Brant County, 1,131 Burford, Brant County, 1,148 Burlington, Haiton Regional Municipality, 136,976 Jealedon, Peel Regional Municipality, 39,893 Hcaledonia, Haldimand County, 7,038 U-Cambridge, Waterioo Regional Municipality, 101,429 Scampbellford, Northumberland County, 3,647 Geannington, Durham Regional Municipality, 20,18 Gelden, Peel Regional Municipality, 20,18 Gelden, Peel Regional Municipality, 39,893 Hcaledonia, Haldimand County, 7,038 U-Cambridge, Waterioo Regional Municipality, 101,429 Scampbellford, Northumberland County, 3,647 Gerariisle, Hamilton Division, 1,886 Scasselman, Prescott and Russell Counties, 2,877 D-Cayuga, Haldimand County, 1,015 Kchapleau, Sudbury District, 3,410 Chatham, Chatham-Kent Division, 43,409 Lhesley, Bruce County, 1,904 Gereseroe, Simcoe County, 1,904 Gereseroe, Simcoe County, 1,904 Gereseroe, Simcoe County, 1,860 McOllingwood, Simcoe County, 1,850 McOllingwood, Simcoe County, 1,850 McOllingwood, Simcoe County, 1,850 McOllingwood, Simcoe County, 1,850 McRegional Municipality, 19,70 Enales, Regional Municipality, 7,497 Enundal, Regre County, 1,815 McBelleville, Redrew County, 1,815 McBelleville, Redrew County, 1,816 McBelleville, Redr	Attawapiskat, Kenora District, 1,258	Q-
Ayrt. Waterloo Regional Municipality, 3,151 Bancroft, Hastings County, 79,191 Barry's Bay, Renfrew County, 1,086 Dath, Lennox and Addington Counties, 1,389 Beaverton, Durham Regional Municipality, 3,009 Bell River, Essax County, 2,886 Beleville, Hastings County, 3,7083 Gelle River, Essax County, 4,531 Belleville, Hastings County, 3,7083 Gellen, Chatham-Kent Division, 4,873 Liblind River, Algoma District, 3,152 Bobicaygeon, Kawartha Lakes Division, 2,753 Bonfield, Nipfssing District, 1,765 Bowmanville-Newcastle, Durham Regional Municipality, 27,594 Brandford West Gwillimbury, Simcoe County, 20,213 Brampton, Peel Regional Municipality, 268,251 Brandford West Gwillimbury, Simcoe County, 20,213 Brantford, Brant County, 84,764 Brighton, Northumberland County, 4,584 Brickelle, Leeds and Grenville Counties, 21,752 Frissels, Huron County, 1,131 Burford, Brant County, 1,131 Burford, Brant County, 1,148 Burlington, Haiton Regional Municipality, 136,976 Jealedon, Peel Regional Municipality, 39,893 Hcaledonia, Haldimand County, 7,038 U-Cambridge, Waterioo Regional Municipality, 101,429 Scampbellford, Northumberland County, 3,647 Geannington, Durham Regional Municipality, 20,18 Gelden, Peel Regional Municipality, 20,18 Gelden, Peel Regional Municipality, 39,893 Hcaledonia, Haldimand County, 7,038 U-Cambridge, Waterioo Regional Municipality, 101,429 Scampbellford, Northumberland County, 3,647 Gerariisle, Hamilton Division, 1,886 Scasselman, Prescott and Russell Counties, 2,877 D-Cayuga, Haldimand County, 1,015 Kchapleau, Sudbury District, 3,410 Chatham, Chatham-Kent Division, 43,409 Lhesley, Bruce County, 1,904 Gereseroe, Simcoe County, 1,904 Gereseroe, Simcoe County, 1,904 Gereseroe, Simcoe County, 1,860 McOllingwood, Simcoe County, 1,850 McOllingwood, Simcoe County, 1,850 McOllingwood, Simcoe County, 1,850 McOllingwood, Simcoe County, 1,850 McRegional Municipality, 19,70 Enales, Regional Municipality, 7,497 Enundal, Regre County, 1,815 McBelleville, Redrew County, 1,815 McBelleville, Redrew County, 1,816 McBelleville, Redr	Aurora, York Regional Municipality, 34,857	.0-1
Banrott, Hastings County, 2,554 Barris, Simoeo County, 1,086 Barry's Bay, Renfrew County, 1,086 Beaverton, Durham Regional Municipality, 3,009 Beton, Simoeo County, 2,886 Beaverton, Durham Regional Municipality, 3,009 Beleton, Simoeo County, 2,886 Beaverton, Durham Regional Municipality, 3,009 Belle River, Essex County, 4,531 Belleville, Hastings County, 3,7083 Bellemont, Middlesex County, 1,632 Belmont, Middlesex County, 1,632 Bilind River, Algoma District, 3,152 Belbocaygeon, Kawartha Lakes Division, 2,753 Bootcaygeon, Kawartha Lakes Division, 2,753 Bootcaygeon, Kawartha Lakes Division, 2,753 Bradford West Gwillimbury, 17,65 Bowmanville-Newcastle, Durham Regional Municipality, 13,223 Bradford West Gwillimbury, Simoeo County, 20,213 Brampton, Peel Regional Municipality, 13,223 Brantord, Brant County, 84,764 Brighton, Northumberland County, 4,584 Brighton, Northumberland County, 4,584 Brighton, Northumberland County, 4,584 Brighton, Halton Regional Municipality, 136,976 Jaledon, Peel Regional Municipality, 136,976 Jaledon, Peel Regional Municipality, 136,976 Jaledon, Peel Regional Municipality, 2018 Gambridge, Waterloo Regional Municipality, 101,429 Scampbellford, Northumberland County, 3,647 Gardinal, Leeds and Grenville Counties, 1,777 Cannington, Durham Regional Municipality, 2,018 Gaprool, Sudbury District, 3,410 Acardinal, Leeds and Grenville Counties, 1,777 Carliste, Hamilton Division, 1,886 Scasselman, Prescott and Russell Counties, 2,877 D-Cayuga, Hadimand County, 1,015 Kapleau, Sudbury District, 3,410 Chatham, Chatham-Kent Division, 43,409 Chesterville, Stormont, Dundas and Glengarry Counties, 1,497 Chatham, Chatham-Kent Division, 43,409 Chesterville, Stormont, Dundas and Glengarry Counties, 1,497 Bernolla, Municipality, 1,904 Cobien, Renfrew County, 1,515 Cobalt, Timiskaming District, 1,401 UCobden, Renfrew County, 1,559 Gookstown, Simoeo County, 1,559 Gookstown, Simoeo County, 1,559 Gookstown, Simoeo County, 1,850 Gookstown, Simoeo County, 1,850 Gookstown, Simoeo County, 1,850 Gernoual, Renfrew Count	Avimer, Eigin County, 7,018	K-
Barry's Bay, Renfrew County, 1,086 Bath, Lennox and Addington Counties, 1,389 Gebeton, Simcoe County, 2,886 O-Belle River, Essex County, 4,531 Belle Ville, Hastings County, 37,083 Gelmont, Middlesex County, 1,632 Killenheim, Chatham-Kent Division, 4,873 Blind River, Algoma District, 3,152 Bobcaygeon, Kawartha Lakes Division, 2,753 Fenofiled, Nipissing District, 1,765 Bowmanville-Newcastle, Durham Regional Municipality, 27,594 Bracebridge, Muskoka District Municipality, 120,213 Brantford West Gwillimbury, Simcoe County, 20,213 Brantford West Gwillimbury, Simcoe County, 20,213 Brantford, Brant County, 84,764 Brighton, Northumberland County, 4,584 Herockville, Leeds and Grenville Counties, 21,752 Frussels, Huron County, 1,131 Burford, Brant County, 1,748 Burlington, Halton Regional Municipality, 136,976 Caledon, Peel Regional Municipality, 136,976 Jacadedonia, Haldimand County, 7,038 U-cambridge, Waterloo Regional Municipality, 101,429 Carpoel Sudbury District, 3,410 Acambridge, Waterloo Regional Municipality, 101,429 Carpoel Sudbury District, 3,410 Acardinal, Leeds and Grenville Counties, 2,877 Carleton Place, Lanark County, 8,450 E-Cannington, Durham Regional Municipality, 2,018 Gardenial, Leeds and Grenville Counties, 2,877 Carpuga, Haldimand County, 1,015 Kacardinal, Leeds and Grenville Counties, 2,877 Carleton Place, Lanark County, 8,450 E-Carliste, Hamilton Division, 1,886 Scaselman, Prescott and Russell Counties, 2,877 Casselman, Prescott and Russell Counties, 2,877 D-Cayuga, Haldimand County, 1,015 Kachatham-Kent Division, 43,409 Lhesley, Bruce County, 1,904 Chesterville, Stormont, Dundas and Glengarry Counties, 1,497 Cinton, Huron County, 3,216 Crystal Baach, Niagara Regional Municipality, 6,321 Bernick, Remirew County, 1,559 Gernolle, Renfrew County, 1,559 Gernolle, Renfrew County, 1,559 Bernolle, Renfrew County, 1,559 Bernoll	Ayr, Waterloo Regional Municipality, 3,151	-لـــا
Barry's Bay, Renfrew County, 1,086 Bath, Lennox and Addington Counties, 1,389 Gebeton, Simcoe County, 2,886 O-Belle River, Essex County, 4,531 Belle Ville, Hastings County, 37,083 Gelmont, Middlesex County, 1,632 Killenheim, Chatham-Kent Division, 4,873 Blind River, Algoma District, 3,152 Bobcaygeon, Kawartha Lakes Division, 2,753 Fenofiled, Nipissing District, 1,765 Bowmanville-Newcastle, Durham Regional Municipality, 27,594 Bracebridge, Muskoka District Municipality, 120,213 Brantford West Gwillimbury, Simcoe County, 20,213 Brantford West Gwillimbury, Simcoe County, 20,213 Brantford, Brant County, 84,764 Brighton, Northumberland County, 4,584 Herockville, Leeds and Grenville Counties, 21,752 Frussels, Huron County, 1,131 Burford, Brant County, 1,748 Burlington, Halton Regional Municipality, 136,976 Caledon, Peel Regional Municipality, 136,976 Jacadedonia, Haldimand County, 7,038 U-cambridge, Waterloo Regional Municipality, 101,429 Carpoel Sudbury District, 3,410 Acambridge, Waterloo Regional Municipality, 101,429 Carpoel Sudbury District, 3,410 Acardinal, Leeds and Grenville Counties, 2,877 Carleton Place, Lanark County, 8,450 E-Cannington, Durham Regional Municipality, 2,018 Gardenial, Leeds and Grenville Counties, 2,877 Carpuga, Haldimand County, 1,015 Kacardinal, Leeds and Grenville Counties, 2,877 Carleton Place, Lanark County, 8,450 E-Carliste, Hamilton Division, 1,886 Scaselman, Prescott and Russell Counties, 2,877 Casselman, Prescott and Russell Counties, 2,877 D-Cayuga, Haldimand County, 1,015 Kachatham-Kent Division, 43,409 Lhesley, Bruce County, 1,904 Chesterville, Stormont, Dundas and Glengarry Counties, 1,497 Cinton, Huron County, 3,216 Crystal Baach, Niagara Regional Municipality, 6,321 Bernick, Remirew County, 1,559 Gernolle, Renfrew County, 1,559 Gernolle, Renfrew County, 1,559 Bernolle, Renfrew County, 1,559 Bernoll	Bancroft, Hastings County, 2,554	E-1
Beaverton, Durham Regional Municipality, 3,009 G Belle River, Essex County, 4,531 L Belleville, Hastings County, 4,531 L Belleville, Hastings County, 1,632 K Benheim, Chatham-Kent Division, 4,873 L Blind River, Algoma District, 3,152 B Bobcaygeon, Kawartha Lakes Division, 2,753 F- Bonfield, Nipissing District, 1,765 B Bowmanville-Newcastle, Durham Regional Municipality, 1,544 H Bracebridge, Muskoka District Municipality, 13,223 E Bradford West Gwillimbury, Simcoe County, 20,213 H Brampton, Peel Regional Municipality, 268,251 J Brantford, Brant County, 84,764 J Brighton, Northumberland County, 4,584 H- Brockville, Leeds and Grenville Counties, 21,752 F- Brussels, Huron County, 1,131 Burford, Brant County, 1,131 Burford, Brant County, 1,134 Burlington, Halton Regional Municipality, 136,976 J Caledon, Peel Regional Municipality, 136,976 J Caledon, Peel Regional Municipality, 208,893 H Caledonia, Haldimand County, 7,038 U- Cambridge, Waterioo Regional Municipality, 101,429 S- Campbellford, Northumberiand County, 3,647 G- Cannington, Durham Regional Municipality, 2,018 G Capreol, Sudbury District, 3,410 S Cardinal, Leeds and Grenville Counties, 1,777 F- Carleton Place, Lanark County, 8,450 E- Carlisle, Hamilton Division, 1,886 S Casselman, Prescott and Russell Counties, 2,877 D- Cayuga, Haldimand County, 1,015 K Chapleau, Sudbury Division, 2,934 Th Chatham, Chatham-Kent Division, 43,409 L Chesterville, Stormont, Dundas and Glengarry Counties, 1,497 E- Clinton, Huron County, 3,216 D Coboturg, Northumberland County, 1,6027 H- Cochane, Cochane District, 1,401 U Cobden, Renfrew County, 1,598 G Crystal Beach, Niagara Regional Municipality, 6,321 B Deep River, Remirew County, 1,559 G Crystal Beach, Niagara Regional Municipality, 1,770 B Bellinia, Renirow County, 1,559 G Crystal Beach, Niagara Regional Municipality, 1,770 B Bellinia, Regional Municipality, 7,497 C Boundals, Grey County, 1,315 K B Bellinia, Regional Municipality, 7,497 C Bellin, Norfolk County, 4,551 S B Bellinia, Regional Municipality, 7,497 C Bellinia, Re	Barrie, Simcoe County, 79,191	G-
Beaverton, Durham Regional Municipality, 3,009 G Belle River, Essex County, 4,531 L Belleville, Hastings County, 4,531 L Belleville, Hastings County, 1,632 K Benheim, Chatham-Kent Division, 4,873 L Blind River, Algoma District, 3,152 B Bobcaygeon, Kawartha Lakes Division, 2,753 F- Bonfield, Nipissing District, 1,765 B Bowmanville-Newcastle, Durham Regional Municipality, 1,544 H Bracebridge, Muskoka District Municipality, 13,223 E Bradford West Gwillimbury, Simcoe County, 20,213 H Brampton, Peel Regional Municipality, 268,251 J Brantford, Brant County, 84,764 J Brighton, Northumberland County, 4,584 H- Brockville, Leeds and Grenville Counties, 21,752 F- Brussels, Huron County, 1,131 Burford, Brant County, 1,131 Burford, Brant County, 1,134 Burlington, Halton Regional Municipality, 136,976 J Caledon, Peel Regional Municipality, 136,976 J Caledon, Peel Regional Municipality, 208,893 H Caledonia, Haldimand County, 7,038 U- Cambridge, Waterioo Regional Municipality, 101,429 S- Campbellford, Northumberiand County, 3,647 G- Cannington, Durham Regional Municipality, 2,018 G Capreol, Sudbury District, 3,410 S Cardinal, Leeds and Grenville Counties, 1,777 F- Carleton Place, Lanark County, 8,450 E- Carlisle, Hamilton Division, 1,886 S Casselman, Prescott and Russell Counties, 2,877 D- Cayuga, Haldimand County, 1,015 K Chapleau, Sudbury Division, 2,934 Th Chatham, Chatham-Kent Division, 43,409 L Chesterville, Stormont, Dundas and Glengarry Counties, 1,497 E- Clinton, Huron County, 3,216 D Coboturg, Northumberland County, 1,6027 H- Cochane, Cochane District, 1,401 U Cobden, Renfrew County, 1,598 G Crystal Beach, Niagara Regional Municipality, 6,321 B Deep River, Remirew County, 1,559 G Crystal Beach, Niagara Regional Municipality, 1,770 B Bellinia, Renirow County, 1,559 G Crystal Beach, Niagara Regional Municipality, 1,770 B Bellinia, Regional Municipality, 7,497 C Boundals, Grey County, 1,315 K B Bellinia, Regional Municipality, 7,497 C Bellin, Norfolk County, 4,551 S B Bellinia, Regional Municipality, 7,497 C Bellinia, Re	Barry's Bay, Renfrew County, 1,086	.D-1
Beeton, Simcoe County, 2,886 O-Belle Niler, Hastings County, 4,531 Belle Ville, Hastings County, 37,083 G-Belmont, Middlesex County, 1,632 K Blenheim, Chatham-Kent Division, 4,873 Ll Billind River, Algoma District, 3,152 B Bobcaygeon, Kawartha Lakes Division, 2,753 F-Bonfield, Nipissing District, 1,765 Bowmanville-Newastle, Durham Regional Municipality, 27,594 Harapton, Peel Regional Municipality, 268,251 Brantford West Gwillimbury, Simcoe County, 20,213 Harapton, Peel Regional Municipality, 268,251 Brantford, Brant County, 84,764 Brighton, Northumberland County, 4,584 H-Brockville, Leeds and Grenville Counties, 21,752 Frussels, Huron County, 1,748 Burlington, Halton Regional Municipality, 136,976 Caledon, Peel Regional Municipality, 99,893 Hardond, Brant County, 1,748 Burlington, Halton Regional Municipality, 20,186 Caledonia, Haldimand County, 7,038 U-cambridge, Waterloo Regional Municipality, 101,429 Campbellford, Northumberland County, 3,647 Garnington, Durham Regional Municipality, 2,018 Gapreol, Sudbury District, 3,410 Capreol, Sudbury District, 3,410 Capreol, Sudbury District, 3,410 Cardinal, Leeds and Grenville Counties, 1,777 Frarleton Place, Lanark County, 8,450 E-Carlisle, Hamilton Division, 1,886 S-Casselman, Prescott and Russell Counties, 2,877 Cayruga, Haldimand County, 1,015 K Chapleau, Sudbury Division, 2,934 Lhesley, Bruce County, 1,904 Chesterville, Stormont, Dundas and Glengarry Counties, 1,497 Clinton, Huron County, 3,216 Cobatt, Timiskaming District, 1,401 Ucoben, Renfrew County, 1,020 D-Cobourg, Northumberland County, 2,054 H-Colchester, Essex County, 1,556 G Crystal Beach, Niagara Regional Municipality, 19,70 Enelliot Lake, Algoma District, 6,711 S Dunnalle, Renfrew County, 1,855 G Crystal Beach, Niagara Regional Municipality, 19,70 Enelliot, Nardinkon District, 1,716 Burland, Simcoe County, 1,850 Braffle, Renfrew County, 1,850 E-Colborne, Northumberland County, 1,207 Enlind, Regional Municipality, 7,497 Elliot Lake, Algoma District, 1,3	Bath, Lennox and Addington Counties, 1,389	.G-1
Belle River, Essex County, 4,531 Belleville, Hastings County, 1,632 Kellenheim, Chatham-Kent Division, 4,873 Blind River, Algoma District, 3,152 Blind River, Algoma District, 3,152 Blobcaygeon, Kawartha Lakes Division, 2,753 Feonfield, Nipissing District, 1,765 Bowmanville-Newcastle, Durham Regional Municipality, 27,594 Bracebridge, Muskoka District Municipality, 13,223 Brantford West Gwillimbury, Simcoe County, 20,213 Brampton, Peel Regional Municipality, 13,223 Brantford, Brant County, 84,764 Brighton, Northumberland County, 4,584 Brighton, Northumberland County, 4,584 Burlington, Halton Regional Municipality, 136,976 Jaedon, Peel Regional Municipality, 136,976 Jaedon, Peel Regional Municipality, 136,976 Jaedon, Peel Regional Municipality, 20,893 Burlord, Brant County, 1,748 Burlington, Halton Regional Municipality, 20,893 Burlord, Brant County, 1,748 Burlington, Haldimand County, 7,038 U-Cambridge, Waterloo Regional Municipality, 101,429 Scampbelltord, Northumberiand County, 3,647 Garpeol, Sudbury District, 3,410 Acardinal, Leeds and Grenville Counties, 1,777 Fcarleton Place, Lanark County, 8,450 Ecarlise, Hamilton Division, 1,886 Scasselman, Prescott and Russell Counties, 2,877 D-Carlyoa, Hadimand County, 1,015 Khapleau, Sudbury Division, 2,934 Tchatham, Chatham-Kent Division, 43,409 Lesterville, Stormont, Dundas and Glengarry Counties, 1,497 Clinton, Huron County, 1,020 Cobourg, Northumberland County, 16,027 History, Northumberland County, 16,027 Hocheley, Bruce County, 1,960 McOllingvood, Simcoe County, 15,596 GCookstown, Simcoe County, 1,5596 GCookstown, Simcoe County, 1,5596 GCookstown, Simcoe County, 1,5596 GCookstown, Simcoe County, 1,5596 GGCookstown, Simco	Beaverton, Durham Regional Municipality, 3,009	G-
Belmont, Middlesex County, 1,632 K. Blenheim, Chatham-Kent Division, 4,873 L. Blind River, Algoma District, 3,152 B. Bobcaygeon, Kawartha Lakes Division, 2,753 F- Bonfield, Nipissing District, 1,765 B. Bowmanville-Newcastle, Durham Regional Municipality, 27,594 H. Bracebridge, Muskoka District Municipality, 12,323 Bradford West Gwillimbury, Simcoe County, 20,213 .H Brampton, Peel Regional Municipality, 268,251 L. Brantford, Brant County, 84,764 Brighton, Northumberland County, 4,584 H- Brockville, Leeds and Grenville Counties, 21,752 F- Brussels, Huron County, 1,131 Burford, Brant County, 1,131 Burford, Brant County, 1,748 J. Burlington, Halton Regional Municipality, 136,976 J. Caledonia, Haldimand County, 7,038 U- Cambridge, Waterloo Regional Municipality, 101,429 S- Campbellford, Northumberland County, 3,647 G- Cannington, Durham Regional Municipality, 2,018 G. Capreol, Sudbury District, 3,410 A. Capreol, Sudbury District, 3,410 A. Capreol, Sudbury District, 3,410 A. Cardinal, Leeds and Grenville Counties, 2,877 D- Cayuga, Haldimand County, 1,015 K. Chapleau, Sudbury Division, 2,934 T. Chasham, Chatham, Chath	Beeton, Simcoe County, 2,886	.0-1
Belmont, Middlesex County, 1,632 K. Blenheim, Chatham-Kent Division, 4,873 L. Blind River, Algoma District, 3,152 B. Bobcaygeon, Kawartha Lakes Division, 2,753 F- Bonfield, Nipissing District, 1,765 B. Bowmanville-Newcastle, Durham Regional Municipality, 27,594 H. Bracebridge, Muskoka District Municipality, 13,232 Bradford West Gwillimbury, Simcoe County, 20,213 .H Brampton, Peel Regional Municipality, 268,251 L. Brantford, Brant County, 84,764 Brighton, Northumberland County, 4,584 H- Brockville, Leeds and Grenville Counties, 21,752 F- Brussels, Huron County, 1,131 Burford, Brant County, 1,131 Burford, Brant County, 1,748 J. Burlington, Halton Regional Municipality, 136,976 J. Caledonia, Haldimand County, 7,038 U- Cambridge, Waterloo Regional Municipality, 101,429 S- Campbellford, Northumberland County, 3,647 G- Cannington, Durham Regional Municipality, 2,018 G. Capreol, Sudbury District, 3,410 A. Capreol, Sudbury District, 3,410 A. Cardinal, Leeds and Grenville Counties, 2,877 D- Cayuga, Haldimand County, 1,015 K. Chapleau, Sudbury Division, 2,934 T. Chatham, Chatham-Kant Division, 4,3409 L. Chesley, Bruce County, 1,904 G. Chesterville, Stormont, Dundas and Glengarry Counties, 1,497 E- Clinton, Huron County, 3,216 D. Cobalt, Timiskaming District, 1,401 U. Cobden, Bertrew County, 1,020 D. Cobden, Rentrew County, 1,020 D. Coblense, Rentrew County, 1,020 D. Cobden, Rentrew County, 1,020 D. Coblense, Rentrew County, 1,020 D. Coble	Belle River, Essex County, 4,531	
Blenheim, Chatham-Kent Division, 4,873 Blind River, Algoma District, 3,152 Blobcaygeon, Kawartha Lakes Division, 2,753 Feonfield, Nipissing District, 1,765 Bowmanville-Newcastle, Durham Regional Municipality, 27,594 Bracebridge, Muskoka District Municipality, 13,223 Bradford West Gwillimbury, Simcoe County, 20,213 Bradford West Gwillimbury, Simcoe County, 20,213 Brampton, Peel Regional Municipality, 268,251 Brantford, Brant County, 84,764 Brighton, Northumberland County, 4,584 Brighton, Northumberland County, 4,584 Brighton, Northumberland County, 4,584 Brighton, Northumberland County, 1,713 Burford, Brant County, 1,131 Burford, Brant County, 1,131 Burford, Brant County, 1,131 Burford, Brant County, 1,7038 Caledon, Peel Regional Municipality, 39,893 HCaledon, Peel Regional Municipality, 39,893 HCaledon, Peel Regional Municipality, 39,893 HCaledon, Peel Regional Municipality, 2018 Gambridge, Waterloo Regional Municipality, 101,429 S-Campbellford, Northumberiand County, 3,647 Garnington, Durham Regional Municipality, 2018 Gapreol, Sudbury District, 3,410 Acardinal, Leeds and Grenville Counties, 1,777 F-Carlisle, Hamilton Division, 1,886 S-Casselman, Prescott and Russell Counties, 2,877 D-Cayuga, Hadimand County, 1,015 Kchapleau, Sudbury Division, 2,934 TChatham, Chatham-Kent Division, 43,409 LChesley, Bruce County, 1,904 Chesterville, Stormont, Dundas and Glengarry Counties, 1,497 Clinton, Huron County, 3,216 Cobalt, Timiskaming District, 1,401 UCobden, Renfrew County, 1,020 D-Cobourg, Northumberland County, 16,027 H-Cochrane, Cochrane District, 4,443 Scollborne, Northumberland County, 1,6027 H-Cochrane, Cochrane District, 1,401 UCobden, Renfrew County, 1,5596 GCokstown, Simcoe County, 1,5596 G-Cokstown, Simcoe County, 1,5596 G-Companille, Renfrew County, 1,5596 G-Companille, Renfrew County, 1,5596 G-Companille, Renfrew County, 1,5596 G-Cokstown, Simcoe County, 1,5596 G-Cokstown, Sim	Belleville, Hastings County, 37,083	.G-1
Blind River, Algoma District, 3,152 Bobcaygeon, Kawartha Lakes Division, 2,753 Bonfield, Nipissing District, 1,765 Bowmanville-Newcastle, Durham Regional Municipality, 13,223 Bradford West Gwillimbury, Simcoe County, 20,213 Brampton, Peel Regional Municipality, 268,251 Brantford, Brant County, 84,764 Brighton, Northumberland County, 4,584 Brockville, Leeds and Grenville Counties, 21,752 Frussels, Huron County, 1,131 Burford, Brant County, 1,131 Burford, Brant County, 1,748 Burlington, Halton Regional Municipality, 136,976 Jacaledon, Peel Regional Municipality, 136,976 Jacaledon, Halton Regional Municipality, 2018 Grappol, Waterloo Regional Municipality, 101,429 Scampbellford, Northumberiand County, 3,647 Garnial, Leeds and Grenville Counties, 1,777 Farleton Place, Lanark County, 8,450 Ecarlisle, Hamilton Division, 1,886 Scasselman, Prescott and Russell Counties, 2,877 Cayuga, Haldimand County, 1,015 Katham, Chatham-Kent Division, 43,409 Lesley, Bruce County, 1,904 Gelesserville, Stormont, Dundas and Glengarry Counties, 1,497 Clinton, Huron County, 3,216 Cobalt, Timiskaming District, 1,401 Cobden, Renfrew County, 1,960 Mocollingwood, Simcoe County, 1,5986 Grystal Beach, Niagara Regional Municipality, 6,321 Deep Niver, Renfrew County, 1,559 Grystal Beach, Niagara Regional Municipality, 1,776 Dennville, Haldimand County, 1,050 Bersonto, Hastings County, 1,855 Grystal Beach, Niagara Regional Municipality, 1,770 Beast Gwillimbury, York Regional Municipality, 1,770 Reast Gwillimbury, York Regional Municipality, 1,770 Bellinia, Kenora District, 1,770 Bellinia, Renfrew County, 1,315 Katham, Grey County, 1,315 Katham, Grey County, 1,315 Bers Falls, Kenora District, 1,770 Bellinia, Renfrew County, 1,589 Bellinia, Renfrew County, 1,580 Bellinia, Renfrew County, 1,580 Bellinia, Renfrew County, 1,580 Bellinia, Renfrew County, 1,580		
Bobcaygeon, Kawartha Lakes Division, 2,753 — Bonfield, Nipissing District, 1,765 — B Bowmanville-Newcastle, Durham Regional Municipality, 27,594 — Hampton, Peel Regional Municipality, 27,594 — Hampton, Peel Regional Municipality, 268,251 — Hampton, Peel Regional Municipality, 268,251 — Hampton, Peel Regional Municipality, 268,251 — Hampton, Northumberland County, 4,584 — Harokville, Leeds and Grenville Counties, 21,752 — Frussels, Huron County, 1,131 — Burlington, Halton Regional Municipality, 136,976 — Jacledonia, Haldimand County, 7,038 — U-Cambridge, Waterloo Regional Municipality, 136,976 — Jacledonia, Haldimand County, 7,038 — U-Cambridge, Waterloo Regional Municipality, 20,118 — Garnington, Durham Regional Municipality, 2,018 — Garnington, Durham Regional Municipality, 2,018 — Garnington, Durham Regional Municipality, 2,018 — Gardinal, Leeds and Grenville Counties, 1,777 — Frarleton Place, Lanark County, 8,450 — E-Carlisle, Hamilton Division, 1,866 — Scasselman, Prescott and Russell Counties, 2,877 — Cayuga, Haldimand County, 1,015 — Kachalme, Kantham-Kent Division, 4,3409 — Lesley, Bruce County, 1,904 — Gotheth, Timiskaming District, 1,401 — U-Cobden, Bertrew County, 1,020 — D-Cobourg, Northumberland County, 16,027 — H-Colchester, Essex County, 1,960 — MCOllingwood, Simcoe County, 1,5586 — GCookstom, Simcoe County, 1,5596 — GCookstom, Mellington County, 4,479 — — Felliot Lake, Algoma District, 6,711 — SDundalk, Grey Counties, 1,770 — HERSTON, Wellington County, 1,851 — Felliot Lake, Algoma District, 1,170 — REast Gwillinbury, York Regional Municipality, 19,770 — HERSTON, 1,851 — Felliot Lake,	Blenneim, Chatham-Kent Division, 4,873	L5
Bonfield, Nipissing District, 1,765 Bowmanville-Newcastle, Durham Regional Municipality, 27,594 Bracebridge, Muskoka District Municipality, 13,223. E Bradford West Gwillimbury, Simcoe County, 13,223. E Brantford West Gwillimbury, Simcoe County, 20,213. H Brampton, Peel Regional Municipality, 268,251. H Brantford, Brant County, 84,764 Brighton, Northumberland County, 4,584 Brighton, Northumberland County, 4,584 Brighton, Northumberland County, 4,584 Brighton, Northumberland County, 1,748 Burlord, Brant County, 1,131 Burlord, Brant County, 1,131 Burlord, Brant County, 1,131 Burlord, Brant County, 1,131 Burlord, Halton Regional Municipality, 136,976 Laledon, Peel Regional Municipality, 39,893 HCaledonia, Haldimand County, 7,038 U-Cambridge, Waterloo Regional Municipality, 101,429 S-Campbellford, Northumberiand County, 3,647 Garnington, Durham Regional Municipality, 2018 Garpeol, Sudbury District, 3,410 Acardinal, Leeds and Grenville Counties, 1,777 F-Carlisle, Hamilton Division, 1,886 S-Casselman, Prescott and Russell Counties, 2,877 D-Caryuga, Haldimand County, 1,015 K Chapleau, Sudbury Division, 2,934 T Chatham, Chatham-Kent Division, 43,409 L Chesley, Bruce County, 1,904 Ghesterville, Stormont, Dundas and Glengarry Counties, 1,497 Clinton, Huron County, 3,216 L Coblant, Timiskaming District, 1,401 U Cobden, Rentrew County, 1,020 D-Cobourg, Northumberland County, 16,027 H-Collingwood, Simcoe County, 15,596 G Cookstown, Simcoe County, 15,596 G Cookstown, Simcoe County, 1,5596 G Cookstown, Simcoe County, 1,855 G Corystal Beach, Niagara Regional Municipality, 6,321 K Deep River, Rentrew County, 1,285 G Drayton, Wellington County, 1,815 G Drayton, Wellington County, 1,815 G Bersonto, Hastings County, 1,816 Drayton, Wellington County, 1,855 G Bersonto, Hastings County, 1,816 Drayton, Wellington County, 1,855 G Bersonto, Hastings County, 1,816 Drayton, Wellington County, 1,855 G Bersonto, Hastings County, 1,816 Drayton, Wellington County, 1,855 G Bersonto, Hastings County, 1,816 D-F Bliot Lake, Algoma District, 1,770	Billing River, Algoria District, 3,152	B-1
Bowmarville-Newcastle, Durham Regional Municipality, 27,594 Bracebridge, Muskoka District Municipality, 13,223 E Bradford West Gwillimbury, Simcoe County, 20,213H Brampton, Peal Regional Municipality, 268,251 Brantford, Brant County, 84,764 Brighton, Northumberland County, 4,584 Brighton, Northumberland County, 4,584 Brockville, Leeds and Grenville Counties, 21,752F- Brussels, Huron County, 1,131 Burford, Brant County, 1,748 Burlington, Halton Regional Municipality, 136,976J Caledon, Peal Regional Municipality, 136,976J Caledon, Peal Regional Municipality, 39,893H Caledonia, Haldimand County, 7,038U- Cambridge, Waterloo Regional Municipality, 101,429S- Campbellford, Northumberland County, 3,647G- Cannington, Durham Regional Municipality, 2,018G Capreol, Sudbury District, 3,410A Cardinal, Leeds and Grenville Counties, 1,777F- Carleton Place, Lanark County, 8,450E- Carlisle, Hamilton Division, 1,886S- Casselman, Prescott and Russell Counties, 2,877D- Cayuga, Haldimand County, 1,015K Chapleau, Sudbury Division, 2,934T Chatham, Chatham-Kent Division, 43,409L Chesterville, Stormont, Dundas and Glengarry Counties, 1,497 Clinton, Huron County, 3,216J Cobalt, Timiskaming District, 1,401U Cobden, Renfrew County, 1,020D Cobourg, Northumberland County, 16,027H- Cochrane, Cochrane District, 4,443S Collborne, Northumberland County, 1,598G Crystal Beach, Niagara Regional Municipality, 6,321B Deep River, Simcoe County, 1,598G Crystal Beach, Niagara Regional Municipality, 1,776M Drundas, Hamilton Division, 2,3125F Dennville, Haldimand County, 1,247M Drundas, Kenora District, 6,711S Dundalk, Grey County, 1,315K Ber Falls, Kenora District, 1,170R Belliot Lake, Algoma District, 1,170R Belliot, Renfrew County, 1,355K Ber Falls, Kenora District, 1,170R Belliot, Renfrew County, 1,850F Belliot Lake, Algoma District, 1,158F Belliot Lake, Algoma District, 1,158F Belliot Lake, Rigoma Dis		
Regional Municipality, 27,594 Harampton, Peel Regional Municipality, 13,223 Ebradford West Gwillimbury, Simcoe County, 20,213 Harampton, Peel Regional Municipality, 268,251 Brampton, Peel Regional Municipality, 268,251 Brampton, Northumberland County, 4,584 Harokville, Leeds and Grenville Counties, 21,752 Franciscus, 13,131 Harokville, Leeds and Grenville Counties, 21,752 Franciscus, 14,142 Harokville, Leeds and Grenville Counties, 28,75 Caledonia, Haldimand County, 7,038 Ucambridge, Waterloo Regional Municipality, 101,429 Scampbelliord, Northumberland County, 3,647 Gramptelliord, Northumberland County, 3,647 Gramptelliord, Northumberland Counties, 2,877 Grarisel, Hamilton Division, 1,868 Scasselman, Prescott and Russell Counties, 2,877 Cayinga, Haldimand County, 1,015 K. Chapleau, Sudbury Division, 2,934 T. Chatham, Chomy, 1,020 D. Cobben, Berriew County, 1,020 D. Cobbe	Downsonville-Meurocetle, Durham	
Brampton, Pear Regional Municipality, 268,251 Brighton, Northumberland County, 4,584 Brighton, Northumberland County, 4,584 Brockville, Leeds and Grenville Counties, 21,752 Brighton, Northumberland County, 4,584 Brussels, Huron County, 1,131 Burford, Brant County, 1,748 Burlington, Halton Regional Municipality, 136,976 Jacaledonia, Haldimand County, 7,038 U-Cambridge, Waterloo Regional Municipality, 101,429 S-Campidellord, Northumberland County, 3,647 Gapreol, Sudbury District, 3,410 Capreol, Sudbury District, 3,410 Cardinal, Leeds and Grenville Counties, 1,777 Carleton Place, Lanark County, 8,450 E-Carlisle, Hamilton Division, 1,886 S-Casselman, Prescott and Russell Counties, 2,877 Cayuga, Haldimand County, 1,015 Kappleau, Sudbury Division, 2,934 Thatham, Chatham-Rent Division, 43,409 Lehsley, Bruce County, 1,904 Genselvy, Bruce County, 1,904 Genselvy, Bruce County, 1,904 Gobelt, Timiskaming District, 1,401 Coblat, Timiskaming District, 1,401 Cobden, Renfrew County, 1,020 D-Cobourg, Northumberland County, 16,027 H-Colchrane, Cochrane District, 1,401 Collingwood, Simcee County, 1,5586 Grystal Beach, Niagara Regional Municipality, 6,321 Deep River, Simcee County, 1,866 N-Cornwall, Stormont, Dundas and Glengarry Counties, 47,403 Ceremore, Simcee County, 1,856 Grystal Beach, Niagara Regional Municipality, 6,321 Deep River, Renfrew County, 1,255 Grystal Beach, Niagara Regional Municipality, 6,321 Deep River, Renfrew County, 1,255 Grystal Beach, Niagara Regional Municipality, 6,321 Deep River, Renfrew County, 1,255 Grystal Beach, Niagara Regional Municipality, 6,321 Deep River, Renfrew County, 1,255 Grystal Beach, Niagara Regional Municipality, 6,321 Deep River, Renfrew County, 1,315 Kappen Regional Municipality, 7,477 Bundas, Hamilton Division, 23,125 T-Dunnville, Haldimand County, 1,2471 Kappen Regional Municipality, 1,315 Kappen Regional Municipality, 7,477 Limiale, Simcoe County, 1,315 Limiale, Simcoe County, 1,360 Feliot Lake, Algoma District, 1,170 Beast Gwillington County, 1,860 Feliora, Wellington County, 1,	Pagianal Municipality 27 504	M.
Brampton, Pear Regional Municipality, 268,251 Brighton, Northumberland County, 4,584 Brighton, Northumberland County, 4,584 Brockville, Leeds and Grenville Counties, 21,752 Brighton, Northumberland County, 4,584 Brussels, Huron County, 1,131 Burford, Brant County, 1,748 Burlington, Halton Regional Municipality, 136,976 Jacaledonia, Haldimand County, 7,038 U-Cambridge, Waterloo Regional Municipality, 101,429 S-Campidellord, Northumberland County, 3,647 Gapreol, Sudbury District, 3,410 Capreol, Sudbury District, 3,410 Cardinal, Leeds and Grenville Counties, 1,777 Carleton Place, Lanark County, 8,450 E-Carlisle, Hamilton Division, 1,886 S-Casselman, Prescott and Russell Counties, 2,877 Cayuga, Haldimand County, 1,015 Kappleau, Sudbury Division, 2,934 Thatham, Chatham-Rent Division, 43,409 Lehsley, Bruce County, 1,904 Genselvy, Bruce County, 1,904 Genselvy, Bruce County, 1,904 Gobelt, Timiskaming District, 1,401 Coblat, Timiskaming District, 1,401 Cobden, Renfrew County, 1,020 D-Cobourg, Northumberland County, 16,027 H-Colchrane, Cochrane District, 1,401 Collingwood, Simcee County, 1,5586 Grystal Beach, Niagara Regional Municipality, 6,321 Deep River, Simcee County, 1,866 N-Cornwall, Stormont, Dundas and Glengarry Counties, 47,403 Ceremore, Simcee County, 1,856 Grystal Beach, Niagara Regional Municipality, 6,321 Deep River, Renfrew County, 1,255 Grystal Beach, Niagara Regional Municipality, 6,321 Deep River, Renfrew County, 1,255 Grystal Beach, Niagara Regional Municipality, 6,321 Deep River, Renfrew County, 1,255 Grystal Beach, Niagara Regional Municipality, 6,321 Deep River, Renfrew County, 1,255 Grystal Beach, Niagara Regional Municipality, 6,321 Deep River, Renfrew County, 1,315 Kappen Regional Municipality, 7,477 Bundas, Hamilton Division, 23,125 T-Dunnville, Haldimand County, 1,2471 Kappen Regional Municipality, 1,315 Kappen Regional Municipality, 7,477 Limiale, Simcoe County, 1,315 Limiale, Simcoe County, 1,360 Feliot Lake, Algoma District, 1,170 Beast Gwillington County, 1,860 Feliora, Wellington County, 1,	Przeshridas - Muskaka District Municipality 12 222	
Brampton, Pear Regional Municipality, 268,251 Brighton, Northumberland County, 4,584 Brighton, Northumberland County, 4,584 Brockville, Leeds and Grenville Counties, 21,752 Brighton, Northumberland County, 4,584 Brussels, Huron County, 1,131 Burford, Brant County, 1,748 Burlington, Halton Regional Municipality, 136,976 Jacaledonia, Haldimand County, 7,038 U-Cambridge, Waterloo Regional Municipality, 101,429 S-Campidellord, Northumberland County, 3,647 Gapreol, Sudbury District, 3,410 Capreol, Sudbury District, 3,410 Cardinal, Leeds and Grenville Counties, 1,777 Carleton Place, Lanark County, 8,450 E-Carlisle, Hamilton Division, 1,886 S-Casselman, Prescott and Russell Counties, 2,877 Cayuga, Haldimand County, 1,015 Kappleau, Sudbury Division, 2,934 Thatham, Chatham-Rent Division, 43,409 Lehsley, Bruce County, 1,904 Genselvy, Bruce County, 1,904 Genselvy, Bruce County, 1,904 Gobelt, Timiskaming District, 1,401 Coblat, Timiskaming District, 1,401 Cobden, Renfrew County, 1,020 D-Cobourg, Northumberland County, 16,027 H-Colchrane, Cochrane District, 1,401 Collingwood, Simcee County, 1,5586 Grystal Beach, Niagara Regional Municipality, 6,321 Deep River, Simcee County, 1,866 N-Cornwall, Stormont, Dundas and Glengarry Counties, 47,403 Ceremore, Simcee County, 1,856 Grystal Beach, Niagara Regional Municipality, 6,321 Deep River, Renfrew County, 1,255 Grystal Beach, Niagara Regional Municipality, 6,321 Deep River, Renfrew County, 1,255 Grystal Beach, Niagara Regional Municipality, 6,321 Deep River, Renfrew County, 1,255 Grystal Beach, Niagara Regional Municipality, 6,321 Deep River, Renfrew County, 1,255 Grystal Beach, Niagara Regional Municipality, 6,321 Deep River, Renfrew County, 1,315 Kappen Regional Municipality, 7,477 Bundas, Hamilton Division, 23,125 T-Dunnville, Haldimand County, 1,2471 Kappen Regional Municipality, 1,315 Kappen Regional Municipality, 7,477 Limiale, Simcoe County, 1,315 Limiale, Simcoe County, 1,360 Feliot Lake, Algoma District, 1,170 Beast Gwillington County, 1,860 Feliora, Wellington County, 1,	Bradford West Guillimbury, Cimena County 90 913	H.
Brantford, Brant County, 84,764 Brighton, Northumberland County, 4,584 Brighton, Northumberland County, 4,584 Brighton, Northumberland County, 4,584 Burlord, Brant County, 1,131 Burlington, Halton Regional Municipality, 136,976 Jurington, Halton Regional Municipality, 136,976 Jurington, Halton Regional Municipality, 136,976 Jurington, Peel Regional Municipality, 136,976 Jurington, Burbarn Regional Municipality, 2018 Galedonia, Haldimand County, 7,038 U-Cambridge, Waterloo Regional Municipality, 101,429 S-Campbelliford, Northumberland County, 3,647 Garnington, Durham Regional Municipality, 2018 Garpreol, Sudbury District, 3,410 Acardinal, Leeds and Grenville Counties, 1,777 F-Carlisle, Hamilton Division, 1,886 S-Casselman, Prescott and Russell Counties, 2,877 D-Casselman, Prescott and Russell Counties, 2,877 D-Casselman, Prescott and Russell Counties, 2,877 Chapleau, Sudbury Division, 2,934 Thalmand County, 1,015 Kandamand County, 1,015 Kandamand County, 1,016 Chesterville, Stormont, Dundas and Glengarry Counties, 1,497 Clinton, Huron County, 3,216 Cobalt, Timiskaming District, 1,401 Ucobden, Renfrew County, 1,020 D-Cobourg, Northumberland County, 16,027 H-Collingwood, Simcoe County, 15,596 GCOkstown, Simcoe County, 1,5596 GCOkstown, Simcoe County, 1,5596 GCOokstown, Simcoe County, 1,5596 GCOokstown, Simcoe County, 1,860 N-Cormwall, Stormont, Dundas and Glengarry Counties, 47,403 E-Creemore, Simcoe County, 1,855 Beseronto, Hastings County, 1,865 Deseronto, Hastings County, 1,811 G-Deplin, Norfolk County, 4,155 Kepseronto, Hastings County, 1,811 Deep River, Renfrew County, 1,285 Beseronto, Hastings County, 1,811 G-Dundalk, Grey County, 1,315 Kepseronto, Hastings County, 1,811 Beser Gwillimbury, York Regional Municipality, 1,315 Kepseronto, Hastings County, 1,860 Feliot Lake, Algoma District, 1,170 Rast Gwillimbury, York Regional Municipality, 1,315 Kepseronto, Hastings County, 1,860 Feliot Lake, Algoma District, 1,358 Felimia, Waterlon Regional Municipality, 7,497 Lear Falls, Kenora District, 1,358 Felimia, Water	Brameton Pool Pagings! Municipality 269 251	
Brussels, Huron County, 1,748 Burlington, Halton Regional Municipality, 136,976 Jaroton, Peel Regional Municipality, 136,976 Jaroton, Peel Regional Municipality, 136,976 Jaroton, Peel Regional Municipality, 136,976 Jaroton, Municipality, 101,429 Cambridge, Waterloo Regional Municipality, 101,429 Campbellford, Northumberland County, 3,647 Garnington, Durham Regional Municipality, 2,018 Gapreol, Sudbury District, 3,410 Acardinal, Leeds and Grenville Counties, 1,777 Farleton Place, Lanark County, 8,450 E-Carlisle, Hamilton Division, 1,886 S-Casselman, Prescott and Russell Counties, 2,877 Cayuga, Haldimand County, 1,015 K Chapleau, Sudbury Division, 2,934 Tochatham, Chatham-Kent Division, 43,409 Lhesley, Bruce County, 1,904 Gellengarry Counties, 1,497 Clinton, Huron County, 3,216 Cobatt, Timiskaming District, 1,401 Ucobden, Renfrew County, 1,020 Cobourg, Northumberland County, 2,054 H-Colbrane, Cochrane District, 4,443 Scolborne, Northumberland County, 2,054 H-Colchester, Essex County, 1,960 MCOllingwood, Simcoe County, 1,5596 G Cookstown, Simcoe County, 1,5596 G Cookstown, Simcoe County, 1,860 N-Cormvall, Stormont, Dundas and Glengarry Counties, 47,403 E-creemore, Simcoe County, 1,866 N-Cormvall, Stormont, Dundas and Glengarry Counties, 47,403 E-creemore, Simcoe County, 1,865 Crystal Beach, Wagara Regional Municipality, 6,321 K Deep River, Renfrew County, 1,865 Crystal Beach, Niagara Regional Municipality, 6,321 Replanal Municipality, 6,321 Beep River, Renfrew County, 1,865 Crystal Beach, Niagara Regional Municipality, 1,315 K Beseronto, Hastings County, 1,811 G-Drayton, Wellington County, 1,427 Handlington County, 1,315 K Beseronto, Hastings	Brantford Brant County 84 764	
Brussels, Huron County, 1,748 Burlington, Halton Regional Municipality, 136,976 Jaledonia, Haldimand County, 7,038 U-Caledoni, Haldimand County, 7,038 U-Cambridge, Waterloo Regional Municipality, 101,429 Campbellford, Morthumberland County, 3,647 Garnington, Durham Regional Municipality, 2,018 Gapreol, Sudbury District, 3,410 ACardinal, Leeds and Grenville Counties, 1,777 Forleton Place, Lanark County, 8,450 E-Carlisle, Hamilton Division, 1,886 S-Casselman, Prescott and Russell Counties, 2,877 Cayuga, Haldimand County, 1,015 K Chapleau, Sudbury Division, 2,934 The Chatham, Chatham-Kent Division, 43,409 Chesterville, Stormont, Dundas and Glengarry Counties, 1,497 Clinton, Huron County, 3,216 Cobatt, Timiskaming District, 1,401 Cobden, Renfrew County, 1,020 Cobourg, Northumberland County, 2,054 H-Colchester, Essex County, 1,960 M Collingwood, Simcoe County, 1,558 G Cookstown, Simcoe County, 1,5586 G Cookstown, Simcoe County, 1,860 Cornwall, Stormont, Dundas and Glengarry Counties, 47,403 E-Creemore, Simcoe County, 1,5586 G Cookstown, Simcoe County, 1,5586 G Cookstown, Simcoe County, 1,860 Deep River, Renfrew County, 1,285 Grystal Beach, Niagara Regional Municipality, 6,321 K Deseronto, Hastings County, 1,861 Derayton, Wellington County, 1,879 Chellin, Norfolk County, 1,181 G-Drayton, Wellington County, 1,181 G-Drayton, Wellington County, 1,181 Best Gwillimbury, York Regional Municipality, 19,770 Bast Gwillimbury, York Regional Municipality, 1,315 K Ber Falls, Kenora District, 1,170 Rast Gwillimbury, York Regional Municipality, 1,315 K Ber Falls, Kenora District, 1,170 Rast Gwillimbury, York Regional Municipality, 1,315 K Ber Falls, Kenora District, 1,170 Rast Gwillington County, 1,860 Felliot Lake, Algoma District, 1,358 Elmvale, Simcoe County, 1,860 Fellior Lake, Algoma District, 1,358 Elmvale, Simcoe County, 1,860 Fellior Lake, Algoma District, 1,358 Elmvale, Simcoe County, 1,860 Fellior Lake, Algoma District, 1,358 Elmvale, Simcoe County, 1,860 Fellior La	Brighton Northumberland County 4 584	H-1
Brussels, Huron County, 1,748 Burlington, Halton Regional Municipality, 136,976 Jaroton, Peel Regional Municipality, 136,976 Jaroton, Peel Regional Municipality, 136,976 Jaroton, Peel Regional Municipality, 136,976 Jaroton, Municipality, 101,429 Cambridge, Waterloo Regional Municipality, 101,429 Campbellford, Northumberland County, 3,647 Garnington, Durham Regional Municipality, 2,018 Gapreol, Sudbury District, 3,410 Acardinal, Leeds and Grenville Counties, 1,777 Farleton Place, Lanark County, 8,450 E-Carlisle, Hamilton Division, 1,886 S-Casselman, Prescott and Russell Counties, 2,877 Cayuga, Haldimand County, 1,015 K Chapleau, Sudbury Division, 2,934 Tochatham, Chatham-Kent Division, 43,409 Lhesley, Bruce County, 1,904 Gellengarry Counties, 1,497 Clinton, Huron County, 3,216 Cobatt, Timiskaming District, 1,401 Ucobden, Renfrew County, 1,020 Cobourg, Northumberland County, 2,054 H-Colbrane, Cochrane District, 4,443 Scolborne, Northumberland County, 2,054 H-Colchester, Essex County, 1,960 MCOllingwood, Simcoe County, 1,5596 G Cookstown, Simcoe County, 1,5596 G Cookstown, Simcoe County, 1,860 N-Cormvall, Stormont, Dundas and Glengarry Counties, 47,403 E-creemore, Simcoe County, 1,866 N-Cormvall, Stormont, Dundas and Glengarry Counties, 47,403 E-creemore, Simcoe County, 1,865 Crystal Beach, Wagara Regional Municipality, 6,321 K Deep River, Renfrew County, 1,865 Crystal Beach, Niagara Regional Municipality, 6,321 Replanal Municipality, 6,321 Beep River, Renfrew County, 1,865 Crystal Beach, Niagara Regional Municipality, 1,315 K Beseronto, Hastings County, 1,811 G-Drayton, Wellington County, 1,427 Handlington County, 1,315 K Beseronto, Hastings	Rrockville Leads and Granvilla Counties 21 752	F-1
Burlington, Halton Regional Municipality, 19,893	Brussels, Huran County 1 131	I-
Burlington, Halton Regional Municipality, 19,893	Burford, Brant County, 1,748	
Caledoni, Peel Regional Municipality, 39,893 HC Caledonia, Haldimand County, 7,038 U- Cambridge, Waterloo Regional Municipality, 101,429 S- Campbellitord, Northumberiand County, 3,647 G- Cannington, Durham Regional Municipality, 2,018 G Capreol, Sudbury District, 3,410 A Cardinal, Leeds and Grenville Counties, 1,777 F- Carleton Place, Lanark County, 8,450 E- Carlisle, Hamilton Division, 1,886 S- Casselman, Prescott and Russell Counties, 2,877 D- Carlisle, Hamilton Division, 1,886 S- Casselman, Prescott and Russell Counties, 2,877 D- Cayuga, Haldimand County, 1,015 K Chapleau, Sudbury Division, 2,934 T Chatham-Kent Division, 43,409 L Chesley, Bruce County, 1,904 G Chesterville, Stormont, Dundas and Glengarry Counties, 1,497 E- Clinton, Huron County, 3,216 J Cobalt, Timiskaming District, 1,401 U Cobden, Renfrew County, 1,020 D- Cobourg, Northumberland County, 16,027 H- Cochrane, Cochrane District, 4,443 S Colborne, Northumberland County, 2,054 H- Colchester, Essex County, 1,960 M Collingwood, Simcoe County, 15,596 G Cookstown, Simcoe County, 1,466 N- Cormwall, Stormont, Dundas and Glengarry Counties, 47,403 E- Cremore, Simcoe County, 1,285 G Cromwall, Stormont, Dundas and Glengarry Counties, 47,403 E- Cremore, Simcoe County, 1,285 G Cromwall, Stormont, Dundas and Glengarry Counties, 47,403 E- Cremore, Simcoe County, 1,5596 G Cookstown, Simcoe County, 1,5596 G Coekstown, Simcoe County, 1,860 N- Cremore, Nacham-Kent Division, 2,589 K Deseronto, Hastings County, 1,811 G- Drayton, Wellington County, 1,427 H Dundas, Hamilton Division, 2,589 K Dryden, Kenora District, 6,711 S Dundalk, Grey County, 1,315 K Ear Falls, Kenora District, 1,170 R East Gwillimbury, York Regional Municipality, 19,770 H Eganville, Renfrew County, 1,860 F Elliot Lake, Algoma District, 1,358 B Elmira, Waterion Regional Municipality, 7,497 L Elmvalle, Simcoe County, 1,860 F Elmira, Waterion Regional Municipality, 1,451 G Elmira, Waterion Regional Municipality, 7,497 L Elmvalle, Simcoe County, 1,860 F Elmira, Waterion Regional Municipality, 7,497 L	Burlington Halton Regional Municipality 136 976	-1-
Cambringe, Waterioo Regional Municipality, 101,429 S-Campbellford, Northumberland County, 3,647 Gannington, Durham Regional Municipality, 2,018 Gapreol, Sudbury District, 3,410 A Cardinal, Leeds and Grenville Counties, 1,777 F-Carleton Place, Lanark County, 8,450 E-Casselman, Prescott and Russell Counties, 2,877 Gayuga, Haklimand County, 1,015 K Casselman, Prescott and Russell Counties, 2,877 Cayuga, Haklimand County, 1,015 K Chapleau, Sudbury Division, 2,934 T Chatham, Chatham-Kent Division, 43,409 L Chesley, Bruce County, 1,904 G Chesley, Bruce County, 1,904 G Chesterville, Stormont, Dundas and Glengarry Counties, 1,497 Clinton, Huron County, 3,216 Cobalt, Timiskaming District, 1,401 U Cobden, Renfrew County, 1,020 D-Cobourg, Northumberland County, 16,027 H-Cochrane, Cochrane District, 4,443 S Collborne, Northumberland County, 2,054 H-Colchester, Essex County, 1,960 M Collingwood, Simcoe County, 1,596 G Collisty Counties, 47,403 E-Creemore, Simcoe County, 1,285 G Crystal Beach, Niagara Regional Municipality, 6,321 Deep River, Simcoe County, 1,485 Deseronto, Hastings County, 1,437 Deep River, Renfrew County, 4,379 C-Delhi, Norfolk County, 4,155 Deseronto, Hastings County, 1,315 Deseronto, Hastings County, 1,317 Dundas, Hamilton Division, 23,125 T-Dunnville, Haldimand County, 1,2471 K Durham, Grey County, 1,315 K Ear Falls, Kenora District, 1,170 R East Gwillimbury, York Regional Municipality, 19,770 H Eliot Lake, Algoma District, 1,158 Eim Vale, Simcoe County, 1,389 E-Iliot Lake, Algoma District, 1,158 Eimra, Waterion Regional Municipality, 7,497 L Elliot Lake, Algoma District, 1,358 Eimrale, Simcoe County, 1,860 F Eliora, Wellington County, 1,860 F Eliora, Mellington County, 1,860 F Eliora, Mellington County, 1,860 F Eliora, Mellington County, 1,860 F Eliora, Wellington County, 1,860 F Eliora, Wellington County, 1,860 F Eliora, Wellington County, 1,860 F Eliora, Wellingto	Caledon, Peel Regional Municipality 39 893	H-
Cambridge, Waterioo Regional Municipality, 101,429 S-Campbellford, Northumberland County, 3,647 Gannington, Durham Regional Municipality, 2,018 Gapreol, Sudbury District, 3,410 A Cardinal, Leeds and Grenville Counties, 1,777 F-Carleton Place, Lanark County, 8,450 Escasselman, Prescott and Russell Counties, 2,877 Cayuga, Haklimand County, 1,015 K Chapleau, Sudbury Division, 2,934 T Chatham, Chatham-Kent Division, 43,409 L Chesley, Bruce County, 1,904 G Chesterville, Stormont, Dundas and Glengary Counties, 1,497 Clinton, Huron County, 3,216 Cobalt, Timiskaming District, 1,401 U Cobden, Renfrew County, 1,020 D-Cobourg, Northumberland County, 1,6027 H-Cochrane, Cochrane District, 4,443 S Collborne, Northumberland County, 1,6027 H-Colchester, Essex County, 1,960 M Collingwood, Simcoe County, 1,596 G Cowstown, Simcoe County, 1,666 N-Corrwall, Stormont, Dundas and Glengary Counties, 47,403 E-Creemore, Simcoe County, 1,285 G Crystal Beach, Niagara Regional Municipality, 6,321 Dese River, Simcoe County, 1,855 Beseronto, Hastings County, 1,811 G-Drayton, Wellington County, 1,411 S Dendals, Grey County, 2,514 Dresden, Chatham-Kent Division, 2,589 K Dryden, Kenora District, 6,711 S Dundals, Grey County, 1,315 K Ear Falls, Kenora District, 1,170 R East Gwillimbury, York Regional Municipality, 19,770 H Eganville, Renfrew County, 1,380 E-Iliot Lake, Algoma District, 1,158 E-Iliot Lake, Algoma District, 1,358 E-Ilimira, Waterion Regional Municipality, 7,497 L Elmvale, Simcoe County, 1,880 F-Elmvale, Simcoe County, 1,880 F-El	Caledonia, Haldimand County, 7.038	.U-1
Regional Municipality, 101,429 Campbelltord, Northumberiand County, 3,647 Garnington, Durham Regional Municipality, 2,018 Gapreol, Sudbury District, 3,410 Cardinal, Leeds and Grenville Counties, 1,777 F-Carleton Place, Lanark County, 8,450 Escarsiman, Prescott and Russell Counties, 2,877 D-Casselman, Prescott and Russell Counties, 2,877 D-Cayuga, Haklimand County, 1,015 K. Chapleau, Sudbury Division, 2,934 T. Chatham, Chatham-Kent Division, 43,409 L. Chesley, Bruce County, 1,904 Chesterville, Stormont, Dundas and Glengarry Counties, 1,497 Clinton, Huron County, 3,216 Cobalt, Timiskaming District, 1,401 U. Cobden, Renfrew County, 1,020 D-Cobourg, Northumberland County, 16,027 H-Cochrane, Cochrane District, 4,443 S. Collborne, Northumberland County, 16,027 H-Colchester, Essex County, 1,960 M. Collingwood, Simcoe County, 1,596 G. Cookstown, Simcoe County, 1,466 N-Corrwall, Stormont, Dundas and Glengarry Counties, 47,403 Creemore, Simcoe County, 1,485 G. Crystal Beach, Nilagara Regional Municipality, 6,321 Des Regional Municipality, 6,321 Des Prayton, Wellington County, 1,427 H. Dresden, Chatham-Kent Division, 2,589 K. Dundalk, Grey County, 1,176 Dundalk, Grey County, 1,176 Dundals, Hamilton Division, 2,3125 T-Dunnville, Haldimand County, 1,477 Regional Municipality, 19,770 Eganville, Renfrew County, 1,315 Ear Falls, Kenora District, 1,170 Reast Gwillimbury, York Regional Municipality, 19,770 Elmvale, Simcoe County, 1,860 Felliot Lake, Algoma District, 1,170 Relimira, Waterion Regional Municipality, 7,497 Limidal, Simcoe County, 1,860 Fellior Lake, Algoma District, 1,3158 Elmira, Waterion Regional Municipality, 7,497 Lemnule, Simcoe County, 1,860 Fellior Lake, Algoma District, 1,3158 Elmira, Waterion Regional Municipality, 7,497 Lemnule, Simcoel County, 1,860 Fellior Lake, Algoma District, 1,358 Elmira, Waterion Regi	Cambridge, Waterloo	
Campbellford, Morthumberland County, 3,647G- Cannington, Durham Regional Municipality, 2,018G Capreol, Sudbury District, 3,410	Regional Municipality 101 420	.S-1
Capreol, Sudbury Ustrict, 3,410 Cardinal, Leeds and Grenville Counties, 1,777 Carlieton Place, Lanark County, 8,450 E-Carlisle, Hamilton Division, 1,886 S-Casselman, Prescott and Russell Counties, 2,877 D-Cayuga, Haldimand County, 1,015 K-Chapleau, Sudbury Division, 2,934 T-Chatham, Chatham-Kent Division, 43,409 L-Chesterville, Stormont, Dundas and Glengarry Counties, 1,497 Clinton, Huron County, 3,216 Cloat, Timiskaming District, 1,401 U-Cobath, Timiskaming District, 1,401 U-Cobden, Renfrew County, 1,020 D-Cobourg, Northumberland County, 16,027 H-Cochrane, Cochrane District, 4,443 S-Collborne, Northumberland County, 2,054 H-Colchester, Essex County, 1,960 M-Collingwood, Simcoe County, 15,596 G-Cookstown, Simcoe County, 1,466 N-Corrwall, Stormont, Dundas and Glengarry Counties, 47,403 Ceremore, Simcoe County, 1,285 G-Crystal Beach, Niagara Regional Municipality, 6,321 Deep River, Renfrew County, 4,379 Deep River, Renfrew County, 1,415 Deseronto, Hastings County, 1,811 G-Drayton, Wellington County, 1,427 Delhi, Norfolk County, 1,558 K-Deseronto, Hastings County, 1,811 Sersyon, Wellington County, 1,427 Dundas, Hamilton Division, 2,589 K-Dryden, Kenora District, 6,711 S-Dundalk, Grey County, 1,315 K-Bar Falls, Kenora District, 1,170 Rast Gwillimbury, York Regional Municipality, 19,770 H-Bart Gunty, 1,315 K-Bar Falls, Kenora District, 1,170 Rast Gwillimbury, York Regional Municipality, 19,770 H-Bartielli, Simcoe County, 1,315 Ear Falls, Kenora District, 1,170 Rast Gwillimbury, York Regional Municipality, 19,770 H-Bartielli, Renfrew County, 1,315 Eimvalle, Simcoe County, 1,860 F-Eliot Lake, Algoma District, 1,358 Eimvalle, Simcoe County, 1,860 F-Eliora, Wellington County,	Campbellford, Northumberland County, 3.647	.G-1
Capreol, Sudbury Ustrict, 3,410 Cardinal, Leeds and Grenville Counties, 1,777 Carlieton Place, Lanark County, 8,450 E-Carlisle, Hamilton Division, 1,886 S-Casselman, Prescott and Russell Counties, 2,877 D-Cayuga, Haldimand County, 1,015 K-Chapleau, Sudbury Division, 2,934 T-Chatham, Chatham-Kent Division, 43,409 L-Chesterville, Stormont, Dundas and Glengarry Counties, 1,497 Clinton, Huron County, 3,216 Cloat, Timiskaming District, 1,401 U-Cobath, Timiskaming District, 1,401 U-Cobden, Renfrew County, 1,020 D-Cobourg, Northumberland County, 16,027 H-Cochrane, Cochrane District, 4,443 S-Collborne, Northumberland County, 2,054 H-Colchester, Essex County, 1,960 M-Collingwood, Simcoe County, 15,596 G-Cookstown, Simcoe County, 1,466 N-Corrwall, Stormont, Dundas and Glengarry Counties, 47,403 Ceremore, Simcoe County, 1,285 G-Crystal Beach, Niagara Regional Municipality, 6,321 Deep River, Renfrew County, 4,379 Deep River, Renfrew County, 1,415 Deseronto, Hastings County, 1,811 G-Drayton, Wellington County, 1,427 Delhi, Norfolk County, 1,558 K-Deseronto, Hastings County, 1,811 Sersyon, Wellington County, 1,427 Dundas, Hamilton Division, 2,589 K-Dryden, Kenora District, 6,711 S-Dundalk, Grey County, 1,315 K-Bar Falls, Kenora District, 1,170 Rast Gwillimbury, York Regional Municipality, 19,770 H-Bart Gunty, 1,315 K-Bar Falls, Kenora District, 1,170 Rast Gwillimbury, York Regional Municipality, 19,770 H-Bartielli, Simcoe County, 1,315 Ear Falls, Kenora District, 1,170 Rast Gwillimbury, York Regional Municipality, 19,770 H-Bartielli, Renfrew County, 1,315 Eimvalle, Simcoe County, 1,860 F-Eliot Lake, Algoma District, 1,358 Eimvalle, Simcoe County, 1,860 F-Eliora, Wellington County,	Cannington, Durham Regional Municipality, 2.018	G-
Carieton Place, Lanark County, 8,450 Carlisle, Hamilton Division, 1,886 Casselman, Prescott and Russell Counties, 2,877 Cayuga, Haldimand County, 1,015 K. Chapleau, Sudbury Division, 2,934 Chapleau, Sudbury Division, 2,934 Chapleau, Sudbury Division, 43,409 Chesterville, Stormont, Dundas and Glengary Counties, 1,497 Clinton, Huron County, 3,216 Cobalt, Timiskaming District, 1,401 U Cobden, Rentrew County, 1,020 Cobalt, Timiskaming District, 1,401 U Cobden, Rentrew County, 1,020 Cochrane, Cochrane District, 4,443 S. Collborne, Northumberland County, 16,027 H-Colchaster, Essex County, 1,960 M. Collingwood, Simcoe County, 1,596 G. Collistone, Northumberland County, 2,054 H-Colchaster, Essex County, 1,960 M. Collingwood, Simcoe County, 1,466 M-Cornwall, Stormont, Dundas and Glengarry Counties, 47,403 Greemore, Simcoe County, 1,285 Grystal Beach, Niagara Regional Municipality, 6,321 Deep River, Rentrew County, 4,379 C-Delhi, Norfolk County, 4,155 K. Deseronto, Hastings County, 1,811 G-Drayton, Wellington County, 1,427 M-Dundals, Hamilton Division, 2,589 K. Durham, Grey County, 2,641 S. Dunnallie, Haldimand County, 1,2471 K. Durham, Grey County, 1,315 K. Ear Falls, Kenora District, 1,170 Reast Gwillimbury, York Regional Municipality, 19,770 Elliot Lake, Algoma District, 1,158 Elmira, Waterion Regional Municipality, 7,497 Elmira, Waterion Regional Municipality, 19,70 Elmira, Waterion Regional Municipality, 19,70 Elmira, Waterion Regional Municipality, 1,451 Elmira, Waterion Regional Municipality, 1,451 Elmira, Waterion Regional Municipality, 1,451 Elmira, Waterion Regional Municipality, 7,497 Elmira, Waterion Regional Municipality, 1,451 Elmira, Waterion Regional Municipality, 7,451 Elmira, Waterion Re	Capreol. Sudbury District. 3.410	A-
Carieton Place, Lanark County, 8,450 Carlisle, Hamilton Division, 1,886 Carlisle, Hamilton Division, 1,886 Casselman, Prescott and Russell Counties, 2,877 .D- Cayuga, Haldimand County, 1,015 Khapleau, Sudbury Division, 2,934 Chapleau, Sudbury Division, 2,934 Chapleau, Sudbury Division, 43,409 Chesler, Bruce County, 1,904 Ghesterville, Stormont, Dundas and Glengarry Counties, 1,497 Clinton, Huron County, 3,216 Cobalt, Timiskaming District, 1,401 U Cobden, Rentrew County, 1,020 Cobalt, Timiskaming District, 1,401 U Cobden, Rentrew County, 1,020 D- Cobourg, Northumberland County, 16,027 H- Cochrane, Cochrane District, 4,443 S. Collborne, Northumberland County, 2,054 H- Colchester, Essex County, 1,960 MCOllingwood, Simcoe County, 1,596 Geokstown, Simcoe County, 1,666 M- Cornwall, Stormont, Dundas and Glengarry Counties, 47,403 Greemore, Simcoe County, 1,285 Grystal Beach, Niagara Regional Municipality, 6,321 Deep River, Rentrew County, 4,379 C- Delhi, Norfolk County, 4,155 K Deseronto, Hastings County, 1,811 G- Drayton, Wellington County, 1,427 M Dresden, Chatham-Kent Division, 2,589 K Dryden, Kenora District, 6,711 S. Dundalk, Gery County, 1,776 N- Dundals, Hamilton Division, 23,125 T- Dundals, Hamilton Division, 23,125 T- Dundals, Hamilton Division, 23,125 T- Burham, Grey County, 1,315 K Ear Falls, Kenora District, 1,170 Reast Gwillimbury, York Regional Municipality, 19,770 Heliot Lake, Algoma District, 1,315 Elimira, Waterion Regional Municipality, 7,497 Elliot Lake, Algoma District, 1,358 Elimira, Waterion Regional Municipality, 7,497 Elliot Lake, Algoma District, 1,358 Elimira, Waterion Regional Municipality, 19,770 Elliotale, Simcoe County, 1,860 Fellora Wellington County, 1,850 Fellora Wellington County, 1,850 Fellora Wellington County, 1,851 Counties, 1,458 Fellora Wellington County, 1,551 Fellora Wellington County, 1,	Cardinal, Leeds and Grenville Counties, 1,777	F-1
Carlisle, Hamilton Division, 1,886 S- Casselman, Prescott and Russell Counties, 2,877 D- Casyuga, Hadilmand County, 1,015 K Chapleau, Sudbury Division, 2,934 T. Chatham, Chatham-Kent Division, 43,409 L. Chesley, Bruce County, 1,904 G. Chesterville, Stormont, Dundas and Glengarry Counties, 1,497 E- Clinton, Huron County, 3,216 J. Cobalt, Timiskaming District, 1,401 U. Cobden, Renfrew County, 1,020 D- Cobourg, Northumberland County, 16,027 H- Cochrane, Cochrane District, 4,443 S. Collborne, Northumberland County, 2,054 H- Colchester, Essex County, 1,960 M. Collingwood, Simcoe County, 15,596 G. Cookstown, Simcoe County, 1,466 N- Cormwall, Stormont, Dundas and Glengarry Counties, 47,403 E- Creemore, Simcoe County, 1,285 G. Crystal Beach, Niagara Regional Municipality, 6,321 K. Deseronto, Hastings County, 4,175 K. Deseronto, Hastings County, 1,411 G- Drayton, Wellington County, 1,427 H. Dundas, Hamilton Division, 2,589 K. Dryden, Kenora District, 6,711 S. Dundalk, Grey County, 1,315 K. Ear Falls, Kenora District, 6,711 S. Dundalk, Grey County, 1,315 K. Ear Falls, Kenora District, 1,170 R. East Gwillimbury, York Regional Municipality, 19,770 H. Eganville, Renfrew County, 1,385 B. Elliot Lake, Algoma District, 1,170 R. East Gwillimbury, York Regional Municipality, 19,770 H. Eganville, Renfrew County, 1,388 B. Elliot Lake, Algoma District, 1,358 B. Elliot Lake, Algoma District, 1,358 B. Elliora, Wellington County, 1,860 F. Elmane, Simcoe County, 1,860 F. Elmane, Simcoe County, 1,860 F. Elmane, Simcoe County, 1,860 F. Elliora, Wellington County, 1,860 F. Elemane, Simcoe County, 1,860 F. Elemane, Simcoe County, 1,860 F. Elmane, Simcoe County, 1,8	Carleton Place, Lanark County, 8,450	.E-1
Casselman, Prescott and Russell Counties, 2,877. D-Cayuga, Haldimand County, 1,015 K. K. Chapleau, Sudbury Division, 2,934 T. Chatham, Chatham-Kent Division, 43,409 L. Chesterville, Stormont, Dundas and Glengarry Counties, 1,497 E. Clinton, Huron County, 3,216 L. Cobalt, Timiskaming District, 1,401 U. Cobden, Renfrew County, 1,020 D-Cobourg, Northumberland County, 16,027 H-Cochrane, Cochrane District, 4,443 S. Colborne, Northumberland County, 16,027 H-Colchester, Essex County, 1,960 M. Collingwood, Simcoe County, 1,596 G. Cookstown, Simcoe County, 1,466 N-Corwall, Stormont, Dundas and Glengarry Counties, 47,403 E. Creemore, Simcoe County, 1,285 G. Crystal Beach, Niagara Regional Municipality, 6,321 Deep River, Renfrew County, 4,379 C-Delhi, Norfolk County, 4,155 K. Deseronto, Hastings County, 1,481 G-Drayton, Wellington County, 1,427 H. Dresden, Chatham-Kent Division, 2,589 K. Dryden, Kenora District, 6,711 S. Dundalk, Grey County, 1,776 N. Dundas, Hamilton Division, 23,125 T-Dunnville, Haldimand County, 1,477 K. Pundas, Hamilton Division, 23,125 T-Dunnville, Haldimand County, 1,477 K. Regional Municipality, 19,770 R. East Gwillimbury, York Regional Municipality, 19,770 R. Elliot Lake, Algoma District, 1,170 R. Elser G. Gunty, Renfrew County, 1,880 F. Elliot Lake, Algoma District, 1,3158 B. Elliot Lake, Algoma District, 1,358 B. Elliora, Wellington County, 1,860 F. Elliora, Wellington County, 1	Carlisle. Hamilton Division. 1.886	S-1
Cayuga, Haklimand County, 1,015	Casselman, Prescott and Russell Counties, 2,877.	.D-1
Chesterville, Stormont, Dundas and Glengarry Counties, 1,497 Clinton, Huron County, 3,216 Clobalt, Timiskaming District, 1,401 UC Cobden, Renfrew County, 1,020 Cobdung, Northumberland County, 16,027 H-Cochrane, Cochrane District, 4,443 S. Coliborne, Northumberland County, 2,054 H-Colchester, Essex County, 1,960 MCCOllingwood, Simcoe County, 1,596 G. Cookstown, Simcoe County, 1,666 N-Corwall, Stormont, Dundas and Glengarry Counties, 47,403 Creemore, Simcoe County, 1,285 G. Crystal Beach, Niagara Regional Municipality, 6,321 Deep River, Renfrew County, 4,379 C-Delhi, Norfolk County, 4,155 Deseronto, Hashings County, 1,811 G-Drayton, Wellington County, 1,427 H. Dresden, Chatham-Kent Division, 2,589 K. Dryden, Kenora District, 6,711 S. Dundalk, Grey County, 1,776 Dundas, Hamilton Division, 23,125 T-Dunnville, Haldimand County, 1,2471 K. Burham, Grey County, 2,641 G. Dutton, Elgin County, 1,315 Ear Falls, Kenora District, 1,170 R. East Gwillimbury, York Regional Municipality, 19,770 Elim Lake, Algoma District, 1,315 Elim Lake, Algoma District, 1,358 Elimira, Waterion Regional Municipality, 7,497 Elimale, Simcoe County, 1,860 Fellora, Wellington County, 1,851 Elerra, Wellington County, 1,860 Fellora, Wellington County, 1,851 Fellora, Wellington County, 1,851 Fellora, Wellington County, 1,851 Fellora, Wellington County, 1,850 Fellora, Wellington County, 1,851 Fellora, Wellington Count	Cayuga, Haldimand County, 1,015	K-
Chesterville, Stormont, Dundas and Glengarry Counties, 1,497 Clinton, Huron County, 3,216 Clobalt, Timiskaming District, 1,401 UC Cobden, Renfrew County, 1,020 Cobdung, Northumberland County, 16,027 H-Cochrane, Cochrane District, 4,443 S. Coliborne, Northumberland County, 2,054 H-Colchester, Essex County, 1,960 MCCOllingwood, Simcoe County, 1,596 G. Cookstown, Simcoe County, 1,666 N-Corwall, Stormont, Dundas and Glengarry Counties, 47,403 Creemore, Simcoe County, 1,285 G. Crystal Beach, Niagara Regional Municipality, 6,321 Deep River, Renfrew County, 4,379 C-Delhi, Norfolk County, 4,155 Deseronto, Hashings County, 1,811 G-Drayton, Wellington County, 1,427 H. Dresden, Chatham-Kent Division, 2,589 K. Dryden, Kenora District, 6,711 S. Dundalk, Grey County, 1,776 Dundas, Hamilton Division, 23,125 T-Dunnville, Haldimand County, 1,2471 K. Burham, Grey County, 2,641 G. Dutton, Elgin County, 1,315 Ear Falls, Kenora District, 1,170 R. East Gwillimbury, York Regional Municipality, 19,770 Elim Lake, Algoma District, 1,315 Elim Lake, Algoma District, 1,358 Elimira, Waterion Regional Municipality, 7,497 Elimale, Simcoe County, 1,860 Fellora, Wellington County, 1,851 Elerra, Wellington County, 1,860 Fellora, Wellington County, 1,851 Fellora, Wellington County, 1,851 Fellora, Wellington County, 1,851 Fellora, Wellington County, 1,850 Fellora, Wellington County, 1,851 Fellora, Wellington Count	Chapleau, Sudbury Division, 2,934	T-
Chesterville, Stormont, Dundas and Glengarry Counties, 1,497 Clinton, Huron County, 3,216 Clobalt, Timiskaming District, 1,401 UC Cobden, Renfrew County, 1,020 Cobdung, Northumberland County, 16,027 H-Cochrane, Cochrane District, 4,443 S. Coliborne, Northumberland County, 2,054 H-Colchester, Essex County, 1,960 MCCOllingwood, Simcoe County, 1,596 G. Cookstown, Simcoe County, 1,666 N-Corwall, Stormont, Dundas and Glengarry Counties, 47,403 Creemore, Simcoe County, 1,285 G. Crystal Beach, Niagara Regional Municipality, 6,321 Deep River, Renfrew County, 4,379 C-Delhi, Norfolk County, 4,155 Deseronto, Hashings County, 1,811 G-Drayton, Wellington County, 1,427 H. Dresden, Chatham-Kent Division, 2,589 K. Dryden, Kenora District, 6,711 S. Dundalk, Grey County, 1,776 Dundas, Hamilton Division, 23,125 T-Dunnville, Haldimand County, 1,2471 K. Burham, Grey County, 2,641 G. Dutton, Elgin County, 1,315 Ear Falls, Kenora District, 1,170 R. East Gwillimbury, York Regional Municipality, 19,770 Elim Lake, Algoma District, 1,315 Elim Lake, Algoma District, 1,358 Elimira, Waterion Regional Municipality, 7,497 Elimale, Simcoe County, 1,860 Fellora, Wellington County, 1,851 Elerra, Wellington County, 1,860 Fellora, Wellington County, 1,851 Fellora, Wellington County, 1,851 Fellora, Wellington County, 1,851 Fellora, Wellington County, 1,850 Fellora, Wellington County, 1,851 Fellora, Wellington Count	Chatham, Chatham-Kent Division, 43,409	
Glengarry Counties, 1,497 E-Clinton, Huron County, 3,216	Chesley, Bruce County, 1,904	G-
Glengarry Counties, 1,497 E-Clinton, Huron County, 3,216	Chesterville, Stormont, Dundas and	
Cobalt, Timiskaming District, 1,401 UC Obden, Renfrew County, 1,020 DC Obdourg, Northumberland County, 16,027 H-Cochrane, Cochrane District, 4,443 SC Olborne, Northumberland County, 2,054 H-Cochrane, Cochrane District, 4,443 SC Olborne, Northumberland County, 2,054 H-Cochester, Essex County, 1,960 M Collingwood, Simcoe County, 1,5596 GC Cookstown, Simcoe County, 1,5596 GC Cookstown, Simcoe County, 1,466 N-Cornwall, Stormont, Dundas and Glengarry Counties, 47,403 E-Creemore, Simcoe County, 1,285 GC Crystal Beach, Niagara Regional Municipality, 6,321 K Deep River, Renfrew County, 4,379 C-Delhi, Norfolk County, 4,155 K Deseronto, Hastings County, 1,411 G-Drayton, Wellington County, 1,427 H Dresden, Chatham-Kent Division, 2,589 K Dryden, Kenora District, 6,711 S Dundalk, Grey County, 1,776 N-Dundas, Hamilton Division, 23,125 T-Dunnville, Haldimand County, 12,471 K Durham, Grey County, 2,641 G Dutton, Elgin County, 1,315 K Ear Falls, Kenora District, 1,170 R East Gwillimbury, York Regional Municipality, 19,770 H Eganville, Renfrew County, 1,319 D-Elliot Lake, Algoma District, 1,319 D-Elliot Lake, Algoma District, 1,358 B Elmira, Waterloo Regional Municipality, 7,487 L Elmvale, Simcoe County, 1,860 F Elmrule, Prescott and Russell Counties, 1,458 E-Februn, Prescott and Russell Cou	Glengarry Counties, 1,497	E-1
Cochrane, Cochrane District, 4,443 S. Collborne, Northumberland County, 2,054 H- Collenester, Essex County, 1,960 M. Collingwood, Simcoe County, 15,596 G. Cookstown, Simcoe County, 1,466 M- Cornwall, Stormont, Dundas and Glengarry Counties, 47,403 E- Creemore, Simcoe County, 1,285 G. Crystal Beach, Niagara Regional Municipality, 6,321 K. Deep River, Renfrew County, 4,379 C- Delhi, Norfolk County, 4,155 K. Deseronto, Hastings County, 1,811 G- Drayton, Wellington County, 1,427 H. Dresden, Chatham-Kent Division, 2,589 K. Dryden, Kenora District, 6,711 S. Dundalk, Grey County, 1,765 M- Dundas, Hamilton Division, 23,125 T- Dunnville, Haldimand County, 12,471 K. Durham, Grey County, 2,641 G. Dutton, Eigin County, 1,315 K. Ear Falls, Kenora District, 1,170 R. East Gwillimbury, York Regional Municipality, 19,770 H. Eganville, Renfrew County, 1,315 K. Egan Gallen, Renfrew County, 1,315 K. Egan Gallen, Renfrew County, 1,315 K. Egin County, 1,315 K. Egin County, 1,315 K. Egin County, 1,315 K. Egin Gunty, 1,315 K. Egin County, 1,315 K. Egin Gunty, 1,315 K	Clinton, Huron County, 3,216	!-
Cochrane, Cochrane District, 4,443 S. Coolborne, Northumberland County, 2,054 H- Colchester, Essex County, 1,960 M. Collingwood, Simcoe County, 1,5596 G. Cookstown, Simcoe County, 1,466 M- Cornwall, Stormont, Dundas and Glengarry Counties, 47,403 E- Creemore, Simcoe County, 1,285 G. Crystal Beach, Niagara Regional Municipality, 6,321 K. Deep River, Renfrew County, 4,379 C- Delhi, Norfolk County, 4,155 K. Deseronto, Hastings County, 1,811 G- Drayton, Wellington County, 1,427 H. Drayton, Wellington County, 1,427 H. Dundalk, Grey County, 1,76 M. Dundalk, Grey County, 1,76 M. Dundalk, Grey County, 1,76 M. Dundalk, Grey County, 2,641 G. Dutton, Elgin County, 1,315 K. Ear Falls, Kenora District, 1,170 R. East Gwillimbury, York Regional Municipality, 19,770 H. Eganville, Renfrew County, 1,315 K. Earl Falls, Kenora District, 1,170 R. East Gwillimbury, York Regional Municipality, 19,770 H. Eganville, Renfrew County, 1,315 K. Elliot Lake, Algoma District, 1,358 B. Elliot Lake, Algoma District, 1,358 B. Ellimira, Waterion Regional Municipality, 7,497 L. Elmvalle, Simcoe County, 1,860 F. Elmar, Wellington County, 1,860 F. Elmar, Wellington County, 1,851 G. Entryrun, Prescott and Russell Counties, 1,458 E.	Cobalt, Timiskaming District, 1,401	U-
Cochrane, Cochrane District, 4,443 S. Coolborne, Northumberland County, 2,054 H- Colchester, Essex County, 1,960 M. Collingwood, Simcoe County, 1,5596 G. Cookstown, Simcoe County, 1,466 M- Cornwall, Stormont, Dundas and Glengarry Counties, 47,403 E- Creemore, Simcoe County, 1,285 G. Crystal Beach, Niagara Regional Municipality, 6,321 K. Deep River, Renfrew County, 4,379 C- Delhi, Norfolk County, 4,155 K. Deseronto, Hastings County, 1,811 G- Drayton, Wellington County, 1,427 H. Drayton, Wellington County, 1,427 H. Dundalk, Grey County, 1,76 M. Dundalk, Grey County, 1,76 M. Dundalk, Grey County, 1,76 M. Dundalk, Grey County, 2,641 G. Dutton, Elgin County, 1,315 K. Ear Falls, Kenora District, 1,170 R. East Gwillimbury, York Regional Municipality, 19,770 H. Eganville, Renfrew County, 1,315 K. Earl Falls, Kenora District, 1,170 R. East Gwillimbury, York Regional Municipality, 19,770 H. Eganville, Renfrew County, 1,315 K. Elliot Lake, Algoma District, 1,358 B. Elliot Lake, Algoma District, 1,358 B. Ellimira, Waterion Regional Municipality, 7,497 L. Elmvalle, Simcoe County, 1,860 F. Elmar, Wellington County, 1,860 F. Elmar, Wellington County, 1,851 G. Entryrun, Prescott and Russell Counties, 1,458 E.	Cobden, Hentrew County, 1,020	.D-1
Colchester, Essex County, 1,960 M Collingwood, Simcoe County, 15,596 G Cookstown, Simcoe County, 1,666 N- Cornwall, Stormont, Dundas and Glengarry Counties, 47,403 E- Creemore, Simcoe County, 1,285 G Crystal Beach, Magara Regional Municipality, 6,321 K Deep River, Rentrew County, 4,379 C- Delhi, Norfolk County, 4,155 K Deseronto, Hastings County, 1,811 G- Drayton, Wellington County, 1,427 H Dresden, Chatham-Kent Division, 2,589 K Dryden, Kenora District, 6,711 S Dundalk, Grey County, 1,776 N Dundas, Hamilton Division, 23,125 T- Dunnville, Haldimand County, 12,477 K Durham, Grey County, 1,315 K Ear Falls, Kenora District, 1,170 R East Gwillimbury, York Regional Municipality, 19,770 H Eganville, Rentrew County, 1,319 D- Elliot Lake, Algoma District, 1,358 B Elmira, Waterion Regional Municipality, 7,497 L Elmvale, Simcoe County, 1,860 F Elmrale, Simcoe County, 1,851 C Elmrale, Simcoe County, 1,851 F Elora, Wellington County, 4,521 C Embrun, Prescott and Russell Counties, 1,458 E-	Conducts, Northumberland County, 16,027	.H-1
Colchester, Essex County, 1,960 M Collingwood, Simcoe County, 15,596 G Cookstown, Simcoe County, 1,666 N- Cornwall, Stormont, Dundas and Glengarry Counties, 47,403 E- Creemore, Simcoe County, 1,285 G Crystal Beach, Magara Regional Municipality, 6,321 K Deep River, Rentrew County, 4,379 C- Delhi, Norfolk County, 4,155 K Deseronto, Hastings County, 1,811 G- Drayton, Wellington County, 1,427 H Dresden, Chatham-Kent Division, 2,589 K Dryden, Kenora District, 6,711 S Dundalk, Grey County, 1,776 N Dundas, Hamilton Division, 23,125 T- Dunnville, Haldimand County, 12,477 K Durham, Grey County, 1,315 K Ear Falls, Kenora District, 1,170 R East Gwillimbury, York Regional Municipality, 19,770 H Eganville, Rentrew County, 1,319 D- Elliot Lake, Algoma District, 1,358 B Elmira, Waterion Regional Municipality, 7,497 L Elmvale, Simcoe County, 1,860 F Elmrale, Simcoe County, 1,851 C Elmrale, Simcoe County, 1,851 F Elora, Wellington County, 4,521 C Embrun, Prescott and Russell Counties, 1,458 E-	Colhorae, Northumberland County 2.054	5-
Collingwood, Simcoe County, 15,596 G Cookstown, Simcoe County, 1,466 M- Cornwall, Stormont, Dundas and Glengarry Counties, 47,403 E- Creemore, Simcoe County, 1,285 G Crystal Beach, Magara Regional Municipality, 6,321 K Deep River, Renfrew County, 4,379 C- Delhi, Norfolk County, 4,155 K Deseronto, Hastings County, 1,811 G- Drayton, Wellington County, 1,427 H Dresden, Chatham-Kent Division, 2,589 K Dryden, Kenora District, 6,711 S Dundalk, Grey County, 1,76 M- Dundas, Handiton Division, 23,125 T- Dunnville, Haldimand County, 12,471 K Durham, Grey County, 1,315 K Ear Falls, Kenora District, 1,170 R East Gwillimbury, York Regional Municipality, 19,770 H Eganville, Renfrew County, 1,315 K Egan Falls, Kenora District, 1,170 R Estar Gwillimbury, York Regional Municipality, 19,770 H Eganville, Renfrew County, 1,319 D- Elliot Lake, Algoma District, 1,358 B Elmira, Waterion Regional Municipality, 7,497 L Elmvale, Simcoe County, 1,860 F Elmrale, Jenore County, 1,851 Counties, 1,458 F-	Coloborne, Northumberiand County, 2,054	.H-1
Cornwall, Stormont, Dundas and Glengarry Counties, 47,403 E-Creemore, Simcoe County, 1,285 G. Crystal Beach, Magara Regional Municipality, 6,321 K. Deep River, Renfrew County, 4,379 C-Delhi, Morfolk County, 4,155 K. Deseronto, Hastings County, 1,811 G-Toyton, Wellington County, 1,427 H. Dresden, Chatham-Kent Division, 2,589 K. Dryden, Kenora District, 6,711 S. Dryden, Kenora District, 6,711 S. Drundalk, Grey County, 1,776 M-Dundas, Hamilton Division, 23,125 T-Dunnville, Haldimand County, 12,471 K. Durham, Grey County, 2,641 G. Dutton, Elgin County, 1,315 K. Ear Falls, Kenora District, 1,170 R. East Gwillimbury, York Regional Municipality, 19,770 H. Eganville, Renfrew County, 1,319 D-Elliot Lake, Algoma District, 13,588 B. Elmira, Waterion Regional Municipality, 7,487 Elmvale, Simcoe County, 1,860 F. Elmvale, Simcoe County, 1,860 F. Elmvale, Simcoe County, 1,860 F. Elmvale, Simcoe County, 1,851 G. Fellora, Wellington County, 4,521 C. Fellora, We	Colchester, Essex County, 1,960	M-
Cornwall, Stormont, Dundas and Glengarry Counties, 47,403 E-Creemore, Simcoe County, 1,285 G. Crystal Beach, Magara Regional Municipality, 6,321 K. Deep River, Renfrew County, 4,379 C-Delhi, Morfolk County, 4,155 K. Deseronto, Hastings County, 1,811 G-Toyton, Wellington County, 1,427 H. Dresden, Chatham-Kent Division, 2,589 K. Dryden, Kenora District, 6,711 S. Dryden, Kenora District, 6,711 S. Drundalk, Grey County, 1,776 M-Dundas, Hamilton Division, 23,125 T-Dunnville, Haldimand County, 12,471 K. Durham, Grey County, 2,641 G. Dutton, Elgin County, 1,315 K. Ear Falls, Kenora District, 1,170 R. East Gwillimbury, York Regional Municipality, 19,770 H. Eganville, Renfrew County, 1,319 D-Elliot Lake, Algoma District, 13,588 B. Elmira, Waterion Regional Municipality, 7,487 Elmvale, Simcoe County, 1,860 F. Elmvale, Simcoe County, 1,860 F. Elmvale, Simcoe County, 1,860 F. Elmvale, Simcoe County, 1,851 G. Fellora, Wellington County, 4,521 C. Fellora, We	Contrology Cimena County, 13,396	M. d
Glengarry Counties, 47,403 Creemore, Simcoe County, 1,285 Gerystal Beach, Magara Regional Municipality, 6,321 Deep River, Rentrew County, 4,379 Collin, Norfolk County, 4,379 Collin, Norfolk County, 4,379 Collin, Col	Consumit Starmont Dunden and	.IN-1
Crystal Beach, Magara Regional Municipality, 6,321 Regional Municipality, 6,321 Regional Municipality, 6,321 Repep River, Renfrew County, 4,379 Co- Delhi, Norfolk County, 4,155 Reseronto, Hashings County, 1,811 Grayton, Wellington County, 1,427 H. Dresden, Chatham-Kent Division, 2,589 K. Dryden, Kenora District, 6,711 S. Dundalk, Grey County, 1,776 N. Dundalk, Grey County, 1,776 Dundals, Hamilton Division, 23,125 T- Dunnville, Haldimand County, 12,471 K. Durham, Grey County, 2,641 G. Dutton, Elgin County, 1,315 K. Ear Falls, Kenora District, 1,170 R. East Gwillimbury, York Regional Municipality, 19,770 Reganville, Renfrew County, 1,319 Delliot Lake, Algoma District, 13,588 Elmira, Waterion Regional Municipality, 7,497 Ilmvale, Simcoe County, 1,860 Fellora, Wellington County, 4,521 Elmvale, Simcoe County, 1,860 Fellora, Wellington County, 4,521 Elmvale, Jamos County, 4,521 Elmvale, Jamos Russell Counties, 1,458 Fellora, Wellington County, 4,521 Elmvale, 1,458 Fellora, Wellington County, 1,458 Fellora, Wellington County, 4,521 Fellora, Wellington County, 1,458 Fellora, Wellington County, 1,451 Fellora, Wellington County, 1,451 Fellora, Wellington County, 1,451 Fellora, Wellington County, 1,451 Fellora, Wellington	Clangers Counting A7 402	E 4
Crystal Beach, Magara Regional Municipality, 6,321 Regional Municipality, 6,321 Regional Municipality, 6,321 Repep River, Renfrew County, 4,379 Co- Delhi, Norfolk County, 4,155 Reseronto, Hashings County, 1,811 Grayton, Wellington County, 1,427 H. Dresden, Chatham-Kent Division, 2,589 K. Dryden, Kenora District, 6,711 S. Dundalk, Grey County, 1,776 N. Dundalk, Grey County, 1,776 Dundals, Hamilton Division, 23,125 T- Dunnville, Haldimand County, 12,471 K. Durham, Grey County, 2,641 G. Dutton, Elgin County, 1,315 K. Ear Falls, Kenora District, 1,170 R. East Gwillimbury, York Regional Municipality, 19,770 Reganville, Renfrew County, 1,319 Delliot Lake, Algoma District, 13,588 Elmira, Waterion Regional Municipality, 7,497 Ilmvale, Simcoe County, 1,860 Fellora, Wellington County, 4,521 Elmvale, Simcoe County, 1,860 Fellora, Wellington County, 4,521 Elmvale, Jamos County, 4,521 Elmvale, Jamos Russell Counties, 1,458 Fellora, Wellington County, 4,521 Elmvale, 1,458 Fellora, Wellington County, 1,458 Fellora, Wellington County, 4,521 Fellora, Wellington County, 1,458 Fellora, Wellington County, 1,451 Fellora, Wellington County, 1,451 Fellora, Wellington County, 1,451 Fellora, Wellington County, 1,451 Fellora, Wellington	Creemore, Simone County 1 285	E-1
Regional Municipality, 6,321 K Deep River, Rentrew County, 4,379 C- Delhi, Morfolk County, 4,155 K Deseronto, Hastings County, 1,811 G- Drayton, Wellington County, 1,427 H Dresden, Chatham-Kent Division, 2,589 K Dryden, Kenora District, 6,711 S Dundalk, Grey County, 1,776 N Dundals, Hamilton Division, 23,125 T- Dunnville, Haldimand County, 12,471 K Durham, Grey County, 2,641 G Dutton, Elgin County, 1,315 K Ear Falls, Kenora District, 1,170 R East Gwillimbury, York Regional Municipality, 19,770 H Eganville, Rentrew County, 1,319 D- Elliot Lake, Algoma District, 13,588 B Elmira, Waterloo Regional Municipality, 7,497 L Elmvale, Simcoe County, 1,860 F Elmra, Wellington County, 1,851 O- Elmrale, Simcoe County, 1,860 F Elmrale, Simcoe County, 1,860 F Elmrale, Prescott and Russell Counties, 1,458 F-		a-
Delhi, Norfolk County, 4,155	Regional Municipality 6 321	K-
Delhi, Norfolk County, 4,155	Deen River Renfrew County 4 270	C-1
Deseronto, Hastings County, 1,811 G- Drayton, Wellington County, 1,427 H Dresden, Chatham-Kent Division, 2,589 K Dryden, Kenora District, 6,711 S Dundalk, Grey County, 1,776 N Dundalk, Hamilton Division, 23,125 T Dunnville, Haldimand County, 12,471 K Durham, Grey County, 2,641 G Dutton, Elgin County, 1,315 K Ear Falls, Kenora District, 1,170 R East Gwillimbury, York Regional Municipality, 19,770 H Eganville, Rentrew County, 1,319 D Elliot Lake, Algoma District, 13,588 B Elmira, Waterloo Regional Municipality, 7,497 L Elmvalle, Simcoe County, 1,860 F Ellora, Wellington County, 4,521 D Elmrun, Prescott and Russell Counties, 1,458 E-	Delhi Nortalk County 4 155	K-1
Dundaik, Grey County, 1,776 Dundaik, Hamilton Division, 23,125 T-Dunrville, Haldinand County, 12,471 K Durham, Grey County, 2,641 G Dutton, Elgin County, 1,315 K Ear Falls, Kenora District, 1,170 R East Gwillimbury, York Regional Municipality, 19,770 H Eganville, Rentrew County, 1,319 D- Elliot Lake, Algoma District, 13,588 Elmira, Waterloo Regional Municipality, 7,497 LEImvalle, Simcoe County, 1,860 F Elora, Wellington County, 4,521 Lora, Prescott and Russell Counties, 1,458 L- Embrun, Prescott and Russell Counties, 1,458 L- Embrun, Prescott and Russell Counties, 1,458 E- Embrund, Prescott and Russell Counties, 1,458	Deceranto Hactimes County 1 811	G-1
Dundaik, Grey County, 1,776 Dundaik, Hamilton Division, 23,125 T-Dunrville, Haldinand County, 12,471 K Durham, Grey County, 2,641 G Dutton, Elgin County, 1,315 K Ear Falls, Kenora District, 1,170 R East Gwillimbury, York Regional Municipality, 19,770 H Eganville, Rentrew County, 1,319 D- Elliot Lake, Algoma District, 13,588 Elmira, Waterloo Regional Municipality, 7,497 LEImvalle, Simcoe County, 1,860 F Elora, Wellington County, 4,521 Lora, Prescott and Russell Counties, 1,458 L- Embrun, Prescott and Russell Counties, 1,458 L- Embrun, Prescott and Russell Counties, 1,458 E- Embrund, Prescott and Russell Counties, 1,458	Drayton, Wellington County, 1,011	.о-т. На
Dundaik, Grey County, 1,776 Dundaik, Hamilton Division, 23,125 T-Dunrville, Haldinand County, 12,471 K Durham, Grey County, 2,641 G Dutton, Elgin County, 1,315 K Ear Falls, Kenora District, 1,170 R East Gwillimbury, York Regional Municipality, 19,770 H Eganville, Rentrew County, 1,319 D- Elliot Lake, Algoma District, 13,588 Elmira, Waterloo Regional Municipality, 7,497 LEImvalle, Simcoe County, 1,860 F Elora, Wellington County, 4,521 Lora, Prescott and Russell Counties, 1,458 L- Embrun, Prescott and Russell Counties, 1,458 L- Embrun, Prescott and Russell Counties, 1,458 E- Embrund, Prescott and Russell Counties, 1,458	Dresden Chatham-Kent Division 2 589	K-
Dundaik, Grey County, 1,776 Dundaik, Hamilton Division, 23,125 T-Dunrville, Haldinand County, 12,471 K Durham, Grey County, 2,641 G Dutton, Elgin County, 1,315 K Ear Falls, Kenora District, 1,170 R East Gwillimbury, York Regional Municipality, 19,770 H Eganville, Rentrew County, 1,319 D- Elliot Lake, Algoma District, 13,588 Elmira, Waterloo Regional Municipality, 7,497 LEImvalle, Simcoe County, 1,860 F Elora, Wellington County, 4,521 Lora, Prescott and Russell Counties, 1,458 L- Embrun, Prescott and Russell Counties, 1,458 L- Embrun, Prescott and Russell Counties, 1,458 E- Embrund, Prescott and Russell Counties, 1,458	Dryden Kenora District 6 711	S-
Dunnville, Haldimand County, 12,471 K Durham, Grey County, 2,641 G Dutton, Eigin County, 1,315 K Ear Falls, Kenora District, 1,170 R East Gwillimbury, York Regional Municipality, 19,770 Heganville, Renfrew County, 1,319 D- Elliot Lake, Algoma District, 13,588 B Elmira, Waterion Regional Municipality, 7,497 L Elmvale, Simcoe County, 1,860 F Elora, Wellington County, 4,521 O- Enbrun, Prescott and Russell Counties, 1,458 E-	Dundalk, Grev County, 1,776	N-1
Dunnville, Haldimand County, 12,471 K Durham, Grey County, 2,641 G Dutton, Eigin County, 1,315 K Ear Falls, Kenora District, 1,170 R East Gwillimbury, York Regional Municipality, 19,770 Heganville, Renfrew County, 1,319 D- Elliot Lake, Algoma District, 13,588 B Elmira, Waterion Regional Municipality, 7,497 L Elmvale, Simcoe County, 1,860 F Elora, Wellington County, 4,521 O- Enbrun, Prescott and Russell Counties, 1,458 E-	Dundas, Hamilton Division, 23, 125	T-1
Durham, Grey County, 2,641 G Dutton, Elgin County, 1,315 K Ear Falls, Kenora District, 1,170 R East Gwillimbury, York R Fagnille, Renfrew County, 1,319 D- Elliot Lake, Algoma District, 13,588 B Elmira, Waterloo Regional Municipality, 7,497 L Elmvale, Simcoe County, 1,860 F Elora, Wellington County, 4,521 Q- Embrun, Prescott and Russell Counties, 1,458 E-	Dunnville, Haldimand County 12 471	К-
Ear Falls, Kenora District, 1,170 R East Gwillimbury, York Regional Municipality, 19,770 H Eganville, Renfrew County, 1,319 D- Elliot Lake, Algoma District, 13,588 B Elmira, Waterion Regional Municipality, 7,497 L Elmvale, Simcoe County, 1,860 F Elora, Wellington County, 4,521 P Entry, Prescott and Russell Counties, 1,458 E-	Durham, Grev County 2 641	G-
Ear Falls, Kenora District, 1,170 R East Gwillimbury, York Regional Municipality, 19,770 H Eganville, Renfrew County, 1,319 D- Elliot Lake, Algoma District, 13,588 B Elmira, Waterion Regional Municipality, 7,497 L Elmvale, Simcoe County, 1,860 F Elora, Wellington County, 4,521 P Entry, Prescott and Russell Counties, 1,458 E-	Dutton, Flain County, 1,315	K-
East Gwillimbury, York Regional Municipality, 19,770 H. Reganville, Renfrew County, 1,319	Far Falls, Kenora District, 1,170	B-
Eganville, Renfrew County, 1,319	Fast Gwillimhury York	
Eganville, Renfrew County, 1,319	Regional Municipality, 19.770	Н-
Elmvale, Simcoe County, 1,860	Eganville, Renfrew County 1 319	D-1
Elmvale, Simcoe County, 1,860	Elliot Lake, Algoma District, 13.588	В-
Elmvale, Simcoe County, 1,860	Elmira, Waterloo Regional Municipality, 7,497]-
Elora, Wellington County, 4,521	Elmvale, Simcoe County, 1.860	F-
Embrun, Prescott and Russell Counties, 1,458E- Emo, Rainy River District, 1,366	Elora, Wellington County, 4.521	.Q-1
Emo, Rainy River District, 1,366	Embrun, Prescott and Russell Counties, 1.458	.E-1
Englehart, Timiskamina District, 1,703	Emo, Rainy River District, 1,366	T-
	Englehart, Timiskaming District, 1,703	T-

Erin, Wellington County, 1,633 Espanola, Sudbury Division, 4,725	H-7
Espanola, Sudbury Division, 4,725	B-4
Essex Essex County, 6,785 Exeter, Huron County, 4,472 Fenelon Falls, Kawartha Lakes Division, 2,040	L-2
Fenelon Falls. Kawartha Lakes Division, 2 040	G-9
Fergus, Wellington County, 8,884 Flamborough, Hamilton Division, 34,037	I-6
Flamborough, Hamilton Division, 34,037	S-12
Forest, Lambton County, 3,020	J=4
Fort Albany, Cochrane District, 1,605	Q-7
Fort Albany, Cochrane District, 1,605 Fort Erie, Niagara Regional Municipality, 27,183 Fort Frances, Rainy River District, 8,790	N-3
Franklord, Hastings County, 2,096 Ganaroque, Leeds and Grenville Counties, 5,217 Georgina, York Regional Municipality, 34,777 Geralcton, Thunder Bay District, 2,627	G-11
Ganarogue, Leeds and Grenville Counties, 5,217	.G-14
Georgina, York Regional Municipality, 34,777	G-8
Geraldton, Thunder Bay District, 2,627	S-5
Glencoe, Middlesex County, 2,178	K-4
Goderich Huran County 7 553	.D-13
Goderich, Huron County, 7,553 Gore Bay, Manitoulin District, 907 Grand Bend, Huron County, 1,027	C-3
Grand Bend, Huron County, 1,027	J-4
Grand Valley, Dufferin County, 1,611 Gravenhurst, Muskoka District Municipality, 10,03 Grimsby, Niagara Regional Municipality, 19,585	H-7
Gravenhurst, Muskoka District Municipality, 10,03	F-8
Grimsby, Magara Regional Municipality, 19,565	1-14
Haileshury, Timiskamina District, 11,127	11-8
Haldimand, Haldimand County, 22,128	K-7
Guelph, Wellington County, 95,821 Haileybury, Timiskaming District, 11,127 Haldirland, Haldimand County, 22,128 Halton Hills, Halton Regional Municipality, 42,390	.Q-12
Hanover, Grey County, 6,844 Harriston, Wellington County, 2,008	H-5
Harriston, Wellington County, 2,008	H-0
Harrow, Essex County, 2,806 Hastirgs, Northumberland County, 1,140 Haveleck, Peterborough County, 1,352	.G-11
Havelock, Peterborough County, 1,352	.G-11
Hawkashuru Praecott and	
Russell Counties, 10,162 Hears, Cochrane District, 4,430 Hensall, Huron County, 1,187 Hillier, Prince Edward Division, 1,851	.D-16
Hears:, Cochrane District, 4,430	S-t
Hillier Prince Edward Division 1 851	H-19
Hillsburgh, Wellington County, 1,164	H-7
Hornepayne, Algoma District, 1,458	S-6
Hillsburgh, Wellington County, 1,164 Hornepayne, Algoma District, 1,458 Humphrey, Parry Sound District, 1,194 Huntsrille, Muskoka District Municipality, 15,918	E-8
Huntsville, Muskoka District Municipality, 15,918	E-9
Ignaci, Kenora District, 1,782 Ingersoll, Oxford County, 9,849 Innisfi, Simcoe County, 24,711 Iroqueis, Stormant, Dundas and	
Innisfil. Simcoe County, 24.711	G-8
Iroqueis, Stormont, Dundas and	
Glengarry Counties, 1,278 Iroquois Falls, Cochrane District, 4,403	F-18
Iroqueis Falls, Cochrane District, 4,403	T-7
Jarvis, Haldimand County, 1,710 Kanata, Ottawa Division, 47,909 Kapuskasing, Cochrane District, 10,036	F-1/
Kapuskasing, Cochrane District, 10.036	S-7
Keewatin, Kenora District, 2,058 Kempville, Leeds and Grenville Counties, 3,272	S-1
Kemp ville, Leeds and Grenville Counties, 3,272	E-15
Kenora, Kenora District, 10,063	S-1
Kincadine, Bruce County, 6,020 Kingsion, Frontenac County, 5,947 Kingswille, Essex County, 5,991 Kirkland Lake, Timiskaming District, 9,905 Kitchener, Wellington County, 178,420 Lakefield, Peterborough County, 2,444	C-11
Kingson, Prontenac County, 55,547	M-2
Kirkland Lake, Timiskaming District, 9,905	T-8
Kitchener, Wellington County, 178,420	I-6
Lakefield, Peterborough County, 2,444	.G-10
Leamington, Essex County, 16,188 Lincoh, Niagara Regional Municipality, 18,801	IVI-2
Lincott, mayara negional municipality, 16,601 Lindesv. Kawartha Lakee Division: 17,638	G-0
Lindsay, Kawartha Lakes Division, 17,638 Listovel, Perth Regional Municipality, 5,467 Little Current, Manitoulin District, 1,575]-{
Little Current, Manitoulin District, 1,575	C-4
London, Miadlesex County, 325,646	J-5
Long Sault, Stormont, Dundas and Glengarry Counties, 1,509	E 44
Longlar Thunder Ray District 2 074	S-1
Longlac, Thunder Bay District, 2,074	.D-16
Lucan, Middlesex County, 1,958	J-5
Lucknow, Bruce County, 1,215 Madoc, Hastings County, 1,464 Manitouwadge, Thunder Bay District, 3,394	H-4
Madoc, Hastings County, 1,464	_
Mannouwadge, Thunder Bay District, 3,394 Marathon, Thunder Bay District, 4,760	.G-12
Markcale, Grev County, 1.354	.G-12 S-5
	T-8
Markham, York Regional Municipality, 173,383	T-{ G-{ P-1{
Markcale, Grey County, 1,354 Marktam, York Regional Municipality, 173,383 Marmora, Hastings County, 1,483	T-6 G-6 P-15
Marmora, Hastings County, 1,483	T-6 G-6 P-15
Marktam, York Regional Municipality, 173,383 Marmora, Hastings County, 1,483 Massey, Sudbury Division, 1,171 Mattawa, Nipissing District, 2,281 Meatord, Grey County, 4,681	T-{ G-{ P-1{ G-11 B-4

INDEX (CONTINUED)

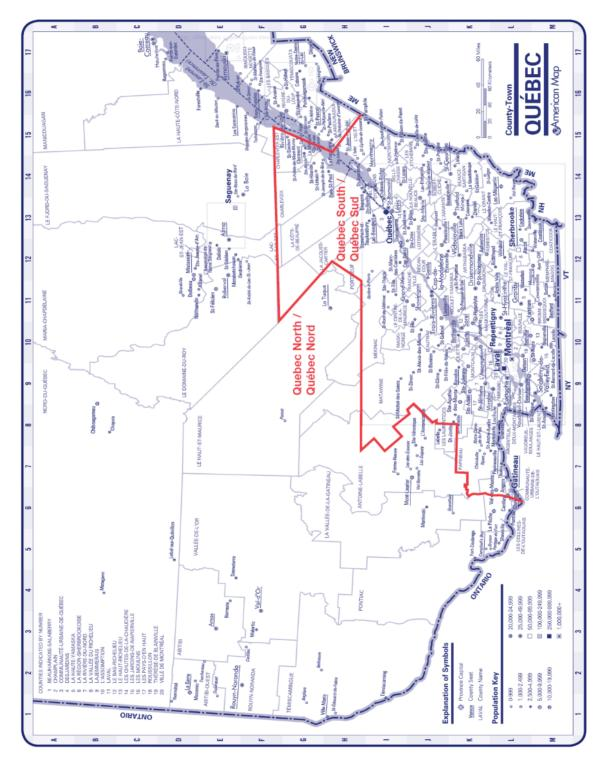
Map of Ontario

Merrickville, Leeds and Grenville Counties, 1,027E-14
Metcalfe, Ottawa Division, 1,576E-15
Midland, Simcoe County, 15.035F-7
Mildmay, Bruce County, 1,110H-5
Millbrook, Peterborough County, 1,312H-10
Milton, Halton Regional Municipality, 32,104R-12
Milverton, Perth Regional Municipality, 1,6181-5
Minden McChusten County 1 004
Minden, Haliburton County, 1,004F-9
Mississauga, Peel Regional Municipality, 544,382I-8
Mitchell, Perth Regional Municipality, 3,6701-5
Moonbeam, Cochrane District, 1,322S-7
Moose Factory, Cochrane District, 2,126R-7
Monsonee Cochrane District 1 939 R-7
Morrisburg, Stormont, Dundas and Glengarry Counties, 2,538E-16 Mount Albert, York Regional Municipality, 2,158N-15
Glengarry Counties 2 538 F-16
Mount Albert Vork Regional Municipality 2 158 N-15
Mount Brydges, Middlesex County, 2,229K-4
Mount Forest, Grey County, 4,530H-6
Munster, Ottawa Division, 1,466E-14
Nanticoke, Haldimand County, 23,485K-7
Napanee, Lennox and Addington Counties, 6,987G-13
Nepean, Ottawa Division, 115,100E-15
New Hamburg, Waterloo Regional Municipality, 6,494 .1-6
New Liskeard, Timiskaming District, 5,112T-8
Newmarket, York Regional Municipality, 57,125H-8
Niagara Falls, Niagara Regional Municipality, 76,917 J-9
Niagara-on-the-Lake, Niagara
Regional Municipality, 13,238T-16
Nickel Centre, Suddury District, 13,017A-6
Nickel Centre, Sudbury District, 13,017 A-6 Nipigon, Thunder Bay District, 2,210 T-4 Nobleton, York Regional Municipality, 3,177 P-13
Nobleton, York Regional Municipality, 3,177P-13
North Bay, Nipissing District, 54,332B-8
Norwich, Oxford County, 2,460J-6
Norwood, Peterborough County, 1,469
Oakville, Halton Regional Municipality, 128,405R-13
Omemee, Kawartha Lakes Division, 1,271G-10
Onaping Falls, Sudbury District, 5,277
Orangeville, Dufferin County, 21,498H-7
Oraligeville, Durierin County, 21,490
Orillia, Simcoe County, 27,846F-8
Osgoode, Ottawa Division, 2,009E-15
Oshawa, Durham Regional Municipality, 134,364H-9
Osnabruck, Stormont, Dundas and
Osnabruck, Stormont, Dundas and Glengarry Counties, 4,787
Osnabruck, Stormont, Dundas and Glengarry Counties, 4,787 E-16 Ottawa, Ottawa Division, 323,340 D-15 Owen Sound, Grey County, 21,390 F-6 Paisley, Bruce County, 1,106 G-5
Osnabruck, Stormont, Dundas and 6Iengarry Counties, 4,787 E-16 Ottawa, Ottawa Division, 323,340 D-15 Owen Sound, Grey County, 21,390 F-6 Paisley, Bruce County, 1,106 G-5 Palmerston, Grey County, 2,468 H-6
Osnabruck, Stormont, Dundas and 6Iengarry Counties, 4,787 E-16 Ottawa, Ottawa Division, 323,340 D-15 Owen Sound, Grey County, 21,390 F-6 Paisley, Bruce County, 1,106 G-5 Palmerston, Grey County, 2,468 H-6
Osnabruck, Stormont, Dundas and Glengarry Counties, 4,787 E-16 Ottawa, Ottawa Division, 323,340 D-15 Owen Sound, Grey County, 21,390 F-6 Paisley, Bruce County, 1,106 G-5 Palmerston, Grey County, 2,468 H-6 Paris, Brant County, 8,987 T-10 Parkhill, Middlesex County, 1,765 J-4
Osnabruck, Stormont, Dundas and Glengarry Counties, 4,787 E-16 Ottawa, Ottawa Division, 323,340 D-15 Owen Sound, Grey County, 21,390 F-6 Paisley, Bruce County, 1,106 G-5 Palmerston, Grey County, 2,468 H-6 Paris, Brant County, 8,987 T-10 Parkhill, Middlesex County, 1,765 J-4 Parry Sound, Parry Sound District, 6,336 D-7
Osnabruck, Stormont, Dundas and Glengarry Counties, 4,787 E-16 Ottawa, Ottawa Division, 323,340 D-15 Owen Sound, Grey County, 21,390 F-6 Paisley, Bruce County, 1,106 G-5 Palmerston, Grey County, 2,468 H-6 Paris, Brant County, 8,987 T-10 Parkhill, Middlesex County, 1,765 J-4 Parry Sound, Parry Sound District, 6,336 D-7 Pelham, Niagara Regional Municipality, 14,343 U-15
Osnabruck, Stormont, Dundas and Glengarry Counties, 4,787 E-16 Ottawa, Ottawa Division, 323,340 D-15 Owen Sound, Grey County, 21,390 F-6 Paisley, Bruce County, 1,106 G-5 Palmerston, Grey County, 2,468 H-6 Paris, Brant County, 8,987 T-10 Parkhill, Middlesex County, 1,765 J-4 Parry Sound, Parry Sound District, 6,336 D-7 Pelham, Niagara Regional Municipality, 14,343 U-15
Osnabruck, Stormont, Dundas and Glengarry Counties, 4,787 E-16 Ottawa, Ottawa Division, 323,340 D-15 Owen Sound, Grey County, 21,390 F-6 Paisley, Bruce County, 1,106 G-5 Palmerston, Grey County, 2,468 H-6 Paris, Brant County, 8,987 T-10 Parkhill, Middlesex County, 1,765 J-4 Parry Sound, Parry Sound District, 6,336 D-7 Pelham, Niagara Regional Municipality, 14,343 U-15 Pembroke, Renfrew County, 14,177 C-12 Penetanguishene, Simcoe County, 7,291 F-7
Osnabruck, Stormont, Dundas and Glengarry Counties, 4,787 E-16 Ottawa, Ottawa Division, 323,340 D-15 Owen Sound, Grey County, 21,390 F-6 Paisley, Bruce County, 1,106 G-5 Palmerston, Grey County, 2,468 H-6 Paris, Brant County, 8,987 T-10 Parkhill, Middlesex County, 1,765 J-4 Parry Sound, Parry Sound District, 6,336 D-7 Pelham, Niagara Regional Municipality, 14,343 U-15 Pembroke, Renfrew County, 14,177 C-12 Penetanguishene, Simcoe County, 7,291 F-7 Perth, Lanark County, 5,996 F-14
Osnabruck, Stormont, Dundas and Glengarry Counties, 4,787 E-16 Ottawa, Ottawa Division, 323,340 D-15 Owen Sound, Grey County, 21,390 F-6 Paisley, Bruce County, 1,106 G-5 Palmerston, Grey County, 2,468 H-6 Paris, Brant County, 8,987 T-10 Parkhill, Middlesex County, 1,765 J-4 Parry Sound, Parry Sound District, 6,336 D-7 Pelham, Niagara Regional Municipality, 14,343 U-15 Pembroke, Renfrew County, 14,177 G-12 Penetanguishene, Simcoe County, 7,291 F-7 Perth, Lanark County, 5,996 F-14 Petawawa, Benfrew County, 6,540 G-12
Osnabruck, Stormont, Dundas and Glengarry Counties, 4,787 E-16 Ottawa, Ottawa Division, 323,340 D-15 Owen Sound, Grey County, 21,390 F-6 Paisley, Bruce County, 1,106 G-5 Palmerston, Grey County, 2,468 H-6 Paris, Brant County, 8,987 T-10 Parkhill, Middlesex County, 1,765 J-4 Parry Sound, Parry Sound District, 6,336 D-7 Pelham, Niagara Regional Municipality, 14,343 U-15 Pembroke, Renfrew County, 14,177 C-12 Penetanguishene, Simcoe County, 7,291 F-7 Perth, Lanark County, 5,996 F-14 Petarborough, Peterborough County, 69,535 G-10
Osnabruck, Stormont, Dundas and Glengarry Counties, 4,787 E-16 Ottawa, Ottawa Division, 323,340 D-15 Owen Sound, Grey County, 21,390 F-6 Paisley, Bruce County, 1,106 G-5 Palmerston, Grey County, 2,468 H-6 Paris, Brant County, 8,987 T-10 Parkhill, Middlesex County, 1,765 J-4 Parry Sound, Parry Sound District, 6,336 D-7 Pelham, Niagara Regional Municipality, 14,343 U-15 Pembroke, Renfrew County, 14,177 C-12 Penetanguishene, Simcoe County, 7,291 F-7 Perth, Lanark County, 5,996 F-14 Petawawa, Renfrew County, 6,540 C-12 Peterborough, Peterborough County, 69,535 G-10 Petrolia, Lambing County, 4,908 K-3
Osnabruck, Stormont, Dundas and Glengarry Counties, 4,787 Ottawa, Ottawa Division, 323,340 D-15 Owen Sound, Grey County, 21,390 F-6 Paisley, Bruce County, 1,106 G-5 Palmerston, Grey County, 2,468 H-6 Paris, Brant County, 8,987 T-10 Parkhill, Middlesex County, 1,765 J-4 Parry Sound, Parry Sound District, 6,336 D-7 Pelham, Niagara Regional Municipality, 14,343 U-15 Pembroke, Renfrew County, 14,177 Penetanguishene, Simcoe County, 7,291 F-7 Perth, Lanark County, 5,996 F-14 Petawawa, Renfrew County, 6,540 C-12 Peterborough, Peterborough County, 69,535 G-10 Petrolia, Lambton County, 4,908 K-3 Pickering, Durham Regional Municipality, 78,989 P-16
Osnabruck, Stormont, Dundas and Glengarry Counties, 4,787 E-16 Ottawa, Ottawa Division, 323,340 D-15 Owen Sound, Grey County, 21,390 F-6 Paisley, Bruce County, 1,106 G-5 Palmerston, Grey County, 2,468 H-6 Paris, Brant County, 8,987 T-10 Parkhill, Middlesex County, 1,765 J-4 Parry Sound, Parry Sound District, 6,336 D-7 Pelham, Niagara Regional Municipality, 14,343 U-15 Pembroke, Renfrew County, 14,177 C-12 Penetanguishene, Simcoe County, 7,291 F-7 Perth, Lanark County, 5,996 F-14 Petarborough, Peterborough County, 69,535 G-10
Osnabruck, Stormont, Dundas and Glengarry Counties, 4,787 E-16 Ottawa, Ottawa Division, 323,340 D-15 Owen Sound, Grey County, 21,390 F-6 Paisley, Bruce County, 1,106 G-5 Palmerston, Grey County, 2,468 H-6 Paris, Brant County, 8,987 T-10 Parkhill, Middlesex County, 1,765 J-4 Parry Sound District, 6,336 D-7 Pelham, Niagara Regional Municipality, 14,343 U-15 Pembroke, Renfrew County, 14,177 C-12 Peretanguishene, Simcoe County, 7,291 F-7 Perth, Lanark County, 5,996 F-14 Petawawa, Renfrew County, 6,540 C-12 Peterborough, Peterborough County, 69,535 G-10 Petrolla, Lambton County, 4,908 K-3 Pickering, Durham Regional Municipality, 78,989 P-16 Picton, Prince Edward Division, 4,673 H-12
Osnabruck, Stormont, Dundas and Glengarry Counties, 4,787 Glengarry Counties, 4,787 Ottawa, Ottawa Division, 323,340 D-15 Owen Sound, Grey County, 21,390 F-6 Paisley, Bruce County, 1,106 G-5 Palmerston, Grey County, 2,468 H-6 Paris, Brant County, 8,987 T-10 Parkhill, Middlesex County, 1,765 J-4 Parry Sound, Parry Sound District, 6,336 D-7 Pelharn, Miagara Regional Municipality, 14,343 U-15 Pembroke, Renfrew County, 14,177 C-12 Penetanguishene, Simcoe County, 7,291 F-7 Perth, Lanark County, 5,996 F-14 Petawawa, Renfrew County, 6,540 C-12 Peterborough, Peterborough County, 69,535 G-10 Petrolia, Lambton County, 4,908 K-3 Pickering, Durham Regional Municipality, 78,989 P-16 Picton, Prince Edward Division, 4,673 H-12 Point Edward, Lambton County, 2,257 J-3
Osnabruck, Stormont, Dundas and Glengarry Counties, 4,787 Glengarry Counties, 4,787 Ottawa, Ottawa Division, 323,340 D-15 Owen Sound, Grey County, 21,390 F-6 Paisley, Bruce County, 1,106 G-5 Palmerston, Grey County, 2,468 H-6 Paris, Brant County, 8,987 T-10 Parkhill, Middlesex County, 1,765 J-4 Parry Sound, Parry Sound District, 6,336 D-7 Pelham, Niagara Regional Municipality, 14,343 U-15 Pembroke, Renfrew County, 14,177 C-12 Penetanguishene, Simcoe County, 7,291 F-7 Perth, Lanark County, 5,996 F-14 Petawawa, Renfrew County, 6,540 C-12 Peterborough, Peterborough County, 69,535 G-10 Petrolia, Lambton County, 4,908 K-3 Pickering, Durham Regional Municipality, 78,989 P-16 Picton, Prince Edward Division, 4,673 H-12 Point Edward, Lambton County, 2,257 J-3 Port Burwell, Elgin County, 1,023 K-6
Osnabruck, Stormont, Dundas and Glengarry Counties, 4,787 Glengarry Counties, 4,787 Ottawa, Ottawa Division, 323,340 D-15 Owen Sound, Grey County, 21,390 F-6 Paisley, Bruce County, 1,106 G-5 Palmerston, Grey County, 2,468 H-6 Paris, Brant County, 8,987 T-10 Parkhill, Middlesex County, 1,765 J-4 Parry Sound, Parry Sound District, 6,336 D-7 Pelham, Niagara Regional Municipality, 14,343 U-15 Pembroke, Renfrew County, 14,177 C-12 Penetanguishene, Simcoe County, 7,291 F-7 Perth, Lanark County, 5,996 F-14 Petawawa, Renfrew County, 6,540 C-12 Peterborough, Peterborough County, 69,535 G-10 Petrolla, Lambton County, 4,908 K-3 Pickering, Durham Regional Municipality, 78,989 P-16 Picton, Prince Edward Division, 4,673 H-12 Point Edward, Lambton County, 1,023 K-6 Port Colborne, Niagara
Osnabruck, Stormont, Dundas and Glengarry Counties, 4,787 E-16 Ottawa, Ottawa Division, 323,340 D-15 Owen Sound, Grey County, 21,390 F-6 Paisley, Bruce County, 1,106 G-5 Palmerston, Grey County, 2,468 H-6 Paris, Brant County, 8,987 T-10 Parkhill, Middlesex County, 1,765 J-4 Parry Sound, Parry Sound District, 6,336 D-7 Pelham, Niagara Regional Municipality, 14,343 U-15 Pembroke, Renfrew County, 14,177 C-12 Penetanguishene, Simcoe County, 7,291 F-7 Perth, Lanark County, 5,996 F-14 Petawawa, Renfrew County, 6,540 C-12 Peterborough, Peterborough County, 69,535 G-10 Petrolia, Lambton County, 4,908 K-3 Pickering, Durham Regional Municipality, 78,989 P-16 Picton, Prince Edward Division, 4,673 H-12 Point Edward, Lambton County, 1,023 K-6 Port Colborne, Niagara Regional Municipality, 18,451 K-8
Osnabruck, Stormont, Dundas and Glengarry Counties, 4,787 Glengarry Counties, 4,787 Ottawa, Ottawa Division, 323,340 D-15 Owen Sound, Grey County, 21,390 F-6 Paisley, Bruce County, 1,106 G-5 Palmerston, Grey County, 2,468 H-6 Paris, Brant County, 8,987 T-10 Parkhill, Middlesex County, 1,765 J-4 Parry Sound, Parry Sound District, 6,336 D-7 Pelham, Niagara Regional Municipality, 14,343 U-15 Pembroke, Renfrew County, 14,177 C-12 Penetanguishene, Simcoe County, 7,291 F-7 Perth, Lanark County, 5,996 F-14 Petawawa, Renfrew County, 6,540 C-12 Peterborough, Peterborough County, 69,535 G-10 Petrolia, Lambton County, 4,908 K-3 Pickering, Durham Regional Municipality, 78,989 P-16 Picton, Prince Edward Division, 4,673 H-12 Point Edward, Lambton County, 2,257 J-3 Port Burwell, Elgin County, 1,023 K-6 Port Colborne, Niagara Regional Municipality, 18,451 K-8 Port Dover, Norfolk County, 5,398 K-7
Osnabruck, Stormont, Dundas and Glengarry Counties, 4,787 Glengarry Counties, 4,787 Ottawa, Ottawa Division, 323,340 D-15 Owen Sound, Grey County, 21,390 F-6 Paisley, Bruce County, 1,106 G-5 Palmerston, Grey County, 2,468 H-6 Paris, Brant County, 8,987 T-10 Parkhill, Middlesex County, 1,765 J-4 Parry Sound, Parry Sound District, 6,336 D-7 Pelham, Miagara Regional Municipality, 14,343 U-15 Pembroke, Renfrew County, 14,177 C-12 Penetanguishene, Simcoe County, 7,291 F-7 Perth, Lanark County, 5,996 F-14 Petawawa, Renfrew County, 6,540 C-12 Peterborough, Peterborough County, 69,535 G-10 Petrolia, Lambton County, 4,908 K-3 Pickering, Durham Regional Municipality, 78,989 P-16 Picton, Prince Edward Division, 4,673 Port Burwell, Elgin County, 1,023 R-6 Port Colborne, Miagara Regional Municipality, 1,023 R-7 Port Burwell, Elgin County, 5,398 K-7 Port Elgin, Bruce County, 7,041 G-5
Osnabruck, Stormont, Dundas and Glengarry Counties, 4,787 Ottawa, Ottawa Division, 323,340 D-15 Owen Sound, Grey County, 21,390 F-6 Paisley, Bruce County, 1,106 G-5 Palmerston, Grey County, 2,468 H-6 Paris, Brant County, 8,987 T-10 Parkhill, Middlesex County, 1,765 J-4 Parry Sound, Parry Sound District, 6,336 D-7 Pelham, Niagara Regional Municipality, 14,343 U-15 Pembroke, Renfrew County, 14,177 C-12 Penetanguishene, Simcoe County, 7,291 F-7 Perth, Lanark County, 5,996 F-14 Petawawa, Renfrew County, 6,540 C-12 Peterborough, Peterborough County, 69,535 G-10 Petrolla, Lambton County, 4,908 K-3 Pickering, Durham Regional Municipality, 78,989 P-16 Picton, Prince Edward Division, 4,673 H-12 Point Edward, Lambton County, 1,023 F-6 Port Burwell, Elgin County, 1,023 K-6 Port Colborne, Niagara Regional Municipality, 18,451 K-8 Port Dover, Norfolk County, 5,998 K-7 Port Elgin, Bruce County, 7,041 G-5 Port Hope, Northumberland County, 11,698 H-10
Osnabruck, Stormont, Dundas and Glengarry Counties, 4,787 E-16 Ottawa, Ottawa Division, 323,340 D-15 Owen Sound, Grey County, 21,390 F-6 Paisley, Bruce County, 1,106 G-5 Palmerston, Grey County, 2,468 H-6 Paris, Brant County, 8,987 T-10 Parkhill, Middlesex County, 1,765 J-4 Parry Sound, Parry Sound District, 6,336 D-7 Pelham, Niagara Regional Municipality, 14,343 U-15 Pembroke, Renfrew County, 14,177 C-12 Penetanguishene, Simcoe County, 7,291 F-7 Perth, Lanark County, 5,996 F-14 Petawawa, Renfrew County, 6,540 C-12 Peterborough, Peterborough County, 69,535 G-10 Petrolia, Lambton County, 4,908 K-3 Pickering, Durham Regional Municipality, 78,989 P-16 Picton, Prince Edward Division, 4,673 H-12 Point Edward, Lambton County, 1,023 K-6 Port Colborne, Niagara Regional Municipality, 18,451 K-8 Port Dover, Norfolk County, 5,398 K-7 Port Elgin, Bruce County, 7,041 G-5 Port Hope, Norfolk County, 1,698 H-10 Port McNicoll, Simcoe County, 1,688 H-7 Port Elgin, Simcoe County, 1,688 H-10 Port McNicoll, Simcoe County, 1,688 H-10 Port McNicoll, Simcoe County, 1,688 H-10 Port McNicoll, Simcoe County, 1,688 F-7
Osnabruck, Stormont, Dundas and Glengarry Counties, 4,787 Glengarry Counties, 4,787 Ottawa, Ottawa Division, 323,340 D-15 Owen Sound, Grey County, 21,390 F-6 Paisley, Bruce County, 1,106 G-5 Palmerston, Grey County, 2,468 H-6 Paris, Brant County, 8,987 T-10 Parkhill, Middlesex County, 1,765 J-4 Parry Sound, Parry Sound District, 6,336 D-7 Pelham, Niagara Regional Municipality, 14,343 U-15 Pembroke, Renfrew County, 14,177 C-12 Penetanguishene, Simcoe County, 7,291 F-7 Perth, Lanark County, 5,996 F-14 Petawawa, Renfrew County, 6,540 C-12 Peterborough, Peterborough County, 69,535 G-10 Petrolla, Lambton County, 4,908 K-3 Pickering, Durham Regional Municipality, 78,989 P-16 Picton, Prince Edward Division, 4,673 H-12 Point Edward, Lambton County, 1,023 K-6 Port Colborne, Niagara Regional Municipality, 18,451 S-7 Port Blgin, Bruce County, 7,041 G-5 Port Hope, Northumberland County, 1,698 H-10 Port McNicoll, Simcoe County, 4,880 F-7 Port Perry, Durham Regional Municipality, 6,019 N-16
Osnabruck, Stormont, Dundas and Glengarry Counties, 4,787 Glengarry Counties, 4,787 Ottawa, Ottawa Division, 323,340 D-15 Owen Sound, Grey County, 21,390 F-6 Paisley, Bruce County, 1,106 G-5 Palmerston, Grey County, 2,468 H-6 Paris, Brant County, 8,987 T-10 Parkhill, Middlesex County, 1,765 J-4 Parry Sound, Parry Sound District, 6,336 D-7 Pelham, Niagara Regional Municipality, 14,343 U-15 Pembroke, Renfrew County, 14,177 C-12 Penetanguishene, Simcoe County, 7,291 F-7 Perth, Lanark County, 5,996 F-14 Petawawa, Renfrew County, 6,540 C-12 Peterborough, Peterborough County, 69,535 G-10 Petrolla, Lambton County, 4,908 K-3 Pickering, Durham Regional Municipality, 78,989 P-16 Picton, Prince Edward Division, 4,673 H-12 Point Edward, Lambton County, 1,023 K-6 Port Colborne, Niagara Regional Municipality, 18,451 Fort Borver, Norfolk County, 1,023 K-6 Port Dover, Norfolk County, 5,398 K-7 Port Elgin, Bruce County, 7,041 G-5 Port Hope, Northumberland County, 1,698 H-10 Port McNicoll, Simcoe County, 4,880 F-7 Port Perry, Durham Regional Municipality, 6,019 N-16 Port Perry, Durham Regional Municipality, 6,019 N-16 Port Stalley, Finia County, 2,485
Osnabruck, Stormont, Dundas and Glengarry Counties, 4,787 Glengarry Counties, 4,787 Ottawa, Ottawa Division, 323,340 D-15 Owen Sound, Grey County, 21,390 F-6 Paisley, Bruce County, 1,106 G-5 Palmerston, Grey County, 2,468 H-6 Paris, Brant County, 8,987 T-10 Parkhill, Middlesex County, 1,765 J-4 Parry Sound, Parry Sound District, 6,336 D-7 Pelham, Niagara Regional Municipality, 14,343 U-15 Pembroke, Renfrew County, 14,177 C-12 Penetanguishene, Simcoe County, 7,291 F-7 Perth, Lanark County, 5,996 F-14 Petawawa, Renfrew County, 6,540 C-12 Peterborough, Peterborough County, 69,535 G-10 Petrolla, Lambton County, 4,908 K-3 Pickering, Durham Regional Municipality, 78,989 P-16 Picton, Prince Edward Division, 4,673 H-12 Point Edward, Lambton County, 1,023 K-6 Port Colborne, Niagara Regional Municipality, 18,451 Fort Burwell, Elgin County, 1,023 K-7 Port Elgin, Bruce County, 7,041 G-5 Port Hope, Norfolk County, 4,880 F-7 Port Perry, Durham Regional Municipality, 6,019 N-16 Port Stanley, Elgin County, 2,499 F-7 Powassan, Parry Sound District, 1,125 C-8
Osnabruck, Stormont, Dundas and Glengarry Counties, 4,787 Glengarry Counties, 4,787 Ottawa, Ottawa Division, 323,340 D-15 Owen Sound, Grey County, 21,390 F-6 Paisley, Bruce County, 1,106 G-5 Palmerston, Grey County, 2,468 H-6 Paris, Brant County, 8,987 T-10 Parkhill, Middlesex County, 1,765 J-4 Parry Sound, Parry Sound District, 6,336 D-7 Pelham, Niagara Regional Municipality, 14,343 U-15 Pembroke, Renfrew County, 14,177 C-12 Penetanguishene, Simcoe County, 7,291 F-7 Perth, Lanark County, 5,996 F-14 Petawawa, Renfrew County, 6,540 C-12 Peterborough, Peterborough County, 69,535 G-10 Petrolla, Lambton County, 4,908 K-3 Pickering, Durham Regional Municipality, 78,989 P-16 Picton, Prince Edward Division, 4,673 H-12 Point Edward, Lambton County, 1,023 K-6 Port Colborne, Niagara Regional Municipality, 18,451 S-7 Port Blgin, Bruce County, 7,041 G-5 Port Hope, Northumberland County, 1,698 H-10 Port McNicoll, Simcoe County, 4,880 F-7 Port Perry, Durham Regional Municipality, 6,019 N-16
Osnabruck, Stormont, Dundas and Glengarry Counties, 4,787 E-16 Ottawa, Ottawa Division, 323,340 D-15 Owen Sound, Grey County, 21,390 F-6 Paisley, Bruce County, 1,106 G-5 Palmerston, Grey County, 2,468 H-6 Paris, Brant County, 8,987 T-10 Parkhill, Middlesex County, 1,765 J-4 Parry Sound, Parry Sound District, 6,336 D-7 Pelham, Niagara Regional Municipality, 14,343 U-15 Pembroke, Renfrew County, 14,177 C-12 Penetanguishene, Simcoe County, 7,291 F-7 Perth, Lanark County, 5,996 F-14 Petawawa, Renfrew County, 6,540 C-12 Peterborough, Peterborough County, 69,535 G-10 Petrolia, Lambton County, 4,908 K-3 Pickering, Durham Regional Municipality, 78,989 P-16 Picton, Prince Edward Division, 4,673 H-12 Point Edward, Lambton County, 2,257 J-3 Port Burwell, Elgin County, 1,023 K-6 Port Colborne, Niagara Regional Municipality, 18,451 K-8 Port Dover, Norfolk County, 5,398 K-7 Port Elgin, Bruce County, 7,041 G-5 Port Hope, Northumberland County, 11,698 H-10 Port McNicoll, Simcoe County, 4,880 F-7 Port Perry, Durham Regional Municipality, 6,019 N-16 Port Stanley, Elgin County, 2,499 K-5 Powassan, Parry Sound District, 1,125 C-8 Prescott, Leeds and Grenville Counties, 4,480 F-15
Osnabruck, Stormont, Dundas and Glengarry Counties, 4,787 E-16 Ottawa, Ottawa Division, 323,340 D-15 Owen Sound, Grey County, 21,390 F-6 Paisley, Bruce County, 1,106 G-5 Palmerston, Grey County, 2,468 H-6 Paris, Brant County, 8,987 T-10 Parkhill, Middlesex County, 1,765 J-4 Parry Sound, Parry Sound District, 6,336 D-7 Pelham, Niagara Regional Municipality, 14,343 U-15 Pembroke, Renfrew County, 14,177 C-12 Penetanguishene, Simcoe County, 7,291 F-7 Perth, Lanark County, 5,996 F-14 Petawawa, Renfrew County, 6,540 C-12 Peterborough, Peterborough County, 69,535 G-10 Petrolla, Lambton County, 4,908 K-3 Pickering, Durham Regional Municipality, 78,989 P-16 Picton, Prince Edward Division, 4,673 H-12 Point Edward, Lambton County, 2,257 J-3 Port Burwell, Elgin County, 1,023 K-6 Port Colborne, Miagara Regional Municipality, 18,451 K-8 Port Dover, Norfolk County, 5,398 K-7 Port Elgin, Bruce County, 7,041 G-5 Port Hope, Northumberland County, 11,698 H-10 Port McNicoll, Simcoe County, 4,880 F-7 Port Perry, Durham Regional Municipality, 6,019 N-16 Port Stanley, Elgin County, 2,499 K-5 Powassan, Parry Sound District, 1,125 C-8 Prescott, Leeds and Grenville Counties, 4,480 F-15 Rainy River, Rainy River District, 1,008 T-1
Osnabruck, Stormont, Dundas and Glengarry Counties, 4,787 E-16 Ottawa, Ottawa Division, 323,340 D-15 Owen Sound, Grey County, 21,390 F-6 Paisley, Bruce County, 1,106 G-5 Palmerston, Grey County, 2,468 H-6 Paris, Brant County, 8,987 T-10 Parkhill, Middlesex County, 1,765 J-4 Parry Sound, Parry Sound District, 6,336 D-7 Pelham, Niagara Regional Municipality, 14,343 U-15 Pembroke, Renfrew County, 14,177 C-12 Penetanguishene, Simcoe County, 7,291 F-7 Perth, Lanark County, 5,996 F-14 Petawawa, Renfrew County, 6,540 C-12 Peterborough, Peterborough County, 69,535 G-10 Petrolla, Lambton County, 4,908 K-3 Pickering, Durham Regional Municipality, 78,989 P-16 Picton, Prince Edward Division, 4,673 H-12 Point Edward, Lambton County, 2,257 J-3 Port Burwell, Elgin County, 1,023 K-6 Port Colborne, Miagara Regional Municipality, 18,451 K-8 Port Dover, Norfolk County, 5,398 K-7 Port Elgin, Bruce County, 7,041 G-5 Port Hope, Northumberland County, 11,698 H-10 Port McNicoll, Simcoe County, 4,880 F-7 Port Perry, Durham Regional Municipality, 6,019 N-16 Port Stanley, Elgin County, 2,499 K-5 Powassan, Parry Sound District, 1,125 C-8 Prescott, Leeds and Grenville Counties, 4,480 F-15 Rainy River, Rainy River District, 1,008 T-1
Osnabruck, Stormont, Dundas and Glengarry Counties, 4,787 E-16 Ottawa, Ottawa Division, 323,340 D-15 Owen Sound, Grey County, 21,390 F-6 Paisley, Bruce County, 1,106 G-5 Palmerston, Grey County, 2,468 H-6 Paris, Brant County, 8,987 T-10 Parkhill, Middlesex County, 1,765 J-4 Parry Sound, Parry Sound District, 6,336 D-7 Pelham, Niagara Regional Municipality, 14,343 U-15 Pembroke, Renfrew County, 14,177 C-12 Penetanguishene, Simcoe County, 7,291 F-7 Perth, Lanark County, 5,996 F-14 Petawawa, Renfrew County, 6,540 C-12 Peterborough, Peterborough County, 69,535 G-10 Petrolla, Lambton County, 4,908 K-3 Pickering, Durham Regional Municipality, 78,989 P-16 Picton, Prince Edward Division, 4,673 H-12 Point Edward, Lambton County, 2,257 J-3 Port Burvell, Elgin County, 1,023 K-6 Port Colborne, Niagara Regional Municipality, 18,451 K-8 Port Dover, Norfolk County, 5,398 K-7 Port Elgin, Bruce County, 7,041 G-5 Port Hope, Northumberland County, 11,698 H-10 Port McNicoll, Simcoe County, 4,880 F-7 Port Perry, Durham Regional Municipality, 6,019 N-16 Port Stanley, Elgin County, 2,499 K-5 Powassan, Parry Sound District, 1,125 C-8 Prescott, Leeds and Grenville Counties, 4,480 F-15 Rainy River, Rainy River District, 1,008 T-1 Rayside-Balfour, Sudbury District, 1,008 F-2
Osnabruck, Stormont, Dundas and Glengarry Counties, 4,787 Cltawa, Ottawa, Otta
Osnabruck, Stormont, Dundas and Glengarry Counties, 4,787 Glengarry Counties, 4,787 Ottawa, Ottawa Division, 323,340 D-15 Owen Sound, Grey County, 21,390 F-6 Paisley, Bruce County, 1,106 G-5 Palmerston, Grey County, 2,468 H-6 Paris, Brant County, 8,987 T-10 Parkhill, Middlesex County, 1,765 J-4 Parry Sound, Parry Sound District, 6,336 D-7 Pelham, Miagara Regional Municipality, 14,343 U-15 Pembroke, Renfrew County, 14,177 C-12 Penetanguishene, Simcoe County, 7,291 F-7 Perth, Lanark County, 5,996 F-14 Petawawa, Renfrew County, 6,540 C-12 Peterborough, Peterborough County, 69,535 G-10 Petrolla, Lambton County, 4,908 K-3 Pickering, Durham Regional Municipality, 78,989 P-16 Picton, Prince Edward Division, 4,673 H-12 Point Edward, Lambton County, 1,023 Port Burwell, Elgin County, 1,023 R-6 Port Colborne, Miagara Regional Municipality, 18,451 R-8 Port Dover, Norfolk County, 5,398 K-7 Port Elgin, Bruce County, 7,041 G-5 Port Hope, Northumberland County, 11,698 H-10 Port McNicoll, Simcoe County, 4,880 F-7 Port Perry, Durham Regional Municipality, 6,019 N-16 Port Stanley, Elgin County, 2,499 K-5 Powassan, Parry Sound District, 1,125 C-8 Prescott, Leeds and Grenville Counties, 4,480 F-15 Rainy River, Rainy River District, 1,008 R-18 Richmond Hill, York
Osnabruck, Stormont, Dundas and Glengarry Counties, 4,787 E-16 Ottawa, Ottawa Division, 323,340 D-15 Owen Sound, Grey County, 21,390 F-6 Paisley, Bruce County, 1,106 G-5 Palmerston, Grey County, 2,468 H-6 Paris, Brant County, 8,987 T-10 Parkhill, Middlesex County, 1,765 J-4 Parry Sound, Parry Sound District, 6,336 D-7 Pelham, Niagara Regional Municipality, 14,343 U-15 Pembroke, Renfrew County, 14,177 C-12 Penetanguishene, Simcoe County, 7,291 F-7 Perth, Lanark County, 5,996 F-14 Petawawa, Renfrew County, 6,540 C-12 Peterborough, Peterborough County, 69,535 G-10 Petrolla, Lambton County, 4,908 K-3 Pickering, Durham Regional Municipality, 78,989 P-16 Picton, Prince Edward Division, 4,673 H-12 Point Edward, Lambton County, 1,023 K-6 Port Colborne, Niagara Regional Municipality, 18,451 K-8 Port Dover, Norfolk County, 7,041 G-5 Port Hope, Northumberland County, 1,698 H-10 Port McNicoll, Simcoe County, 4,880 F-7 Port Perry, Durham Regional Municipality, 6,019 N-16 Port Stanley, Eigin County, 2,499 K-5 Powassan, Parry Sound District, 1,125 C-8 Prescott, Leeds and Grenville Counties, 4,480 F-15 Rainy River, Rainy River District, 1,008 T-1 Rayside-Balfour, Sudbury District, 1,008 T-1
Osnabruck, Stormont, Dundas and Glengarry Counties, 4,787 Ottawa, Ottawa Division, 323,340 D-15 Owen Sound, Grey County, 21,390 F-6 Paisley, Bruce County, 1,106 G-5 Palmerston, Grey County, 2,468 H-6 Paris, Brant County, 8,987 T-10 Parkhill, Middlesex County, 1,765 J-4 Parry Sound, Parry Sound District, 6,336 D-7 Pelham, Niagara Regional Municipality, 14,343 U-15 Pembroke, Renfrew County, 14,177 C-12 Penetanguishene, Simcoe County, 7,291 F-7 Perth, Lanark County, 5,996 F-14 Petawawa, Renfrew County, 6,540 C-12 Peterborough, Peterborough County, 69,535 G-10 Petrolla, Lambton County, 4,908 K-3 Pickering, Durham Regional Municipality, 78,989 P-16 Picton, Prince Edward Division, 4,673 H-12 Point Edward, Lambton County, 1,023 K-6 Port Colborne, Niagara Regional Municipality, 18,451 Port Burwell, Elgin County, 1,023 K-6 Port Colborne, Niagara Regional Municipality, 18,451 S-7 Port Hope, Northumberland County, 1,1698 H-10 Port McNicoll, Simcoe County, 4,880 F-7 Port Perry, Durham Regional Municipality, 6,019 N-16 Port Stanley, Elgin County, 2,499 K-5 Powassan, Parry Sound District, 1,125 C-8 Powassan, Parry Sound District, 1,125 Rescott, Leeds and Grenville Counties, 4,480 F-15 Rainy River, Rainy River District, 1,008 T-1 Rayside-Balfour, Sudbury District, 1,008 Regional Municipality, 101,725 Reflectown, Chatham-Kent Division, 3,454 L-4
Osnabruck, Stormont, Dundas and Glengarry Counties, 4,787 Glengarry Counties, 4,787 Ottawa, Ottawa Division, 323,340 D-15 Owen Sound, Grey County, 21,390 F-6 Paisley, Bruce County, 1,106 G-5 Palmerston, Grey County, 2,468 H-6 Paris, Brant County, 8,987 T-10 Parkhill, Middlesex County, 1,765 J-4 Parry Sound, Parry Sound District, 6,336 D-7 Pelham, Miagara Regional Municipality, 14,343 U-15 Pembroke, Renfrew County, 14,177 C-12 Penetanguishene, Simcoe County, 7,291 F-7 Perth, Lanark County, 5,996 F-14 Petawawa, Renfrew County, 6,540 C-12 Peterborough, Peterborough County, 69,535 G-10 Petrolla, Lambton County, 4,908 K-3 Pickering, Durham Regional Municipality, 78,989 P-16 Picton, Prince Edward Division, 4,673 H-12 Point Edward, Lambton County, 1,023 Port Burwell, Elgin County, 1,023 F-6 Port Colborne, Miagara Regional Municipality, 18,451 R-8 Port Dover, Norfolk County, 5,398 K-7 Port Elgin, Bruce County, 7,041 G-5 Port Hope, Northumberland County, 11,698 H-10 Port McNicoll, Simcoe County, 4,880 F-7 Port Perry, Durham Regional Municipality, 6,019 N-16 Port Stanley, Elgin County, 2,499 K-5 Powassan, Parry Sound District, 1,125 C-8 Prescott, Leeds and Grenville Counties, 4,480 F-15 Rainy River, Rainy River District, 1,008 R-18 Rainy River, Rainy River District, 1,008 R-18 Regional Municipality, 101,725 Reflack, Kenora District, 2,277 R-2 Renfrew, Renfrew County, 8,125 D-13 Richmond Hill, York Regional Municipality, 101,725 D-15
Osnabruck, Stormont, Dundas and Glengarry Counties, 4,787 Ottawa, Ottawa Division, 323,340 D-15 Owen Sound, Grey County, 21,390 F-6 Paisley, Bruce County, 1,106 G-5 Palmerston, Grey County, 2,468 H-6 Paris, Brant County, 8,987 T-10 Parkhill, Middlesex County, 1,765 J-4 Parry Sound, Parry Sound District, 6,336 D-7 Pelham, Niagara Regional Municipality, 14,343 U-15 Pembroke, Renfrew County, 14,177 C-12 Penetanguishene, Simcoe County, 7,291 F-7 Perth, Lanark County, 5,996 F-14 Petawawa, Renfrew County, 6,540 C-12 Peterborough, Peterborough County, 69,535 G-10 Petrolla, Lambton County, 4,908 K-3 Pickering, Durham Regional Municipality, 78,989 P-16 Picton, Prince Edward Division, 4,673 H-12 Point Edward, Lambton County, 1,023 K-6 Port Colborne, Niagara Regional Municipality, 18,451 Port Burwell, Elgin County, 1,023 K-6 Port Colborne, Niagara Regional Municipality, 18,451 S-7 Port Hope, Northumberland County, 1,1698 H-10 Port McNicoll, Simcoe County, 4,880 F-7 Port Perry, Durham Regional Municipality, 6,019 N-16 Port Stanley, Elgin County, 2,499 K-5 Powassan, Parry Sound District, 1,125 C-8 Powassan, Parry Sound District, 1,125 Rescott, Leeds and Grenville Counties, 4,480 F-15 Rainy River, Rainy River District, 1,008 T-1 Rayside-Balfour, Sudbury District, 1,008 Regional Municipality, 101,725 Reflectown, Chatham-Kent Division, 3,454 L-4

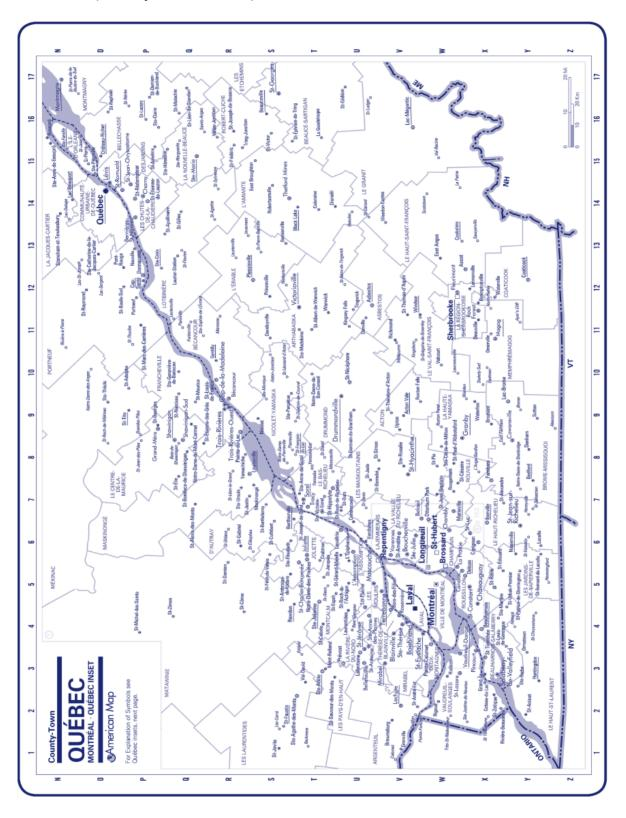
D. J. C. Fr. J. C. C. J. J. C.	
Rodney, Elgin County, 1,165	K-4
Rodney, Elgin County, 1,165 Russell, Prescott and Russell Counties, 3,648	E-15
Saint Catharines Nianara	
Regional Municipality, 130,926 Saint Clair Beach, Essex County, 3,705 Saint George, Brant County, 1,901	J-8
Saint Clair Beach, Essex County, 3,705	L-2
Saint George, Brant County, 1,901	T-11
Saint Jacobs. Waterion	
Regional Municipality, 1,171	.R-10
Saint Marys, Perth Regional Municipality, 5,952	J-5
Saint Thomas, Elgin County, 32,275	K-5
Sarnia, Lambton County, 72,738 Sault Sainte Marie, Algoma District, 80,054	J-3
Sault Sainte Marie, Algoma District, 80,054	U-6
Schreiber Thurder Ray District 1 189	1-4
Seaforth, Huror County, 2,302 Shelburne, Dufferin County, 2,132	1-5
Shelburne, Dufferin County, 2,132	H-7
Simena Morfolk County 15 380	K-7
Sioux Lookout, Kenora District, 3,469	S-2
Sioux Lookout, Kenora District, 3,469 Smiths Falls, Lenark County, 9,131 Smithville, Niagara Regional Municipality, 2,951	E-14
Smithville, Niagara Regional Municipality, 2,951	J-8
Smooth Rock Falls, Cochrane District, 1,982 South River, Parry Sound District, 1,098	S-7
South River, Parry Sound District, 1,098	C-8
Southampton. Bruce County, 3.151	G-5
Stayner, Simcoe County, 3,598	G-7
Stirling, Hastines County, 2,173	.G-11
Stirling, Hastings County, 2,173Stoney Creek, Hamilton Division, 54,318	T-13
Stoney Point, Fasex County, 1,104	1 -2
Stoney Point, Essex County, 1,104 Stratford, Perth Regional Municipality, 28,987 Strathroy, Middlesex County, 11,852 Sturgeon Falls, Nipissing District, 6,162	-1-5
Strathrov Middlesex County 11 852	K-4
Sturnann Falle Minissina District 6 162	B-7
Sudbury, Sudbery District, 92,059	B-6
Sundridge Party Cound District 1 010	C-9
Sundridge, Parry Sound District, 1,019 Sutton, York Regional Municipality, 5,639 Tavistock, Pertl: Regional Municipality, 2,420	G-9
Tavistock Porth Popingal Municipality 9,430	0-0
Tavistock, Perti: Hegional Municipality, 2,420	
Tecumseh, Essex County, 12,828	L-2
Teeswater, Bruce County, 1,069 Terrace Bay, Thunder Bay District, 2,324	H-0
Terrace Bay, Insinger Bay District, 2,324	1-4
Thamesford, Oxford County, 1,736 Thessalon, Algoma District, 1,485	J-5
Thessalon, Algema District, 1,485	B-1
Thornbury Grev County 1 763	
Thombory, Grey County, 1,700	
Thornbury, Grey County, 1,763 Thorold, Niagara Regional Municipality, 17,883	T-15
Thorold, <i>Niagara Regional Municipality</i> , 17,883 Thunder Bay, <i>Taunder Bay District</i> , 113,662	T-15
Thunder Bay, Taunder Bay District, 113,662 Tilbury, Chatham-Kent Division, 4,448	T-3 L-3
Thunder Bay, Taunder Bay District, 113,662	T-3 L-3
Thunder Bay, Taunder Bay District, 113,662	T-3 L-3
Thunder Bay, Taunder Bay District, 113,662	T-3 L-3
Thunder Bay, Taunder Bay District, 113,662	T-3 L-3
Thunder Bay, Taunder Bay District, 113,662 Tillbury, Chatham-Kent Division, 4,448 Tillsonburg, Oxford County, 13,211 Timmins, Cochiane District, 47,499 Toronto, Toronto Division, 2,385,421 Tottenham, Simcoe County, 4,322 Trenton, Hastinus County, 17,179	T-3 K-6 T-7 I-8 0-13 .H-11
Thunder Bay, Taunder Bay District, 113,662 Tillbury, Chatham-Kent Division, 4,448 Tillsonburg, Oxford County, 13,211 Timmins, Cochiane District, 47,499 Toronto, Toronto Division, 2,385,421 Tottenham, Simcoe County, 4,322 Trenton, Hastinus County, 17,179	T-3 K-6 T-7 I-8 0-13 .H-11
Thunder Bay, Taunder Bay District, 113,662 Tillbury, Chatham-Kent Division, 4,448 Tillsonburg, Oxford County, 13,211 Timmins, Cochiane District, 47,499 Toronto, Toronto Division, 2,385,421 Tottenham, Simcoe County, 4,322 Trenton, Hastinus County, 17,179	T-3 K-6 T-7 I-8 0-13 .H-11
Thunder Bay, Taunder Bay District, 113,662 Tillbury, Chatham-Kent Division, 4,448 Tillsonburg, Oxford County, 13,211 Timmins, Cochiane District, 47,499 Toronto, Toronto Division, 2,385,421 Tottenham, Sincoe County, 4,322 Trenton, Hastings County, 17,179 Tweed, Hastings County, 1,572 Uxbridge, Durham Regional Municipality, 5,864 Valley East, Sudbury District, 23,537	T-3 K-6 T-7 I-8 .0-13 .H-11 .G-12 H-9
Thunder Bay, Taunder Bay District, 113,662 Tillbury, Chatham-Kent Division, 4,448 Tillsonburg, Oxford County, 13,211 Timmins, Cochiane District, 47,499 Toronto, Toronto Division, 2,385,421 Tottenham, Sincoe County, 4,322 Trenton, Hastings County, 17,179 Tweed, Hastings County, 1,572 Uxbridge, Durham Regional Municipality, 5,864 Valley East, Sudbury District, 23,537	T-3 K-6 T-7 I-8 .0-13 .H-11 .G-12 H-9
Thunder Bay, Taunder Bay District, 113,662 Tillbury, Chatham-Kent Division, 4,448 Tillsonburg, Oxiord County, 13,211 Timmins, Cochiane District, 47,499 Toronto, Toronto Division, 2,385,421 Tottenham, Sinicoe County, 4,322 Trenton, Hastings County, 17,179 Tweed, Hastings County, 1,572 Uxbridge, Durham Regional Municipality, 5,864 Valley East, Sudbury District, 23,537 Vanikleek Hill, Prescott and Russell Counties, 2,030	T-3 K-6 T-7 I-8 O-13 .H-11 .G-12 H-9 A-5
Thunder Bay, Taunder Bay District, 113,662 Tillbury, Chatham-Kent Division, 4,448 Tillsonburg, Oxford County, 13,211 Timmins, Cochiane District, 47,499 Toronto, Toronto Division, 2,385,421 Tottenham, Simcoe County, 4,322 Trenton, Hastings County, 17,179 Tweed, Hastings County, 1,572 Uxbridge, Durham Regional Municipality, 5,864 Valley East, Sudbury District, 23,537 Vanier, Ottawa Division, 17,247 Vankleek Hill, Piescott and Russell Counties, 2,030 Vauchan, York Regional Municipality, 132,549	T-3 K-6 T-7 I-8 O-13 .H-11 .G-12 H-9 A-5 .D-16
Thunder Bay, Taunder Bay District, 113,662 Tillbury, Chatham-Kent Division, 4,448 Tillsonburg, Oxford County, 13,211 Timmins, Cochiane District, 47,499 Toronto, Toronto Division, 2,385,421 Tottenham, Simcoe County, 4,322 Trenton, Hastings County, 17,179 Tweed, Hastings County, 1,572 Uxbridge, Durham Regional Municipality, 5,864 Valley East, Sudbury District, 23,537 Vanier, Ottawa Division, 17,247 Vankleek Hill, Prescott and Russell Counties, 2,030 Vaughan, York Regional Municipality, 132,549 Walden, Sudbury District, 10,292	T-3 K-6 T-7 I-8 O-13 .H-11 .G-12 A-5 .D-15 .D-16 .P-14
Thunder Bay, Taunder Bay District, 113,662 Tillbury, Chatham-Kent Division, 4,448 Tillsonburg, Oxford County, 13,211 Timmins, Cochiane District, 47,499 Toronto, Toronto Division, 2,385,421 Tottenham, Simcoe County, 4,322 Trenton, Hastings County, 17,179 Tweed, Hastings County, 1,572 Uxbridge, Durham Regional Municipality, 5,864 Valley East, Sudbury District, 23,537 Vanier, Ottawa Division, 17,247 Vankleek Hill, Prescott and Russell Counties, 2,030 Vaughan, York Regional Municipality, 132,549 Walden, Sudbury District, 10,292	T-3 K-6 T-7 I-8 O-13 .H-11 .G-12 A-5 .D-15 .D-16 .P-14
Thunder Bay, Taunder Bay District, 113,662 Tillbury, Chatham-Kent Division, 4,448 Tillsonburg, Oxford County, 13,211 Timmins, Cochiane District, 47,499 Toronto, Toronto Division, 2,385,421 Tottenham, Sincoe County, 4,322 Trenton, Hastings County, 17,179 Tweed, Hastings County, 1,572 Uxbridge, Durham Regional Municipality, 5,864 Valley East, Sudbury District, 23,537 Vanier, Ottawa Division, 17,247 Vankleek Hill, Prescott and Russell Counties, 2,030 Vaughan, York Regional Municipality, 132,549 Walden, Sudbury District, 10,292 Walkerton, Bruce County, 5,036 Wallaceburg, Caetham-Kent Division, 11,772	T-3 K-6 T-7 I-8 .O-13 .H-11 .G-12 A-5 .D-15 .D-16 .P-14 B-5 .K-3
Thunder Bay, Taunder Bay District, 113,662 Tillbury, Chatham-Kent Division, 4,448 Tillsonburg, Oxford County, 13,211 Timmins, Cochiane District, 47,499 Toronto, Toronto Division, 2,385,421 Tottenham, Sincoe County, 4,322 Trenton, Hastings County, 17,179 Tweed, Hastings County, 1,572 Uxbridge, Durham Regional Municipality, 5,864 Valley East, Sudbury District, 23,537 Vanier, Ottawa Division, 17,247 Vankleek Hill, Prescott and Russell Counties, 2,030 Vaughan, York Regional Municipality, 132,549 Walden, Sudbury District, 10,292 Walkerton, Bruce County, 5,036 Wallaceburg, Caetham-Kent Division, 11,772	T-3 K-6 T-7 I-8 .O-13 .H-11 .G-12 A-5 .D-15 .D-16 .P-14 B-5 .K-3
Thunder Bay, Taunder Bay District, 113,662 Tillbury, Chatham-Kent Division, 4,448 Tillsonburg, Oxford County, 13,211 Timmins, Cochiane District, 47,499 Toronto, Toronto Division, 2,385,421 Tottenham, Sincoe County, 4,322 Trenton, Hastings County, 17,179 Tweed, Hastings County, 1,572 Uxbridge, Durham Regional Municipality, 5,864 Valley East, Sudbury District, 23,537 Vanier, Ottawa Division, 17,247 Vankleek Hill, Prescott and Russell Counties, 2,030 Vaughan, York Regional Municipality, 132,549 Walden, Sudbury District, 10,292 Walkerton, Bruce County, 5,036 Wallaceburg, Caetham-Kent Division, 11,772	T-3 K-6 T-7 I-8 .O-13 .H-11 .G-12 A-5 .D-15 .D-16 .P-14 B-5 .K-3
Thunder Bay, Taunder Bay District, 113,662 Tillbury, Chatham-Kent Division, 4,448 Tillsonburg, Oxford County, 13,211 Timmins, Cochiane District, 47,499 Toronto, Toronto Division, 2,385,421 Tottenham, Simcoe County, 4,322 Trenton, Hastings County, 17,179 Tweed, Hastings County, 1,572 Uxbridge, Durham Regional Municipality, 5,864 Valley East, Sudbury District, 23,537 Vanier, Ottawa Division, 17,247 Vankleek Hill, Prescott and Russell Counties, 2,030 Vaughan, York Regional Municipality, 132,549 Walden, Sudbury District, 10,292 Walkerton, Bruce County, 5,036 Wallaceburg, Chatham-Kent Division, 11,772 Waterford, Noriolk County, 2,995 Waterford, Waterloo Regional Municipality, 77,949	T-3 K-6 I-8 I-8 I-8 I-9 A-5 A-5 A-5 B-16 B-5 K-7 K-7
Thunder Bay, Taunder Bay District, 113,662 Tillbury, Chatham-Kent Division, 4,448 Tillsonburg, Oxiord County, 13,211 Timmins, Cochiane District, 47,499 Toronto, Toronto Division, 2,385,421 Tottenham, Sincoe County, 4,322 Trenton, Hastings County, 17,179 Tweed, Hastings County, 1,572 Uxbridge, Durham Regional Municipality, 5,864 Valley East, Sudbury District, 23,537 Vanilee, Ottawa Division, 17,247 Vanikleek Hill, Prescott and Russell Counties, 2,030 Vaughan, York Regional Municipality, 132,549 Waldern, Sudbury District, 10,292 Walkerton, Bruce County, 5,036 Wallaceburg, Catham-Kent Division, 11,772 Waterloo, Waterloo Regional Municipality, 77,949 Watford, Lambion County, 1,660	T-3K-6T-7I-8 .O-13 .G-12A-5 .D-16 .P-14B-5K-3K-3
Thunder Bay, Taunder Bay District, 113,662 Tillbury, Chatham-Kent Division, 4,448 Tillsonburg, Oxford County, 13,211 Timmins, Cochiane District, 47,499 Toronto, Toronto Division, 2,385,421 Tottenham, Simcoe County, 4,322 Trenton, Hastings County, 17,179 Tweed, Hastings County, 1,572 Uxbridge, Durham Regional Municipality, 5,864 Valley East, Sudbury District, 23,537 Vanier, Ottawa Division, 17,247 Vankleek Hill, Prescott and Russell Counties, 2,030 Vaughan, York Regional Municipality, 132,549 Walden, Sudbury District, 10,292 Walkerton, Bruce County, 5,036 Wallaceburg, Chatham-Kent Division, 11,772 Waterford, Noriolk County, 2,995 Waterford, Vaterloo Regional Municipality, 77,949 Watford, Lambion County, 1,660 Wawa, Algoma District, 3,690 Welland, Niacara Regional Municipality, 48,411	T-3L-3K-6I-8O-13H-11G-12H-9A-5D-15D-16B-5K-7R-10J-4J-4J-45
Thunder Bay, Taunder Bay District, 113,662 Tillbury, Chatham-Kent Division, 4,448 Tillsonburg, Oxiord County, 13,211 Timmins, Cochiane District, 47,499 Toronto, Toronto Division, 2,385,421 Toronto, Toronto Division, 2,385,421 Tottenham, Sincoe County, 4,322 Trenton, Hastings County, 17,179 Tweed, Hastings County, 1,572 Uxbridge, Durham Regional Municipality, 5,864 Valley East, Sudbury District, 23,537 Vanier, Ottawa Division, 17,247 Vankleek Hill, Prescott and Russell Counties, 2,030 Vaughan, York Regional Municipality, 132,549 Walkerton, Bruce County, 5,036 Wallaceburg, Chatham-Kent Division, 11,772 Waterloo, Waterloo Regional Municipality, 77,949 Waterloo, Waterloo Regional Municipality, 77,949 Waterloo, Magara Regional Municipality, 48,411 Wellesley, Waterloo Regional Municipality, 48,411 Wellesley, Waterloo Regional Municipality, 48,411	T-3L-3L-3L-3L-3L-3L-3L-3L-1L-6L-1L-1L-1L-1L-1L-1L-1L-1L-1L-1L-1L-1L-1L-1L-1
Thunder Bay, Taunder Bay District, 113,662 Tillbury, Chatham-Kent Division, 4,448 Tillsonburg, Oxford County, 13,211 Timmins, Cochiane District, 47,499 Toronto, Toronth Division, 2,385,421 Tottenham, Simcoe County, 4,322 Trenton, Hastings County, 17,179 Tweed, Hastings County, 1,572 Uxbridge, Durham Regional Municipality, 5,864 Valley East, Sudbury District, 23,537 Vanier, Ottawa Division, 17,247 Vankleek Hill, Piescott and Russell Counties, 2,030 Vaughan, York Regional Municipality, 132,549 Walden, Sudbury District, 10,292 Walkerton, Bruce County, 5,036 Wallaceburg, Caatham-Kent Division, 11,772 Waterford, Noriolk County, 2,995 Waterloo, Waterloo Regional Municipality, 77,949 Watford, Lambion County, 1,660 Wawa, Algoma District, 3,690 Welland, Niagara Regional Municipality, 48,411 Welliesley, Waterloo Regional Municipality, 1,274 Welliesley, Waterloo Regional Municipality, 1,274 Wellington, Prince Edward Division, 1691	T-3L-3L-3L-3L-3L-3L-1-8L-1-8L-9L-9L-9L-9L-9L-9L-15L-15L-16L-16
Thunder Bay, Taunder Bay District, 113,662 Tillbury, Chatham-Kent Division, 4,448 Tillsonburg, Oxford County, 13,211 Timmins, Cochiane District, 47,499 Toronto, Toronth Division, 2,385,421 Tottenham, Simcoe County, 4,322 Trenton, Hastings County, 17,179 Tweed, Hastings County, 1,572 Uxbridge, Durham Regional Municipality, 5,864 Valley East, Sudbury District, 23,537 Vanier, Ottawa Division, 17,247 Vankleek Hill, Piescott and Russell Counties, 2,030 Vaughan, York Regional Municipality, 132,549 Walden, Sudbury District, 10,292 Walkerton, Bruce County, 5,036 Wallaceburg, Caatham-Kent Division, 11,772 Waterford, Noriolk County, 2,995 Waterloo, Waterloo Regional Municipality, 77,949 Watford, Lambion County, 1,660 Wawa, Algoma District, 3,690 Welland, Niagara Regional Municipality, 48,411 Welliesley, Waterloo Regional Municipality, 1,274 Welliesley, Waterloo Regional Municipality, 1,274 Wellington, Prince Edward Division, 1691	T-3L-3L-3L-3L-3L-3L-1-8L-1-8L-9L-9L-9L-9L-9L-9L-15L-15L-16L-16
Thunder Bay, Taunder Bay District, 113,662 Tillbury, Chatham-Kent Division, 4,448 Tillsonburg, Oxford County, 13,211 Timmins, Cochiane District, 47,499 Toronto, Toronth Division, 2,385,421 Tottenham, Simcoe County, 4,322 Trenton, Hastings County, 17,179 Tweed, Hastings County, 1,572 Uxbridge, Durham Regional Municipality, 5,864 Valley East, Sudbury District, 23,537 Vanier, Ottawa Division, 17,247 Vankleek Hill, Piescott and Russell Counties, 2,030 Vaughan, York Regional Municipality, 132,549 Walden, Sudbury District, 10,292 Walkerton, Bruce County, 5,036 Wallaceburg, Caatham-Kent Division, 11,772 Waterford, Noriolk County, 2,995 Waterloo, Waterloo Regional Municipality, 77,949 Watford, Lambion County, 1,660 Wawa, Algoma District, 3,690 Welland, Niagara Regional Municipality, 48,411 Welliesley, Waterloo Regional Municipality, 1,274 Welliesley, Waterloo Regional Municipality, 1,274 Wellington, Prince Edward Division, 1691	T-3L-3L-3L-3L-3L-3L-1-8L-1-8L-9L-9L-9L-9L-9L-9L-15L-15L-16L-16
Thunder Bay, Taunder Bay District, 113,662 Tillbury, Chatham-Kent Division, 4,448 Tillsonburg, Oxford County, 13,211 Timmins, Cochiane District, 47,499 Toronto, Toronth Division, 2,385,421 Tottenham, Simcoe County, 4,322 Trenton, Hastings County, 17,179 Tweed, Hastings County, 1,572 Uxbridge, Durham Regional Municipality, 5,864 Valley East, Sudbury District, 23,537 Vanier, Ottawa Division, 17,247 Vankleek Hill, Piescott and Russell Counties, 2,030 Vaughan, York Regional Municipality, 132,549 Walden, Sudbury District, 10,292 Walkerton, Bruce County, 5,036 Wallaceburg, Caatham-Kent Division, 11,772 Waterford, Noriolk County, 2,995 Waterloo, Waterloo Regional Municipality, 77,949 Watford, Lambion County, 1,660 Wawa, Algoma District, 3,690 Welland, Niagara Regional Municipality, 48,411 Welliesley, Waterloo Regional Municipality, 1,274 Welliesley, Waterloo Regional Municipality, 1,274 Wellington, Prince Edward Division, 1691	T-3L-3L-3L-3L-3L-3L-1-8L-1-8L-9L-9L-9L-9L-9L-9L-15L-15L-16L-16
Thunder Bay, Taunder Bay District, 113,662 Tillbury, Chatham-Kent Division, 4,448 Tillsonburg, Oxiord County, 13,211 Timmins, Cochiane District, 47,499 Toronto, Toronto Division, 2,385,421 Toronto, Toronto Division, 2,385,421 Tottenham, Sincoe County, 4,322 Trenton, Hastings County, 1,572 Tweed, Hastings County, 1,572 Uxbridge, Durham Regional Municipality, 5,864 Valley East, Sudbury District, 23,537 Vanier, Ottawa Division, 17,247 Vankleek Hill, Prescott and Russell Counties, 2,030 Vaughan, York Regional Municipality, 132,549 Walden, Sudbury District, 10,292 Walkerton, Bruce County, 5,036 Wallaceburg, Chatham-Kent Division, 11,772 Waterford, Noriolk County, 2,995 Waterford, Noriolk County, 1,660 Wawa, Algoma District, 3,690 Welland, Niagara Regional Municipality, 1,274 Wellesley, Waterloo Regional Municipality, 1,274 Wellesley, Waterloo Regional Municipality, 1,274 Wellington, Prince Edward Division, 1,691 West Lorne, Elgin County, 1,531 Wheatley, Chatham-Kent Division, 1,657 Whitby, Durham Regional Municipality, 73,794	T-3L-3L-3L-3L-3L-3L-1-8L-1-8L-9L-9L-9L-9L-9L-9L-15L-15L-16L-16
Thunder Bay, Taunder Bay District, 113,662 Tillbury, Chatham-Kent Division, 4,448 Tillsonburg, Oxford County, 13,211 Timmins, Cochiane District, 47,499 Toronto, Toronth Division, 2,385,421 Tottenham, Simcoe County, 4,322 Trenton, Hastings County, 17,179 Tweed, Hastings County, 1,572 Uxbridge, Durham Regional Municipality, 5,864 Valley East, Sudbury District, 23,537 Vanier, Ottawa Division, 17,247 Vankleek Hill, Prescott and Russell Counties, 2,030 Vaughan, York Regional Municipality, 132,549 Walden, Sudbury District, 10,292 Walkerton, Bruce County, 5,036 Wallaceburg, Coatham-Kent Division, 11,772 Waterford, Noriolk County, 2,995 Waterloo, Waterloo Regional Municipality, 77,949 Watford, Lambon County, 1,660 Wawa, Algoma District, 3,690 Welland, Niagara Regional Municipality, 48,411 Wellesley, Waterloo Regional Municipality, 1,274 Wellington, Prince Edward Division, 1,691 West Lonne, Eigin County, 1,567 Whitby, Durham Regional Municipality, 73,794 Whittby, Durham Regional Municipality, 73,794	T-3K-6K-6K-6K-6K-6K-6K-6K-6K-7K-7K-7K-7K-1K-4K-4K-4K-4K-4K-4K-4K-4K-4K-4K-4K-4
Thunder Bay, Taunder Bay District, 113,662 Tillbury, Chatham-Kent Division, 4,448 Tillsonburg, Oxford County, 13,211 Timmins, Cochiane District, 47,499 Toronto, Toronth Division, 2,385,421 Tottenham, Simcoe County, 4,322 Trenton, Hastings County, 17,179 Tweed, Hastings County, 1,572 Uxbridge, Durham Regional Municipality, 5,864 Valley East, Sudbury District, 23,537 Vanier, Ottawa Division, 17,247 Vankleek Hill, Prescott and Russell Counties, 2,030 Vaughan, York Regional Municipality, 132,549 Walden, Sudbury District, 10,292 Walkerton, Bruce County, 5,036 Wallaceburg, Coatham-Kent Division, 11,772 Waterford, Noriolk County, 2,995 Waterloo, Waterloo Regional Municipality, 77,949 Watford, Lambon County, 1,660 Wawa, Algoma District, 3,690 Welland, Niagara Regional Municipality, 48,411 Wellesley, Waterloo Regional Municipality, 1,274 Wellington, Prince Edward Division, 1,691 West Lonne, Eigin County, 1,567 Whitby, Durham Regional Municipality, 73,794 Whittby, Durham Regional Municipality, 73,794	T-3K-6K-6K-6K-6K-6K-6K-6K-6K-7K-7K-7K-7K-1K-4K-4K-4K-4K-4K-4K-4K-4K-4K-4K-4K-4
Thunder Bay, Taunder Bay District, 113,662 Tillbury, Chatham-Kent Division, 4,448 Tillsonburg, Oxiord County, 13,211 Timmins, Cochiane District, 47,499 Toronto, Toronto Division, 2,385,421 Toronto, Toronto Division, 2,385,421 Toronto, Hastings County, 1,572 Tweed, Hastings County, 1,572 Tweed, Hastings County, 1,572 Uxbridge, Durham Regional Municipality, 5,864 Valley East, Sudbury District, 23,537 Vanier, Ottawa Division, 17,247 Vankleek Hill, Prescott and Russell Counties, 2,030 Vaughan, York Regional Municipality, 132,549 Walden, Sudbury District, 10,292 Walkerton, Bruce County, 5,036 Wallaceburg, Chatham-Kent Division, 11,772 Waterlord, Noriolk County, 2,995 Waterloo, Waterloo Regional Municipality, 77,949 Waterloo, Waterloo Regional Municipality, 77,949 Waterloo, Magara Regional Municipality, 1,274 Wellesley, Waterloo Regional Municipality, 1,274 Wellesley, Waterloo Regional Municipality, 1,274 Wellington, Prince Edward Division, 1,691 West Lorne, Elçin County, 1,531 Wheatley, Chatham-Kent Division, 1,657 Whitby, Durham Regional Municipality, 73,794 Whittourch-Stouffville, York Regional Municipality, 19,835 White River, Alcoma District, 1,022	T-3L-3L-3L-3L-6L-1L-6L-1L-1L-1L-1L-1L-1L-1L-1L-1L-1L-1L-1L-1L-1L-1L-1L-1L-1L-1L-1L-1L-1L-1L-1L-1L-1L-1L-1L-1L-1L-1L-1L-1L-1L-1L-1L-1L-1L-1L-1L-1L-1L-1L-1L-1L-1L-1L-1L-1L-1L-1L-1L-1L-1L-1L-1L-1L-1L-1L-1L-1L-1L-1L-1L-1L-1L-1L-1L-1L-1L-1L-1L-1L-1L-1L-1L-1L-1L-1L-1L-1L-1L-1L-1L-1L-1L-1L-1L-1L-1L-1L-1L-1L-1L-1L-1L-1L-1L-1L-1L-1L-1L-1L-1L-1L-1L-1L-1L-1L-1L-1L-1L-1L-1L-1L-1L-1L-1L-1L-1L-1L-1L-1L-1L-1L-1L-1L-1L-1L-1L-1L-1L-1L-1L-1L-1L-1L-1L-1L-1L-1L-1L-1L-1L-1L-1L-1L-1L-1L-1L-1L-1L-1L-1L-1L-1L-1L-1L-1L-1L-1L-1L-1L-1L-1L-1L-1L-1L-1L-1L-1L-1L-1L-1L-1L-1L-1L-1L-1L-1L-1L-1L-1L-1L-1L-1L-1L-1L-1L-1L-1L-1L-1L-1L-1L-1L-1L-1L-1L-1L-1L-1L-1L-1L-1L-1L-1L-1L-1L-1L-1L-1L-1L-1L-1L-1L-1L-1L-1L-1L-1L-1L-1L-1L-1L-1L-1L-1L-1L-1L-1L-1L-1L-1L-1L-1L-1L-1L-1L-1L-1L-1L-1L-1L-1L-1L-1L-1L-1L-1L-1L-1L-1L-1L-1L-1L-1L-1L-1L-1L-1L-1L-1L-1L-1L-1L-1L-1L-1L-1L-1L-1L-1L-1L-1L-1L-1L-1L-1L-1L-1L-1L-1L-1L-1L-1
Thunder Bay, Taunder Bay District, 113,662 Tillbury, Chatham-Kent Division, 4,448 Tillsonburg, Oxiord County, 13,211 Timmins, Cochiane District, 47,499 Toronto, Toronth Division, 2,385,421 Tottenham, Simcoe County, 4,322 Trenton, Hastings County, 17,179 Tweed, Hastings County, 1,572 Uxbridge, Durham Regional Municipality, 5,864 Valley East, Sudbury District, 23,537 Vanier, Ottawa Division, 17,247 Vankleek Hill, Prescott and Russell Counties, 2,030 Vaughan, York Regional Municipality, 132,549 Walden, Sudbury District, 10,292 Walkerton, Bruce County, 5,036 Wallaceburg, Chatham-Kent Division, 11,772 Waterford, Noriolk County, 2,995 Waterloo, Waterloo Regional Municipality, 77,949 Watford, Lambion County, 1,660 Wawa, Algoma District, 3,690 Welland, Niagara Regional Municipality, 48,411 Wellesley, Waterloo Regional Municipality, 1,274 Wellington, Prince Edward Division, 1,691 West Lorne, Eigin County, 1,531 Wheatley, Chatham-Kent Division, 1,657 Whitby, Durham Regional Municipality, 73,794 Whitchurch-Stouffville, York Regional Municipality, 19,835 White River, Algoma District, 1,022 Wiarton, Bruce County, 2,400	T-3L-3L-3L-3L-3L-3L-3L-6L-7L-8L-11L-15L-15L-15L-15L-15L-15L-15L-15L-15L-15L-15L-15L-15L-15L-15L-15L-15L-15L-15L-15L-15L-15L-15L-15L-15L-15L-15L-15L-15L-15L-15L-15L-15L-15L-15L-15L-15L-15L-15L-15L-15L-15L-15L-15L-15L-15L-15L-15L-15L-15L-15L-15L-15L-15L-15L-15L-15L-15L-15L-15L-15L-15L-15L-15L-15L-15L-15L-15L-15L-15L-15L-15L-15L-15L-15L-15L-15L-15L-15L-15L-15L-15L-15L-15L-15L-15L-15L-15L-15L-15L-15L-15L-15L-15L-15L-15L-15L-15L-15L-15L-15L-15L-15L-15L-15L-15L-15L-15L-15L-15L-15L-15L-15L-15L-15L-15L-15L-15L-15L-15L-15L-15L-15L-15L-15L-15L-15L-15L-15L-15L-15L-15L-15L-15L-15L-15L-15L-15L-15L-15L-15L-15L-15L-15L-15L-15L-15L-15L-15L-15L-15L-15L-15L-15L-15L-15L-15L-15L-15L-15L-15L-15L-15L-15L-15L-15L-15L-15L-15L-15L-15L-15L-15L-15L-15L-15L-15L-15L-15L-15L-15L-15L-15L-15L-15L-15L-15L-15L-15L-15L-15L-15L-15L-15L-15L-15L-15L-15L-15L-15L-15L-15L-15L-15L-15L-15L-15L-15L-15L-15L-15L-15L-15L-15L-15L-15L-15L-15L-15L-15L-15L-15L-15L-15L-15L-15L-15L-15L-15L-15L-15L-15L-15L-15L-15L-15L-15L-15L-15L-15L-15L-15L-15L-15L-15L-15
Thunder Bay, Taunder Bay District, 113,662 Tillbury, Chatham-Kent Division, 4,448 Tillsonburg, Oxford County, 13,211 Timmins, Cochiane District, 47,499 Toronto, Toronth Division, 2,385,421 Tottenham, Simcoe County, 4,322 Trenton, Hastings County, 17,179 Tweed, Hastings County, 1,572 Uxbridge, Durham Regional Municipality, 5,864 Valley East, Sudbury District, 23,537 Vanier, Ottawa Division, 17,247 Vankleek Hill, Prescott and Russell Counties, 2,030 Vaughan, York Regional Municipality, 132,549 Walkerton, Bruce County, 5,036 Wallaceburg, Cnatham-Kent Division, 11,772 Waterford, Noriolk County, 2,995 Waterloo, Waterloo Regional Municipality, 77,949 Watford, Lambion County, 1,660 Wava, Algoma District, 3,690 Welland, Niagara Regional Municipality, 48,411 Wellesley, Waterloo Regional Municipality, 1,274 Wellington, Prince Edward Division, 1,691 West Lorne, Eigin County, 1,531 Wheatley, Chatham-Kent Division, 1,657 Whittburch-Stouffville, York Regional Municipality, 19,835 White River, Algoma District, 1,022 Wistwenikong, Manitoulin District, 1,147	T-3L-3L-3L-3L-3L-3L-3L-6L-7L-8L-11L-15L-15L-15L-15L-15L-15L-15L-15L-15L-15L-15L-15L-15L-15L-15L-15L-15L-15L-15L-15L-15L-15L-15L-15L-15L-15L-15L-15L-15L-15L-15L-15L-15L-15L-15L-15L-15L-15L-15L-15L-15L-15L-15L-15L-15L-15L-15L-15L-15L-15L-15L-15L-15L-15L-15L-15L-15L-15L-15L-15L-15L-15L-15L-15L-15L-15L-15L-15L-15L-15L-15L-15L-15L-15L-15L-15L-15L-15L-15L-15L-15L-15L-15L-15L-15L-15L-15L-15L-15L-15L-15L-15L-15L-15L-15L-15L-15L-15L-15L-15L-15L-15L-15L-15L-15L-15L-15L-15L-15L-15L-15L-15L-15L-15L-15L-15L-15L-15L-15L-15L-15L-15L-15L-15L-15L-15L-15L-15L-15L-15L-15L-15L-15L-15L-15L-15L-15L-15L-15L-15L-15L-15L-15L-15L-15L-15L-15L-15L-15L-15L-15L-15L-15L-15L-15L-15L-15L-15L-15L-15L-15L-15L-15L-15L-15L-15L-15L-15L-15L-15L-15L-15L-15L-15L-15L-15L-15L-15L-15L-15L-15L-15L-15L-15L-15L-15L-15L-15L-15L-15L-15L-15L-15L-15L-15L-15L-15L-15L-15L-15L-15L-15L-15L-15L-15L-15L-15L-15L-15L-15L-15L-15L-15L-15L-15L-15L-15L-15L-15L-15L-15L-15L-15L-15L-15L-15L-15L-15L-15L-15L-15L-15L-15L-15L-15L-15L-15L-15L-15L-15L-15L-15L-15L-15L-15L-15
Thunder Bay, Taunder Bay District, 113,662 Tillbury, Chatham-Kent Division, 4,448 Tillsonburg, Oxford County, 13,211 Timmins, Cochiane District, 47,499 Toronto, Toronto Division, 2,385,421 Tottenham, Simcoe County, 4,322 Trenton, Hastings County, 1,572 Uxbridge, Durham Regional Municipality, 5,864 Valley East, Sudbury District, 23,537 Vanier, Ottawa Division, 17,247 Vankleek Hill, Prescott and Russell Counties, 2,030 Vaughan, York Regional Municipality, 132,549 Walden, Sudbury District, 10,292 Walkerton, Bruce County, 5,036 Wallaceburg, Cuatham-Kent Division, 11,772 Waterloo, Waterloo Regional Municipality, 77,949 Watford, Lambton County, 1,660 Wava, Algoma District, 3,690 Welland, Niagara Regional Municipality, 48,411 Wellesley, Waterloo Regional Municipality, 1,274 Wellington, Prince Edward Division, 1,691 West Lorne, Eigh County, 1,531 Wheatley, Chatham-Kent Division, 1,657 Whittb, Durham Regional Municipality, 73,794 Whitchurch-Stouffville, York Regional Municipality, 19,835 White River, Algoma District, 1,022 Wiarton, Bruce County, 2,400 Wikwemikong, Manitoulin District, 1,147 Winchester, Starmont, Dundas and	T-3L-3L-3L-3L-6L-11G-12H-9D-15D-15D-16H-5H-5H-5H-5H-6H-12H-6H-12H-6H-12H-6H-12H-6H-12H-6H-12H-6H-12H-6H-12H-6H-12H-6H-12H-6H-12H-6H-12H-6H-12H-6H-12H-6H-12H-6H-12H-6H-12H-6H-12H-6H-12H-6H-12H-12
Thunder Bay, Taunder Bay District, 113,662 Tillbury, Chatham-Kent Division, 4,448 Tillsonburg, Oxford County, 13,211 Timmins, Cochiane District, 47,499 Toronto, Toronto Division, 2,385,421 Tottenham, Simcoe County, 4,322 Trenton, Hastings County, 1,572 Uxbridge, Durham Regional Municipality, 5,864 Valley East, Sudbury District, 23,537 Vanier, Ottawa Division, 17,247 Vankleek Hill, Prescott and Russell Counties, 2,030 Vaughan, York Regional Municipality, 132,549 Walden, Sudbury District, 10,292 Walkerton, Bruce County, 5,036 Wallaceburg, Cuatham-Kent Division, 11,772 Waterloo, Waterloo Regional Municipality, 77,949 Watford, Lambton County, 1,660 Wava, Algoma District, 3,690 Welland, Niagara Regional Municipality, 48,411 Wellesley, Waterloo Regional Municipality, 1,274 Wellington, Prince Edward Division, 1,691 West Lorne, Eigh County, 1,531 Wheatley, Chatham-Kent Division, 1,657 Whittb, Durham Regional Municipality, 73,794 Whitchurch-Stouffville, York Regional Municipality, 19,835 White River, Algoma District, 1,022 Wiarton, Bruce County, 2,400 Wikwemikong, Manitoulin District, 1,147 Winchester, Starmont, Dundas and	T-3L-3L-3L-3L-6L-11G-12H-9D-15D-15D-16H-5H-5H-5H-5H-6H-12H-6H-12H-6H-12H-6H-12H-6H-12H-6H-12H-6H-12H-6H-12H-6H-12H-6H-12H-6H-12H-6H-12H-6H-12H-6H-12H-6H-12H-6H-12H-6H-12H-6H-12H-6H-12H-6H-12H-12
Thunder Bay, Taunder Bay District, 113,662 Tillbury, Chatham-Kent Division, 4,448 Tillsonburg, Oxford County, 13,211 Timmins, Cochiane District, 47,499 Toronto, Toronth Division, 2,385,421 Tottenham, Simcoe County, 4,322 Trenton, Hastings County, 17,179 Tweed, Hastings County, 1,572 Uxbridge, Durham Regional Municipality, 5,864 Valley East, Sudbury District, 23,537 Vanier, Ottawa Division, 17,247 Vankleek Hill, Piescott and Russell Counties, 2,030 Vaughan, York Regional Municipality, 132,549 Walden, Sudbury District, 10,292 Walkerton, Bruce County, 5,036 Wallaceburg, Chatham-Kent Division, 11,772 Waterford, Noriolk County, 2,995 Waterloo, Waterloo Regional Municipality, 77,949 Watford, Lambion County, 1,660 Wawa, Algoma District, 3,690 Welland, Niagara Regional Municipality, 48,411 Wellesley, Waterloo Regional Municipality, 1,274 Wellington, Prince Edward Division, 1,691 West Lonne, Eigin County, 1,531 Wheatley, Chatham-Kent Division, 1,667 Whitby, Durham Regional Municipality, 73,794 Whitthurch-Stouffville, York Regional Municipality, 19,835 White River, Algoma District, 1,022 Wiarton, Bruce County, 2,400 Wikwemikong, Manitoulin District, 1,147 Winchester, Stermont, Dundas and Glengarry Counties, 2,334 Windsor, Essex County, 197,694	T-3
Thunder Bay, Taunder Bay District, 113,662 Tillbury, Chatham-Kent Division, 4,448 Tillsonburg, Oxiord County, 13,211 Timmins, Cochiane District, 47,499 Toronto, Toronto Division, 2,385,421 Toronto, Toronto Division, 2,385,421 Toronto, Toronto Division, 2,385,421 Toronto, Hastings County, 1,572 Tweed, Hastings County, 1,572 Talier, Ottawa Division, 17,247 Vanikleek Hill, Prescott and Russell Counties, 2,030 Vaughan, York Regional Municipality, 132,549 Walder, Sudbury District, 10,292 Walkerton, Bruce County, 5,036 Wallaceburg, Chatham-Kent Division, 11,772 Waterford, Noriolk County, 2,995 Waterloo, Waterloo Regional Municipality, 77,949 Watford, Lambion County, 1,660 Wawa, Algoma District, 3,690 Welland, Niagara Regional Municipality, 1,274 Welleisley, Waterloo Regional Municipality, 1,274 Wellington, Prince Edward Division, 1,691 West Lorne, Eigh County, 1,531 Wheatley, Chatham-Kent Division, 1,657 Whitby, Durham Regional Municipality, 73,794 Whitchurch-Stouffville, York Regional Municipality, 19,835 White River, Algoma District, 1,022 Wiarton, Bruce County, 2,400 Wikwemikong, Manitoulin District, 1,147 Winchester, Starmont, Dundas and Glengarry Counties, 2,334 Wingham, Hurca County, 2,941	T-3L-3L-3L-3L-3L-3L-3L-3L-3L-4L-6L-15L-15L-15L-15L-15L-15L-15L-15L-15L-15L-15L-15L-15L-15L-15L-15L-15L-15L-15L-15L-15L-15L-15L-15L-15L-15L-15L-15L-15L-15L-15L-15L-15L-15L-15L-15L-15L-15L-15L-15L-15L-15L-15L-15L-15L-15L-15L-15L-15L-15L-15L-15L-15L-15L-15L-15L-15L-15L-15L-15L-15L-15L-15L-15L-15L-15L-15L-15L-15L-15L-15L-15L-15L-15L-15L-15L-15L-15L-15L-15L-15L-15L-15L-15L-15L-15L-15L-15L-15L-15L-15L-15L-15L-15L-15L-15L-15L-15L-15L-15L-15L-15L-15L-15L-15L-15L-15L-15L-15L-15L-15L-15L-15L-15L-15L-15L-15L-15L-15L-15L-15L-15L-15L-15L-15L-15L-15L-15L-15L-15L-15L-15L-15L-15L-15L-15L-15L-15L-15L-15L-15L-15L-15L-15L-15L-15L-15L-15L-15L-15L-15L-15L-15L-15L-15L-15L-15L-15L-15L-15L-15L-15L-15L-15L-15L-15L-15L-15L-15L-15L-15L-15L-15L-15L-15L-15L-15L-15L-15L-15L-15L-15L-15L-15L-15L-15L-15L-15L-15L-15L-15L-15L-15L-15L-15L-15L-15L-15L-15L-15L-15L-15L-15L-15L-15L-15L-15L-15L-15L-15L-15L-15L-15L-15L-15L-15L-15L-15L-15L-15L-15L-15L-15L-15L-15L-15L-15L-15L-15L-15L-15L-15L-15L-15L-15L-15L-15L-15L-15L-15L-15L-15L-15L-15L-15L-15 .
Thunder Bay, Taunder Bay District, 113,662 Tillbury, Chatham-Kent Division, 4,448 Tillsonburg, Oxiord County, 13,211 Timmins, Cochiane District, 47,499 Toronto, Toronth Division, 2,385,421 Toronto, Toronth Division, 2,385,421 Toronto, Toronth Division, 2,385,421 Toronto, Hastings County, 17,179 Tweed, Hastings County, 1,572 Tweed, Hastings County, 1,572 Uxbridge, Durham Regional Municipality, 5,864 Valley East, Sudbury District, 23,537 Vanier, Ottawa Division, 17,247 Vankleek Hill, Prescott and Russell Counties, 2,030 Vaughan, York Regional Municipality, 132,549 Walden, Sudbury District, 10,292 Walkerton, Bruce County, 5,036 Wallaceburg, Chatham-Kent Division, 11,772 Waterford, Noriolk County, 2,995 Waterloo, Waterloo Regional Municipality, 77,949 Watford, Lamblon County, 1,660 Wawa, Algoma District, 3,690 Welland, Niagara Regional Municipality, 48,411 Wellesley, Waterloo Regional Municipality, 1,274 Wellington, Prince Edward Division, 1,691 West Lorne, Eigh County, 1,531 Wheatley, Chatham-Kent Division, 1,657 Whittb, Durham Regional Municipality, 73,794 Whitchurch-Stouffville, York Regional Municipality, 19,835 White River, Algoma District, 1,022 Wiarton, Bruce County, 2,400 Wikwemikong, Manitoulin District, 1,147 Winchester, Starmont, Dundas and Glengarry Counties, 2,334 Windsor, Essex County, 197,694 Wingham, Huron County, 2,941 Wolfe Island, Frontenac County, 1,180	T-3L-3L-3L-3L-3L-3L-3L-3L-3L-3L-4L-17L-16L-15L-17L-15L-17L-17L-18L-18L-18L-18L-18L-18L-18L-18L-18L-18L-18L-18L-18L-18L-18L-18L-18L-18L-18L-18L-18L-18L-18L-18L-18L-18L-18L-18L-18L-18L-18L-18L-18L-18L-18L-18L-18L-18L-18L-18L-18L-18L-18L-18L-18L-18L-18L-18L-18L-18L-18L-18L-18L-18L-18L-18L-18L-18L-18L-18L-18L-18L-18L-18L-18L-18L-18L-18L-18L-18L-18L-18L-18L-18L-18L-18L-18L-18L-18L-18L-18L-18L-18L-18L-18L-18L-18L-18L-18L-18L-18L-18L-18L-18L-18L-18L-18L-18L-18L-18L-18L-18L-18L-18L-18L-18L-18L-18L-18L-18L-18L-18L-18L-18L-18L-18L-18L-18L-18L-18L-18L-18L-18L-18L-18L-18L-18L-18L-18L-18L-18L-18L-18L-18L-18L-18L-18L-18L-18L-18L-18L-18L-18L-18L-18L-18L-18L-18L-18L-18L-18L-18L-18L-18L-18L-18L-18L-18L-18L-18L-18L-18L-18L-18L-18L-18L-18L-18L-18L-18L-18L-18L-18L-18L-18L-18L-18L-18L-18L-18L-18L-18L-18L-18L-18L-18L-18L-18L-18L-18L-18L-18L-18L-18L-18L-18L-18L-18L-18L-18L-18L-18L-18L-18L-18L-18L-18L-18L-18L-18L-18L-18L-18L-18L-18L-18L-18L-18L-18L-18L-18L-18L-18L-18L-18L-18L-18L-18L-18L-18L-18L-18L-18L-18L-18L-18L-18L-18L-18 .
Thunder Bay, Taunder Bay District, 113,662 Tillbury, Chatham-Kent Division, 4,448 Tillsonburg, Oxiord County, 13,211 Timmins, Cochiane District, 47,499 Toronto, Toronto Division, 2,385,421 Tottenham, Simcoe County, 4,322 Trenton, Hastings County, 17,179 Tweed, Hastings County, 1,572 Uxbridge, Durham Regional Municipality, 5,864 Valley East, Sudbury District, 23,537 Vanier, Ottawa Division, 17,247 Vankleek Hill, Prescott and Russell Counties, 2,030 Vaughan, York Regional Municipality, 132,549 Walden, Sudbury District, 10,292 Walkerton, Bruce County, 5,036 Wallaceburg, Chatham-Kent Division, 11,772 Waterford, Noriolk County, 2,995 Waterloo, Waterloo Regional Municipality, 77,949 Watford, Lambon County, 1,660 Wawa, Algoma District, 3,690 Welland, Niagara Regional Municipality, 48,411 Wellesley, Waterloo Regional Municipality, 1,274 Wellesley, Chatham-Kent Division, 1,691 West Lorne, Eigin County, 1,531 Wheatley, Chatham-Kent Division, 1,657 Whitby, Durham Regional Municipality, 73,794 Whitchurch-Stouffville, York Regional Municipality, 19,835 White River, Algoma District, 1,022 Wiarton, Bruce County, 2,400 Wikwemikong, Manitoulin District, 1,147 Winchester, Stormont, Dundas and Glengarry Counties, 2,334 Windsor, Essex County, 1,97,694 Wingham, Huron County, 2,941 Wolfe Island, Frontenac County, 1,180 Woodstock, Oxford County, 32,086	T-3L-3L-3L-3L-3L-3L-3L-3L-3L-3L-3L-1L-1L-1L-1L-1L-1L-1L-1L-1L-1L-1L-1L-1L-1L-1L-1L-1L-1L-1L-1L-1L-1L-1L-1L-1L-1L-1L-1L-1L-1L-1L-1L-1L-1L-1L-1L-1L-1L-1L-1L-1L-1L-1L-1L-1L-1L-1L-1L-1L-1L-1L-1L-1L-1L-1L-1L-1L-1L-1L-1L-1L-1L-1L-1L-1L-1L-1L-1L-1L-1L-1L-1L-1L-1L-1L-1L-1L-1L-1L-1L-1L-1L-1L-1L-1L-1L-1L-1L-1L-1L-1L-1L-1L-1L-1L-1L-1L-1L-1L-1L-1L-1L-1L-1L-1L-1L-1L-1L-1L-1L-1L-1L-1L-1L-1L-1L-1L-1L-1L-1L-1L-1L-1L-1L-1L-1L-1L-1L-1L-1L-1L-1L-1L-1L-1L-1L-1L-1L-1L-1L-1L-1L-1L-1L-1L-1L-1L-1L-1L-1L-1L-1L-1L-1L-1L-1L-1L-1L-1L-1L-1L-1L-1L-1L-1L-1L-1L-1L-1L-1L-1L-1L-1L-1L-1L-1L-1L-1L-1L-1L-1L-1L-1L-1L-1L-1L-1L-1L-1L-1L-1L-1L-1L-1L-1L-1L-1L-1L-1L-1L-1L-1L-1L-1L-1L-1L-1L-1L-1L-1L-1L-1L-1L-1L-1L-1L-1L-1L-1L-1L-1L-1L-1L-1L-1L-1L-1L-1L-1L-1L-1L-1L-1L-1L-1L-1L-1L-1L-1L-1L-1L-1L-1L-1L-1L-1L-1L-1L-1L-1L-1L-1L-1L-1L-1L-1L-1L-1L-1L-1L-1L-1L-1L-1L-1L-1L-1L-1L-1L-1L-1L-1L-1L-1L-1L-1L-1L-1L-1L-1L-1L-1
Thunder Bay, Taunder Bay District, 113,662 Tillbury, Chatham-Kent Division, 4,448 Tillsonburg, Oxiord County, 13,211 Timmins, Cochiane District, 47,499 Toronto, Toronth Division, 2,385,421 Toronto, Toronth Division, 2,385,421 Toronto, Toronth Division, 2,385,421 Toronto, Hastings County, 17,179 Tweed, Hastings County, 1,572 Tweed, Hastings County, 1,572 Uxbridge, Durham Regional Municipality, 5,864 Valley East, Sudbury District, 23,537 Vanier, Ottawa Division, 17,247 Vankleek Hill, Prescott and Russell Counties, 2,030 Vaughan, York Regional Municipality, 132,549 Walden, Sudbury District, 10,292 Walkerton, Bruce County, 5,036 Wallaceburg, Chatham-Kent Division, 11,772 Waterford, Noriolk County, 2,995 Waterloo, Waterloo Regional Municipality, 77,949 Watford, Lamblon County, 1,660 Wawa, Algoma District, 3,690 Welland, Niagara Regional Municipality, 48,411 Wellesley, Waterloo Regional Municipality, 1,274 Wellington, Prince Edward Division, 1,691 West Lorne, Eigh County, 1,531 Wheatley, Chatham-Kent Division, 1,657 Whittb, Durham Regional Municipality, 73,794 Whitchurch-Stouffville, York Regional Municipality, 19,835 White River, Algoma District, 1,022 Wiarton, Bruce County, 2,400 Wikwemikong, Manitoulin District, 1,147 Winchester, Starmont, Dundas and Glengarry Counties, 2,334 Windsor, Essex County, 197,694 Wingham, Huron County, 2,941 Wolfe Island, Frontenac County, 1,180	T-3L-3L-3L-3L-3L-3L-3L-3L-3L-3L-3L-1L-1L-1L-1L-1L-1L-1L-1L-1L-1L-1L-1L-1L-1L-1L-1L-1L-1L-1L-1L-1L-1L-1L-1L-1L-1L-1L-1L-1L-1L-1L-1L-1L-1L-1L-1L-1L-1L-1L-1L-1L-1L-1L-1L-1L-1L-1L-1L-1L-1L-1L-1L-1L-1L-1L-1L-1L-1L-1L-1L-1L-1L-1L-1L-1L-1L-1L-1L-1L-1L-1L-1L-1L-1L-1L-1L-1L-1L-1L-1L-1L-1L-1L-1L-1L-1L-1L-1L-1L-1L-1L-1L-1L-1L-1L-1L-1L-1L-1L-1L-1L-1L-1L-1L-1L-1L-1L-1L-1L-1L-1L-1L-1L-1L-1L-1L-1L-1L-1L-1L-1L-1L-1L-1L-1L-1L-1L-1L-1L-1L-1L-1L-1L-1L-1L-1L-1L-1L-1L-1L-1L-1L-1L-1L-1L-1L-1L-1L-1L-1L-1L-1L-1L-1L-1L-1L-1L-1L-1L-1L-1L-1L-1L-1L-1L-1L-1L-1L-1L-1L-1L-1L-1L-1L-1L-1L-1L-1L-1L-1L-1L-1L-1L-1L-1L-1L-1L-1L-1L-1L-1L-1L-1L-1L-1L-1L-1L-1L-1L-1L-1L-1L-1L-1L-1L-1L-1L-1L-1L-1L-1L-1L-1L-1L-1L-1L-1L-1L-1L-1L-1L-1L-1L-1L-1L-1L-1L-1L-1L-1L-1L-1L-1L-1L-1L-1L-1L-1L-1L-1L-1L-1L-1L-1L-1L-1L-1L-1L-1L-1L-1L-1L-1L-1L-1L-1L-1L-1L-1L-1L-1L-1L-1L-1L-1L-1L-1L-1L-1L-1L-1L-1L-1L-1L-1L-1L-1L-1L-1L-1L-1L-1

APPENDIX E

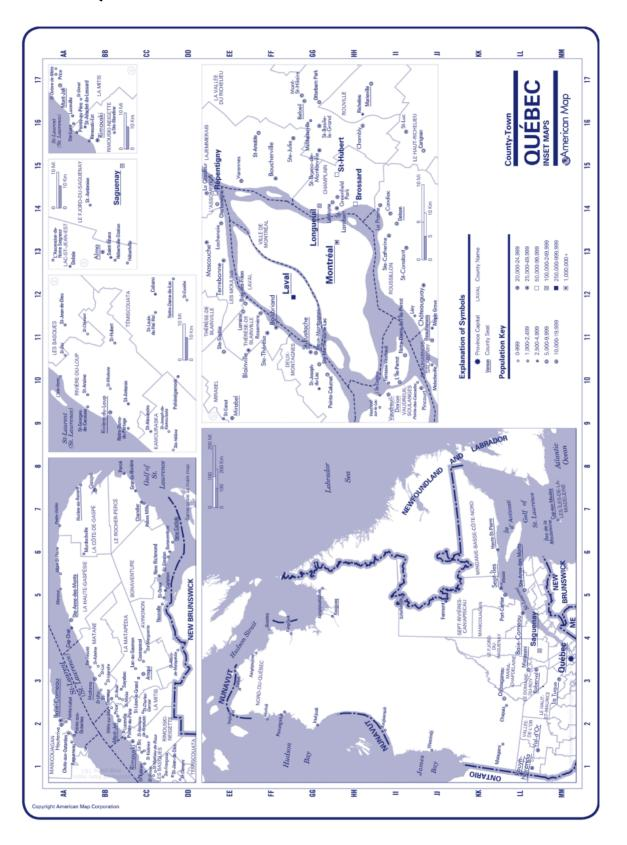
Map of Quebec - See insets, pp. 29-30



INSETS - Quebec/Montreal - Quebec South



INSETS - Quebec



INDEX - Map of Quebec

Leading Gg Countings Leading	10,00,000	Bonntonville, Mamphrehmagog, 3428		Intuigius, Nord-du-Chebber, 1984 Joilette, Loffette, 17, 544 Joilette, Loffette, 17, 554 Jonquille, Le Fjord-du-Saguenay, 56,503 Kingsay, Falls, Arthabaske, 1,329 Kingsay, Falls, Arthabaske, 1,329 La Bale, Le Fjord-du-Saguenay, 21,057 La Balbaie, Charlevoix-Est, 4,047 La Palane, Les Moullins, 14,413 La Pianie, Les Moullins, 14,413 La Prainie, Roussillen, 17,128 La Sarra, Abilibi-Choest, 6,345 La Caute, Les Houllins, 14,413 Lac-Beauport, La Jacques-Carrier, 31,41 Lac-Beauport, La Jacques-Carrier, 31,41 Lac-Beauport, La Jacques-Carrier, 31,41 Lac-Beauport, Les Moullins, 18,489 Lac-Bertenin, Les Etchemins, 2,488 Lachemale, Les Robenins, 2,488 Lachemale, Les Robenins, 2,488 Lachemale, Les Robenins, 11,365 Lachemale, Les Robenins, 2,488 Lachemale, Argeneriul, 1,483 Lachemale, Les Flord-tu-Saguenay, 4,815 Laurentides, Montcaim, 2,703 Lauren-Station, Lothinière, 2,399 Laval, Lavel, 330,383 Lavalla, Lavel, 570,094 Lavel, Funcasie-Neigelie, 1,354	Part
Population on Map Lies	103,13 26,27 26,27 26,27 23,72 23,72 23,72 23,72 23,72 23,73 23,73 23,73 23,73 23,73 24,73 25,73 25,73 25,73 26,18 27,18 27,		X-12 X-14 X-15 X-15 X-15 X-15 X-15 X-15 X-15 X-15		L
Population on Map C17E	6,882 9,823 9,823 9,823 9,823 9,823 9,823 9,823 9,823 9,833 9,833 9,833 9,833 9,833 9,833 9,833 9,833 9,833 9,833 9,833 9,833 9,833 9,833 9,833 9,833 9,833 9,833 9,833 9,833 9,833 9,833 9,833 9,833 9,833 9,833 9,833 9,833 9,833 9,833 9,833 9,833 9,833 9,833 9,833 9,833 9,833 9,833 9,833 9,833 9,833 9,833 9,833 9,833 9,833 9,833 9,833 9,833 9,833 9,833 9,833 9,833 9,833 9,833 9,833 9,833 9,833 9,833 9,833 9,833 9,833 9,833 9,833 9,833 9,833 9,833 9,833 9,833 9,833 9,833 9,833 9,833 9,833 9,833 9,833 9,833 9,833 9,833 9,833 9,833 9,833 9,833 9,833 9,833 9,833 9,833 9,833 9,833 9,833 9,833 9,833 9,833 9,833 9,833 9,833 9,833 9,833 9,833 9,833 9,833 9,833 9,833 9,833 9,833 9,833 9,833 9,833 9,833 9,833 9,833 9,833 9,833 9,833 9,833 9,833 9,833 9,833 9,833 9,833 9,833 9,833 9,833 9,833 9,833 9,833 9,833 9,833 9,833 9,833 9,833 9,833 9,833 9,833 9,833 9,833 9,833 9,833 9,833 9,833 9,833 9,833 9,833 9,833 9,833 9,833 9,833 9,833 9,833 9,833 9,833 9,833 9,833 9,833 9,833 9,833 9,833 9,833 9,833 9,833 9,833 9,833 9,833 9,833 9,833 9,833 9,833 9,833 9,833 9,833 9,833 9,833 9,833 9,833 9,833 9,833 9,833 9,833 9,833 9,833 9,833 9,833 9,833 9,833 9,833 9,833 9,833 9,833 9,833 9,833 9,833 9,833 9,833 9,833 9,833 9,833 9,833 9,833 9,833 9,833 9,833 9,833 9,833 9,833 9,833 9,833 9,833 9,833 9,833 9,833 9,833 9,833 9,833 9,833 9,833 9,833 9,833 9,833 9,833 9,833 9,833 9,833 9,833 9,833 9,833 9,833 9,833 9,833 9,833 9,833 9,833 9,833 9,833 9,833 9,833 9,833 9,833 9,833 9,833 9,833 9,833 9,833 9,833 9,833 9,833 9,833 9,833 9,83		V-7-5		### ##################################
Population on May Popu	19 823 14 1 1 1 1 1 1 1 1 1 1 1 1 1 1 1 1 1 1		6-17 K-5 MM-7 MM-7 MM-7 MM-7 MM-7 M-7 M		### ##################################
Population on Map LOTTE	2.6 27.79 2.70 27.79 2.7.72 2.7.72 2.7.72 2.7.74 2.7.74 2.7.74 2.7.74 2.7.74 2.7.74 2.7.74 2.7.74 2.7.74 2.7.74 2.7.74 2.7.74 2.7.74 2.7.74 2.7.74 2.7.74 2.7.74 2.7.74 2.7.74 2.7.74 2.7.74 2.7.74 2.7.74 2.7.74 2.7.74 2.7.74 2.7.74 2.7.74 2.7.74 2.7.74 2.7.74 2.7.74 2.7.74 2.7.74 2.7.74 2.7.74 2.7.74 2.7.74 2.7.74 2.7.74 2.7.74 2.7.74 2.7.74 2.7.74 2.7.74 2.7.74 2.7.74 2.7.74 2.7.74 2.7.74 2.7.74 2.7.74 2.7.74 2.7.74 2.7.74 2.7.74 2.7.74 2.7.74 2.7.74 2.7.74 2.7.74 2.7.74 2.7.74 2.7.74 2.7.74 2.7.74 2.7.74 2.7.74 2.7.74 2.7.74 2.7.74 2.7.74 2.7.74 2.7.74 2.7.74 2.7.74 2.7.74 2.7.74 2.7.74 2.7.74 2.7.74 2.7.74 2.7.74 2.7.74 2.7.74 2.7.74 2.7.74 2.7.74 2.7.74 2.7.74 2.7.74 2.7.74 2.7.74 2.7.74 2.7.74 2.7.74 2.7.74 2.7.74 2.7.74 2.7.74 2.7.74 2.7.74 2.7.74 2.7.74 2.7.74 2.7.74 2.7.74 2.7.74 2.7.74 2.7.74 2.7.74 2.7.74 2.7.74 2.7.74 2.7.74 2.7.74 2.7.74 2.7.74 2.7.74 2.7.74 2.7.74 2.7.74 2.7.74 2.7.74 2.7.74 2.7.74 2.7.74 2.7.74 2.7.74 2.7.74 2.7.74 2.7.74 2.7.74 2.7.74 2.7.74 2.7.74 2.7.74 2.7.74 2.7.74 2.7.74 2.7.74 2.7.74 2.7.74 2.7.74 2.7.74 2.7.74 2.7.74 2.7.74 2.7.74 2.7.74 2.7.74 2.7.74 2.7.74 2.7.74 2.7.74 2.7.74 2.7.74 2.7.74 2.7.74 2.7.74 2.7.74 2.7.74 2.7.74 2.7.74 2.7.74 2.7.74 2.7.74 2.7.74 2.7.74 2.7.74 2.7.74 2.7.74 2.7.74 2.7.74 2.7.74 2.7.74 2.7.74 2.7.74 2.7.74 2.7.74 2.7.74 2.7.74 2.7.74 2.7.74 2.7.74 2.7.74 2.7.74 2.7.74 2.7.74 2.7.74 2.7.74 2.7.74 2.7.74 2.7.74 2.7.74 2.7.74 2.7.74 2.7.74 2.7.74 2.7.74 2.7.74 2.7.74 2.7.74 2.7.74 2.7.74 2.7.74 2.7.74 2.7.74 2.7.74 2.7.74 2.7.74 2.7.74 2.7.74 2.7.74 2.7.74 2.7.74 2.7.74 2.7.74 2.7.74 2.7.74 2.7.74 2.7.74 2.7.74 2.7.74 2.7.74 2.7.74 2.7.74 2.7.74 2.7.74 2.7.74 2.7.74 2.7.74 2.7.74 2.7.74 2.7.74 2.7.74 2.7.74 2.7.74 2.7.74 2.7.74 2.7.74 2.7.74 2.7.74 2.7.74 2.7.74 2.7.74 2.7.74 2.7.74 2.7.74 2.7.74 2.7.74 2.7.74 2.7.74 2.7.74 2.7.74 2.7.74 2.7.74 2.7.74 2.7.74 2.7.74 2.7.74 2.7.74 2.7.74 2.7.74 2.7.74 2.7.74 2.7.74 2.7.74 2.7.74 2.7.74 2.7.74 2.7.74 2.7.74 2.7.74 2.7.74 2.7.74 2.7.74 2.7.74 2.74 2		K6 K6 MM4-7 MA4-4 MA4-7 MA-7 MA-7 MA-7 M-1-12 M-1-12 M-1-12 M-1-12 M-1-13		X
25.29 D-2 MAN 28.305 L-1 MARIA 28.306 L-1 MARIA 28.306 L-1 MARIA 28.306 L-1 MARIA 44.45,318 C/2 MR/10 28.46,329 M-10 28.47,329 M-10 28.48,320 M-10 28.48,330 M-10 28.48,30	## 198		X-6 X-6 X-7 X-7 X-7 X-7 X-7 X-7		K-10 K-10 K-10 K-10 K-10 K-10 K-10 K-10 K-10 K-10 K-10 K-10 K-10 K-10 K-10 K-10 K-10 K-10 K-10 K-10 K-10 K-10 K-10 K-10 K-10 K-10 K-10 K-10 K-10 K-10 K-10 K-10 K-10 K-10 K-10 K-10 K-10 K-10 K-10 K-10 K-10 K-10 K-10 K-10 K-10 K-10 K-10 K-10 K-10 K-10 K-10 K-10 K-10 K-10 K-10 K-10 K-10 K-10 K-10 K-10 K-10 K-10 K-10 K-10 K-10 K-10 K-10 K-10 K-10 K-10 K-10 K-10 K-10 K-10 K-10 K-10 K-10 K-10 K-10 K-10 K-10 K-10 K-10 K-10 K-10 K-10 K-10 K-10 K-10 K-10 K-10 K-10 K-10 K-10 K-10 K-10 K-10 K-10 K-10 K-10 K-10 K-10 K-10 K-10 K-10 K-10 K-10 K-10 K-10 K-10 K-10 K-10 K-10 K-10 K-10 K-10 K-10 K-10 K-10 K-10 K-10 K-10 K-10 K-10 K-10 K-10 K-10 K-10 K-10 K-10 K-10 K-10 K-10 K-10 K-10 K-10 K-10 K-10 K-10 K-10 K-10 K-10 K-10 K-10 K-10 K-10 K-10 K-10 K-10 K-10 K-10 K-10 K-10 K-10 K-10 K-10 K-10 K-10 K-10 K-10 K-10 K-10 K-10 K-10 K-10 K-10 K-10 K-10 K-10 K-10 K-10 K-10 K-10 K-10 K-10 K-10 K-10 K-10 K-10 K-10 K-10 K-10 K-10 K-10 K-10 K-10 K-10 K-10 K-10 K-10 K-10 K-10 K-10 K-10 K-10 K-10 K-10 K-10 K-10 K-10 K-10 K-10 K-10 K-10 K-10 K-10 K-10 K-10 K-10 K-10 K-10 K-10 K-10 K-10 K-10 K-10 K-10 K-10 K-10 K-10 K-10 K-10 K-10 K-10 K-10 K-10 K-10 K-10 K-10 K-10 K-10 K-10 K-10 K-10 K-10 K-10 K-10 K-10 K-10 K-10 K-10 K-10 K-10 K-10 K-10 K-10 K-10 K-10 K-10 K-10 K-10 K-10 K-10 K-10 K-10 K-10 K-10 K-10 K-10 K-10 K-10 K-10 K-10 K-10 K-10 K-10 K-10 K-10 K-10 K-10 K-10 K-10 K-10 K-10 K-10 K-10 K-10 K-10 K-10 K-10 K-10 K-10 K-10 K-10 K-10 K-10 K-10 K-10 K-10 K-10 K-10 K-10 K-10 K-10 K-10 K-10 K-10 K-10 K-10 K-10 K-10 K-10 K-10 K-10 K-10 K-10 K-10 K-10 K-10 K-10 K-10 K-10 K-10 K-10 K-10 K-10 K-10 K-10 K-10 K-10 K-10 K-10 K-10 K-10 K-10 K-10 K-10 K-10 K-10 K-10 K-10 K-10 K-10 K-10 K-10 K-10 K-10 K-10 K-10 K-10 K-10
23,571 E-1 MARI 23,594 H-6 MATA 24,518 K-12 28,602,917 K-12 28,602,917 K-12 28,603 L-17 MEMI 21,598 CC-4 MIRA 21,598 CC-4 MIRA 21,599 M-10 MIRA MIRA MIRA MIRA MIRA MIRA MIRA MIRA	20,045		MMA-7 AA4-4 AA4-4 AA4-4 AA4-4 AA4-4 AA4-6 CC-7		X 6 7 7 7 8 9 9 9 9 9 9 9 9 9 9 9 9 9 9 9 9
15,304 L-11 MASK	23,723 (41,322 (41,322 (41,322 (41,322 (41,322 (41,322 (51,44) (61,45) (61,45) (61,45) (61,45) (61,45) (61,45) (61,45) (61,45) (61,45) (61,45) (61,45) (61,45) (61,45) (61,45) (61,45) (61,45) (61,45) (61,45) (61,45) (61,45) (61,45) (61,45) (61,45) (61,45) (61,45) (61,45) (61,45) (61,45) (61,45) (61,45) (61,45) (61,45) (61,45) (61,45) (61,45) (61,45) (61,45) (61,45) (61,45) (61,45) (61,45) (61,45) (61,45) (61,45) (61,45) (61,45) (61,45) (61,45) (61,45) (61,45) (61,45) (61,45) (61,45) (61,45) (61,45) (61,45) (61,45) (61,45) (61,45) (61,45) (61,45) (61,45) (61,45) (61,45) (61,45) (61,45) (61,45) (61,45) (61,45) (61,45) (61,45) (61,45) (61,45) (61,45) (61,45) (61,45) (61,45) (61,45) (61,45) (61,45) (61,45) (61,45) (61,45) (61,45) (61,45) (61,45) (61,45) (61,45) (61,45) (61,45) (61,45) (61,45) (61,45) (61,45) (61,45) (61,45) (61,45) (61,45) (61,45) (61,45) (61,45) (61,45) (61,45) (61,45) (61,45) (61,45) (61,45) (61,45) (61,45) (61,45) (61,45) (61,45) (61,45) (61,45) (61,45) (61,45) (61,45) (61,45) (61,45) (61,45) (61,45) (61,45) (61,45) (61,45) (61,45) (61,45) (61,45) (61,45) (61,45) (61,45) (61,45) (61,45) (61,45) (61,45) (61,45) (61,45) (61,45) (61,45) (61,45) (61,45) (61,45) (61,45) (61,45) (61,45) (61,45) (61,45) (61,45) (61,45) (61,45) (61,45) (61,45) (61,45) (61,45) (61,45) (61,45) (61,45) (61,45) (61,45) (61,45) (61,45) (61,45) (61,45) (61,45) (61,45) (61,45) (61,45) (61,45) (61,45) (61,45) (61,45) (61,45) (61,45) (61,45) (61,45) (61,45) (61,45) (61,45) (61,45) (61,45) (61,45) (61,45) (61,45) (61,45) (61,45) (61,45) (61,45) (61,45) (61,45) (61,45) (61,45) (61,45) (61,45) (61,45) (61,45) (61,45) (61,45) (61,45) (61,45) (61,45) (61,45) (61,45) (61,45) (61,45) (61,45) (61,45) (61,45) (61,45) (61,45) (61,45) (61,45) (61,45) (61,45) (61,45) (61,45) (61,45) (61,45) (61,45) (61,45) (61,45) (61,45) (61,45) (61,45) (61,45) (61,45) (61,45) (61,45) (61,45) (61,45) (61,45) (61,45) (61,45) (61,45) (61,45) (61,45) (61,45) (61,45) (61,45) (61,45) (61,45) (61,45) (61,45) (61,45) (61,45) (61,45) (61,45) (61,45) (61,45) (61,45		MM-7 MAA-4 J-12 J-12 M-6 M-7 M-7 M-7 M-7 M-12 M-12 M-12 M-12 M-12 M-12 M-12 M-13 M-13 M-13 M-13 M-13 M-13		——————————————————————————————————————
28.374 H12 H140.24 H132.24 H140.24 H14	TTE-NORD 13,480 13,480 13,480 13,480 13,580 13,500 12,500 13,500 13,500 13,500 11,500 11,780 11,780 11,780 12,100 12,100 13,000 11,780 11,780 12,100 13,000 11,780 11,780 12,100 12,100 13,000 14,380 15,800 15,800 15,800 15,800 15,800 15,800 15,800 15,800 15,800 15,800 15,800 15,800 15,800 15,800 15,800 15,800 15,800 15,800 15,800 15,800 15,800 15,800 15,800 15,800 15,800 15,800 15,800 15,800 15,800 15,800 15,800 15,800 15,800 15,800 15,800 15,800 15,800 15,800 15,800 15,800 15,800 15,800 15,800 15,800 15,800 15,800 15,800 15,800 15,800 15,800 15,800 15,800 15,800 15,800 15,800 15,800 15,800 15,800 15,800 15,800 15,800 15,800 15,800 15,800 15,800 15,800 15,800 15,800 15,800 15,800 15,800 15,800 15,800 15,800 15,800 15,800 15,800 15,800 15,800 15,800 15,800 15,800 15,800 15,800 15,800 15,800 15,800 15,800 15,800 15,800 15,800 15,800 15,800 15,800 15,800 15,800 15,800 15,800 15,800 15,800 15,800 15,800 15,800 15,800 15,800 15,800 15,800 15,800 15,800 15,800 15,800 15,800 15,800 15,800 15,800 15,800 15,800 15,800 15,800 15,800 15,800 15,800 15,800 15,800 15,800 15,800 15,800 15,800 15,800 15,800 15,800 15,800 15,800 15,800 15,800 15,800 15,800 15,800 15,800 15,800 15,800 15,800 15,800 15,800 15,800 15,800 15,800 15,800 15,800 15,800 15,800 15,800 15,800 15,800 15,800 15,800 15,800 15,800 15,800 15,800 15,800 15,800 15,800 15,800 15,800 15,800 15,800 15,800 15,800 15,800 15,800 15,800 15,800 15,800 15,800 15,800 15,800 15,800 15,800 15,800 15,800 15,800 15,800 15,800 15,800 15,800 15,800 15,800 15,800 15,800 15,800 15,800 15,800 15,800 15,800 15,800 15,800 15,800 15,800 15,800 15,800 15,800 15,800 15,800 15,800 15,800 15,800 15,800 15,800 15,800 15,800 15,800 15,800 15,800 15,800 15,800 15,800 15,800 15,800 15,800 15,800 15,800 15,800 15,800 15,800 15,800 15,800 15,800 15,800 15,800 15,800 15,800 15,800 15,800 15,800 15,800 15,800 15,800 15,800 15,800 15,800 15,800 15,800 15,800 15,800 15,800 15,800 15,800 15,800 15,800 15,800 15,800 15,800 15,800 15,800 15,800 15,800 15,800 15,800 15,800 15,800 15,800 15,800 15,800		112		H
1,000 1,100 1,100 1,100 1,100 1,100 1,100 1,100 1,100 1,100 1,100 1,100 1,100 1,100 1,100 1,100 1,100 1,100 1,100 1,100 1,100 1,100 1,100 1,100 1,100 1,100 1,100 1,100 1,100 1,100 1,100 1,100 1,100 1,100 1,100 1,100 1,100 1,100 1,100 1,100 1,100 1,100 1,100 1,100 1,100 1,100 1,100 1,100 1,100 1,100 1,100 1,100 1,100 1,100 1,100 1,100 1,100 1,100 1,100 1,100 1,100 1,100 1,100 1,100 1,100 1,100 1,100 1,100 1,100 1,100 1,100 1,100 1,100 1,100 1,100 1,100 1,100 1,100 1,100 1,100 1,100 1,100 1,100 1,100 1,100 1,100 1,100 1,100 1,100 1,100 1,100 1,100 1,100 1,100 1,100 1,100 1,100 1,100 1,100 1,100 1,100 1,100 1,100 1,100 1,100 1,100 1,100 1,100 1,100 1,100 1,100 1,100 1,100 1,100 1,100 1,100 1,100 1,100 1,100 1,100 1,100 1,100 1,100 1,100 1,100 1,100 1,100 1,100 1,100 1,100 1,100 1,100 1,100 1,100 1,100 1,100 1,100 1,100 1,100 1,100 1,100 1,100 1,100 1,100 1,100 1,100 1,100 1,100 1,100 1,100 1,100 1,100 1,100 1,100 1,100 1,100 1,100 1,100 1,100 1,100 1,100 1,100 1,100 1,100 1,100 1,100 1,100 1,100 1,100 1,100 1,100 1,100 1,100 1,100 1,100 1,100 1,100 1,100 1,100 1,100 1,100 1,100 1,100 1,100 1,100 1,100 1,100 1,100 1,100 1,100 1,100 1,100 1,100 1,100 1,100 1,100 1,100 1,100 1,100 1,100 1,100 1,100 1,100 1,100 1,100 1,100 1,100 1,100 1,100 1,100 1,100 1,100 1,100 1,100 1,100 1,100 1,100 1,100 1,100 1,100 1,100 1,100 1,100 1,100 1,100 1,100 1,100 1,100 1,100 1,100 1,100 1,100 1,100 1,100 1,100 1,100 1,100 1,100 1,100 1,100 1,100 1,100 1,100 1,100 1,100 1,100 1,100 1,100 1,100 1,100 1,100 1,100 1,100 1,100 1,100 1,10	TE-NORD 13,480 TE-NORD 22,689 38,052 22,794 22,879 23,794 22,879 23,120 23,120 23,120 23,120 23,120 23,120 23,120 24,639 25,120 25,120 25,120 25,120 25,120 25,120 25,120 25,120 25,120 25,120 25,120 25,120 25,120 25,120 25,120 25,120 25,120 25,120 25,120 25,120 25,120 25,120 25,120 25,120 25,120 25,120 25,120 25,120 25,120 25,120 25,120 25,120 25,120 25,120 25,120 25,120 25,120 25,120 25,120 25,120 25,120 25,120 25,120 25,120 25,120 25,120 25,120 25,120 25,120 25,120 25,120 25,120 25,120 25,120 25,120 25,120 25,120 25,120 25,120 25,120 25,120 25,120 25,120 25,120 25,120 25,120 25,120 25,120 25,120 25,120 25,120 25,120 25,120 25,120 25,120 25,120 25,120 25,120 25,120 25,120 25,120 25,120 25,120 25,120 25,120 25,120 25,120 25,120 25,120 25,120 25,120 25,120 25,120 25,120 25,120 25,120 25,120 25,120 25,120 25,120 25,120 25,120 25,120 25,120 25,120 25,120 25,120 25,120 25,120 25,120 25,120 25,120 25,120 25,120 25,120 25,120 25,120 25,120 25,120 25,120 25,120 25,120 25,120 25,120 25,120 25,120 25,120 25,120 25,120 25,120 25,120 25,120 25,120 25,120 25,120 25,120 25,120 25,120 25,120 25,120 25,120 25,120 25,120 25,120 25,120 25,120 25,120 25,120 25,120 25,120 25,120 25,120 25,120 25,120 25,120 25,120 25,120 25,120 25,120 25,120 25,120 25,120 25,120 25,120 25,120 25,120 25,120 25,120 25,120 25,120 25,120 25,120 25,120 25,120 25,120 25,120 25,120 25,120 25,120 25,120 25,120 25,120 25,120 25,120 25,120 25,120 25,120 25,120 25,120 25,120 25,120 25,120 25,120 25,120 25,120 25,120 25,120 25,120 25,120 25,120 25,120 25,120 25,120 25,120 25,120 25,120 25,120 25,120 25,120 25,120 25,120 25,120 25,120 25,120 25,120 25,120 25,120 25,120 25,120 25,120 25,120 25,120 25,120 25,120 25,120 25,120 25,120 25,120 25,120 25,120 25,120 25,120 25,120 25,120 25,120 25,120 25,120 25,120 25,120 25,120 25,120 25,120 25,120 25,120 25,120 25,120 25,120 25,120 25,120 25,120 25,120 25,120 25,120 25,120 25,120 25,120 25,120 25,120 25,120 25,120 25,120 25,120 25,120 25,120 25,120 25,120 25,120 25,120 25,120 25,120 25,120 25,120 25,120 25,120 25,120		X-6-1-1-1-1-1-1-1-1-1-1-1-1-1-1-1-1-1-1-	a Possible. Les Monthis. 14-13 a Paraille, Rancuraskia, 4,887 a Paraille, Rancuraskia, 4,887 a Sarre, Abibb-Choest, 8,345 a Sarre, Abibb-Choest, 8,345 a Toutue, Le Haurenfrides, 1,170 a Labelle, Les Laurenfrides, 1,170 a Lac-Bauport, Le Mocquee-Carlier, 3,713 a Callerbrinin, Les Elecheninis, 2,488 a Callerbrinin, Les Recheninis, 2,488 a Callerbrinin, Les Recheninis, 2,488 a Caller Argeneriui, 1,483 a Caller Argeneriui, 1,485 a Caller Argeneriui, 1,485 a Caller Argeneriui, 1,485 a Caller Argeneriui, 2,995 a Laurier-Station, Lothinier-Labelle, 2,999 a Lavail, Lavail, 390,393 a Lavail Lavail, 30,393 a Lavail Lavail, 590,691 a Ranchinier Lavail, 584 a Lavail Lavail, 586 a Ranchinier Lavail, 584 a Lavail Lavail, 580,803 a Ranchinier Lavail, 584 a Ranchinier Lavail 580,389 a Ranchinier Lavail 584 a Ranchinier Lavail 580,581 a Ra	X + 1 + 2 + 3 + 3 + 3 + 3 + 3 + 3 + 3 + 3 + 3
15,000 1,100 1,100 1,100 1,100 1,100 1,100 1,100 1,100 1,100 1,100 1,100 1,100 1,100 1,100 1,100 1,100 1,100 1,100 1,100 1,100 1,100 1,100 1,100 1,100 1,100 1,100 1,100 1,100 1,100 1,100 1,100 1,100 1,100 1,100 1,100 1,100 1,100 1,100 1,100 1,100 1,100 1,100 1,100 1,100 1,100 1,100 1,100 1,100 1,100 1,100 1,100 1,100 1,100 1,100 1,100 1,100 1,100 1,100 1,100 1,100 1,100 1,100 1,100 1,100 1,100 1,100 1,100 1,100 1,100 1,100 1,100 1,100 1,100 1,100 1,100 1,100 1,100 1,100 1,100 1,100 1,100 1,100 1,100 1,100 1,100 1,100 1,100 1,100 1,100 1,100 1,100 1,100 1,100 1,100 1,100 1,100 1,100 1,100 1,100 1,100 1,100 1,100 1,100 1,100 1,100 1,100 1,100 1,100 1,100 1,100 1,100 1,100 1,100 1,100 1,100 1,100 1,100 1,100 1,100 1,100 1,100 1,100 1,100 1,100 1,100 1,100 1,100 1,100 1,100 1,100 1,100 1,100 1,100 1,100 1,100 1,100 1,100 1,100 1,100 1,100 1,100 1,100 1,100 1,100 1,100 1,100 1,100 1,100 1,100 1,100 1,100 1,100 1,100 1,100 1,100 1,100 1,100 1,100 1,100 1,100 1,100 1,100 1,100 1,100 1,100 1,100 1,100 1,100 1,100 1,100 1,100 1,100 1,100 1,100 1,100 1,100 1,100 1,100 1,100 1,100 1,100 1,100 1,100 1,100 1,100 1,100 1,100 1,100 1,100 1,100 1,100 1,100 1,100 1,100 1,100 1,100 1,100 1,100 1,100 1,100 1,100 1,100 1,100 1,100 1,100 1,100 1,100 1,100 1,100 1,100 1,100 1,100 1,100 1,100 1,100 1,100 1,100 1,100 1,100 1,100 1,100 1,100 1,100 1,100 1,100 1,100 1,100 1,100 1,100 1,100 1,100 1,100 1,100 1,100 1,100 1,100 1,100 1,100 1,100 1,100 1,100 1,100 1,100 1,100 1,100 1,100 1,100 1,100 1,100 1,100 1,100 1,100 1,100 1,100 1,1	7TE-NORD		X-6	La Prairie, Roussillon, 17,128 La Saira, Abildho-Coast, 6,345 La Tudue, Le Haur-Coast, 6,345 La Tudue, Le Haur-Coast, 6,345 Lac-Baebupor, La Adrogae-Carlier, 3,13 Lac-Baebupor, La Corrier, 5,48 Lachenier, Les Moulins, 18,489 Lachenier, Les Moulins, 13,489 Lachenier, Les Productor, 2,999 Laurier, Saint-Lean-Est, 1,354 Laurier, Sation, Lothinier, 2,399 Laval, Laval, 380,393 Laval, Laval, 380,393 Laval, Faron, 380,393	H
1,15,899 CC-4 Millor 1,15,891 CC-5 Millor 1,15,919 Millor 1,15,9	7TE-NORD 12 684 7TE-NORD 12 684 72 794 72 37 94 72 37 94 72 37 94 72 36 77 72 36 77 72 36 77 72 36 77 72 36 77 72 36 77 72 36 77 72 36 77 72 36 77 72 36 77 72 36 77 72 36 77 72 36 77 72 36 77 72 36 77 72 36 77 72 36 77 72 36 77 72 36 77 72 36 77 72 36 77 72 36 77 72 36 77 72 36 77 72 36 77 72 36 77 72 36 77 72 36 77 72 36 77 72 36 77 72 36 77 72 36 77 72 36 77 72 36 77 72 36 77 72 36 77 72 36 77 72 36 77 72 36 77 72 36 77 72 72 72 72 72 72 72 72 72 72 72 72 72 72 72 72 72 72 72 72 72 72 72 72 72 72 72 72 72 72 72 72 72 72 72 72 72 72 72 72 72 72 72 72 72 72 72 72 72 72 72 72 72 72 72 72 72 72 72 72 72 72 72 72 72 72 72 72 72 72 72 72 72 72 72 72 72 72 72 72 72 72 72 72 72 72 72 72 72 72 72 72 72 72 72 72 72 72 72 72 72 72 72 72 72 72 72 72 72 72 72 72 72 72 72 72 72 72 72 72 72 72 72 72 72 72 72 72 72 72 72 72 72 72 72 72 72 72 72 72 72 72 72 72 72 72 72 72 72 72 72 72 72 72 72 72 72 72 72 72 72 72 72 72 72 72 72 72 72 72 72 72 72 72 72 72 72 72 72 72 72 72 72 72 72 72 72 72 72 72 72 72 72 72 72 72 72 72 72 72 72 72 72 72 72 72 72 72 72 72 72 72 72 72 72 72 72 72 72 72 72 72 72 72 72 72 72 72 72 72 72 72 72 72 72 72 72 72 72 72 72 72 72 72 72 72 72 72 72 72 72 72 72 72 72 72 72 72 72 72 72 72 72 72 72 72 72 72 72 72 72 72 72 72 72 72 72 72 72 72 72 72 72 72 72 72 72 72 72 72 72 72 72 72 72 72 72 72 72 72 72 72 72 72 72 72 72 72 72 72 72 72 72 72 72 72 72 72 72 72 72 72 72 72 72 72 72 72 72 72 72 72 72 72 72 72 72 72 72 72 72 72 72 72 72 72 72 72 72 72 72 72 72 72 72 72 72 72 72 72 72 72 72 72 72 72 72 72 72 72 72 72 72 72 72 72 72 72 72 72 72 72 72 72 72 72 72 72 72 72 72 72 72 72 72 72 72 72 72 72 72 72 72 72 72 72 72 72 72 72 72 72 72 72 72 72 72 72 72 72 72 72 72 72 72 72 72 72 72 72 72 72 72 72 72 72 72 72 72 72 72 72 72 72 72 72 72 72 72 72 72 72 72 72 72 72 72 72 72 72 72 72 72 72 72 72 72 72 72 72 72 72 72 72 72 72 72 72 72 72 72 72 72 72 72 72 72 72 72 72 72 72 72 72 72 72 72 72 72 72 72 72 72 72 72 72 72 72 72 72 72 72 72 72 72 72 72 72 72 72 72 72 72 72 72 72 72 72 72 72 72 72 72 72 72 72 72 72 72 72		DD-6	La Sarre, Altithi-Ouest, 8,345 La Tuque, Le Hauchsain-Maurice, 12,102 Labelle, Les Laurentides, 1,170 Lac-Bachel, Les Laurentides, 1,170 Lac-Bachel, La Jacques-Carlier, 3,14 Lac-Benen, Rome-Massiquoi, 5,073 Lac-Bernen, Rome-Massiquoi, 5,073 Lac-Bernen, Les Echemins, 2,488 Lachenale, Les Moulins, 18,489 Lachenale, Les Moulins, 18,489 Lachenale, Les Moulins, 18,489 Lachenale, Le Muchheleu, 1564 Lachenale, Le Haurenthelleu, 1,186 Lachenale, Le Harrichelleu, 1564 Lachenompton, Lascompton, 1,186 Lascompton, Lascompton, 1,186 Lascompton, Lascompton, 1,186 Lascompton, Lascompton, 1,186 Lascompton, Lascompton, 1,186 Laurentides, Montcain, 2,703 Laurentides, Montcain, 2,703 Laval, Lavel, 330,383 Laval, Lavel, 330,383 Lavallae, Puncysier, 1,354	H-1-1-1-1-1-1-1-1-1-1-1-1-1-1-1-1-1-1-1
1,000 1,000 1,000 1,000 1,000 1,000 1,000 1,000 1,000 1,000 1,000 1,000 1,000 1,000 1,000 1,000 1,000 1,000 1,000 1,000 1,000 1,000 1,000 1,000 1,000 1,000 1,000 1,000 1,000 1,000 1,000 1,000 1,000 1,000 1,000 1,000 1,000 1,000 1,000 1,000 1,000 1,000 1,000 1,000 1,000 1,000 1,000 1,000 1,000 1,000 1,000 1,000 1,000 1,000 1,000 1,000 1,000 1,000 1,000 1,000 1,000 1,000 1,000 1,000 1,000 1,000 1,000 1,000 1,000 1,000 1,000 1,000 1,000 1,000 1,000 1,000 1,000 1,000 1,000 1,000 1,000 1,000 1,000 1,000 1,000 1,000 1,000 1,000 1,000 1,000 1,000 1,000 1,000 1,000 1,000 1,000 1,000 1,000 1,000 1,000 1,000 1,000 1,000 1,000 1,000 1,000 1,000 1,000 1,000 1,000 1,000 1,000 1,000 1,000 1,000 1,000 1,000 1,000 1,000 1,000 1,000 1,000 1,000 1,000 1,000 1,000 1,000 1,000 1,000 1,000 1,000 1,000 1,000 1,000 1,000 1,000 1,000 1,000 1,000 1,000 1,000 1,000 1,000 1,000 1,000 1,000 1,000 1,000 1,000 1,000 1,000 1,000 1,000 1,000 1,000 1,000 1,000 1,000 1,000 1,000 1,000 1,000 1,000 1,000 1,000 1,000 1,000 1,000 1,000 1,000 1,000 1,000 1,000 1,000 1,000 1,000 1,000 1,000 1,000 1,000 1,000 1,000 1,000 1,000 1,000 1,000 1,000 1,000 1,000 1,000 1,000 1,000 1,000 1,000 1,000 1,000 1,000 1,000 1,000 1,000 1,000 1,000 1,000 1,000 1,000 1,000 1,000 1,000 1,000 1,000 1,000 1,000 1,000 1,000 1,000 1,000 1,000 1,000 1,000 1,000 1,000 1,000 1,000 1,000 1,000 1,000 1,000 1,000 1,000 1,000 1,000 1,000 1,000 1,000 1,000 1,000 1,000 1,000 1,000 1,000 1,000 1,000 1,000 1,000 1,000 1,000 1,000 1,000 1,000 1,000 1,000 1,000 1,000 1,000 1,000 1,00	22,689 23,053 23,057 23,074 22,074 22,077 22,077 22,077 22,077 22,077 22,077 22,077 22,077 22,077 22,077 22,077 22,077 22,077 22,077 22,077 22,077 22,077 22,077 22,077 22,077 22,077 22,077 22,077 22,077 22,077 22,077 22,077 22,077 22,077 22,077 22,077 22,077 22,077 22,077 22,077 22,077 22,077 22,077 22,077 22,077 22,077 22,077 22,077 22,077 22,077 22,077 22,077 22,077 22,077 22,077 22,077 22,077 22,077 22,077 22,077 22,077 22,077 22,077 22,077 22,077 22,077 22,077 22,077 22,077 22,077 22,077 22,077 22,077 22,077 22,077 22,077 22,077 22,077 22,077 22,077 22,077 22,077 22,077 22,077 22,077 22,077 22,077 22,077 22,077 22,077 22,077 22,077 22,077 22,077 22,077 22,077 22,077 22,077 22,077 22,077 22,077 22,077 22,077 22,077 22,077 22,077 22,077 22,077 22,077 22,077 22,077 22,077 22,077 22,077 22,077 22,077 22,077 22,077 22,077 22,077 22,077 22,077 22,077 22,077 22,077 22,077 22,077 22,077 22,077 22,077 22,077 22,077 22,077 22,077 22,077 22,077 22,077 22,077 22,077 22,077 22,077 22,077 22,077 22,077 22,077 22,077 22,077 22,077 22,077 22,077 22,077 22,077 22,077 22,077 22,077 22,077 22,077 22,077 22,077 22,077 22,077 22,077 22,077 22,077 22,077 22,077 22,077 22,077 22,077 22,077 22,077 22,077 22,077 22,077 22,077 22,077 22,077 22,077 22,077 22,077 22,077 22,077 22,077 22,077 22,077 22,077 22,077 22,077 22,077 22,077 22,077 22,077 22,077 22,077 22,077 22,077 22,077 22,077 22,077 22,077 22,077 22,077 22,077 22,077 22,077 22,077 22,077 22,077 22,077 22,077 22,077 22,077 22,077 22,077 22,077 22,077 22,077 22,077 22,077 22,077 22,077 22,077 22,077 22,077 22,077 22,077 22,077 22,077 22,077 22,077 22,077 22,077 22,077 22,077 22,077 22,077 22,077 22,077 22,077 22,077 22,077 22,077 22,077 22,077 22,077 22,077 22,077 22,077 22,077 22,077 22,077 22,077 22,077 22,077 22,077 22,077 22,077 22,077 22,077 22,077 22,077 22,077 22,077 22,077 22,077 22,077 22,077 22,077 22,077 22,077 22,077 22,077 22,077 22,077 22,077 22,077 22,077 22,077 22,077 22,077 22,077 22,077 22,077 22,077 22,077 22,077 22,077 22,077 22,077 22,077 22,077 22,077 22		X-7 X-7 X-7 X-7 X-7 X-6 EE-14 EE-14 EE-14 B-8 EE-14 A-8 EE-14 A-8 EE-14 A-8 EE-14 A-15 EE-14 EE-14 EE-14 EE-14 EE-14 EE-14 EE-14 EE-14 EE-14 EE-14 EE-14 EE-14 EE-16 EE-16 EE-17 EE-17 EE-18 EE-18 EE-18 EE-18 EE-18 EE-18 EE-18 EE-18 EE-18 EE-18 EE-18 EE-18 EE-18 EE-18 EE-18 EE-18 EE-18 EE-18 EE-18 EE-18 EE-18 EE-18 EE-18 EE-18 EE-18 EE-18 EE-18 EE-18 EE-18 EE-18 EE-18 EE-18 EE-18 EE-18 EE-18 EE-18 EE-18 EE-18 EE-18 EE-18 EE-18 EE-18 EE-18 EE-18 EE-18 EE-18 EE-18 EE-18 EE-18 EE-18 EE-18 EE-18 EE-18 EE-18 EE-18 EE-18 EE-18 EE-18 EE-18 EE-18 EE-18 EE-18 EE-18 EE-18 EE-18 EE-18 EE-18 EE-18 EE-18 EE-18 EE-18 EE-18 EE-18 EE-18 EE-18 EE-18 EE-18 EE-18 EE-18 EE-18 EE-18 EE-18 EE-18 EE-18 EE-18 EE-18 EE-18 EE-18 EE-18 EE-18 EE-18 EE-18 EE-18 EE-18 EE-18 EE-18 EE-18 EE-18 EE-18 EE-18 EE-18 EE-18 EE-18 EE-18 EE-18 EE-18 EE-18 EE-18 EE-18 EE-18 EE-18 EE-18 EE-18 EE-18 EE-18 EE-18 EE-18 EE-18 EE-18 EE-18 EE-18 EE-18 EE-18 EE-18 EE-18 EE-18 EE-18 EE-18 EE-18 EE-18 EE-18 EE-18 EE-18 EE-18 EE-18 EE-18 EE-18 EE-18 EE-18 EE-18 EE-18 EE-18 EE-18 EE-18 EE-18 EE-18 EE-18 EE-18 EE-18 EE-18 EE-18 EE-18 EE-18 EE-18 EE-18 EE-18 EE-18 EE-18 EE-18 EE-18 EE-18 EE-18 EE-18 EE-18 EE-18 EE-18 EE-18 EE-18 EE-18 EE-18 EE-18 EE-18 EE-18 EE-18 EE-18 EE-18 EE-18 EE-18 EE-18 EE-18 EE-18 EE-18 EE-18 EE-18 EE-18 EE-18 EE-18 EE-18 EE-18 EE-18 EE-18 EE-18 EE-18 EE-18 EE-18 EE-18 EE-18 EE-18 EE-18 EE-18 EE-18 EE-18 EE-18 EE-18 EE-18 EE-18 EE-18 EE-18 EE-18 EE-18 EE-18 EE-18 EE-18 EE-18 EE-18 EE-18 EE-18 EE-18 EE-18 EE-18 EE-18 EE-18 EE-18 EE-18 EE-18 EE-18 EE-18 EE-18 EE-18 EE-18 EE-18 EE-18 EE-18 EE-18 EE-18 EE-18 EE-18 EE-18 EE-18 EE-18 EE-18 EE-18 EE-18 EE-18 EE-18 EE-18 EE-18 EE-18 EE-18 EE-18 EE-18 EE-18 EE-18 EE-18 EE-18 EE-18 EE-18 EE-18 EE-18 EE-18 EE-18 EE	La Tuque, Le Fraucksin-Maurice, 12,102 Tabelle, Les Laurenfrides, 1,170 Tabelle, Les Laurenfrides, 1,170 Tabelle, Les Laurenfrides, 1,170 Tabelle, Les Laurenfrides, 1,170 Tabellerine, Le Sachenser, 2,488 Tabellerine, Les Moulins, 18,489 Tachenie, Les Moulins, 18,489 Tachenie, Les Moulins, 18,489 Tachenie, Les Moulins, 18,89 Tachenie, Les Moulins, 18,89 Tachenie, Les Moulins, 18,89 Tachenie, Le Grant, 5,894 Tachenie, Le Grant, 5,894 Tachenie, Le Grant, 5,894 Tachenie, Le Flord-Richeller, 1,354 Tachenie, Le Fjord-Gu-Saguenay, 4,815 Taurier, Saint-Jean-Est, 1,384 Taurier, Sation, Lothinier, 2,399 Laurier, Sation, Lothinier, 2,399 Laurier, Sation, Lothinier, 2,399 Taval, Lavel, 330,389 Taval, Faron, 5,6281	H 1 1 1 1 1 1 1 1 1 1 1 1 1 1 1 1 1 1 1
19,569 X-3 X	22 053 22 794 22 794 23 794 23 794 23 794 23 795 23 677 25 677 25 677 25 677 25 677 25 677 25 677 25 677 25 677 25 677 25 677 25 677 25 677 25 677 25 677 25 677 25 677 25 677 25 677 25 677 25 18 72 25 18 72 25 18 72 25 18 72 25 18 72 25 18 72 25 18 72 25 18 72 25 18 72 25 18 72 25 18 72 25 18 72 25 18 72 25 18 72 25 18 72 25 18 72 25 18 72 25 18 72 25 18 72 25 18 72 25 18 72 25 18 72 25 18 72 25 18 72 25 18 72 25 18 72 25 18 72 25 18 72 25 18 72 25 18 72 25 18 72 25 18 72 25 18 72 25 18 72 25 18 72 25 18 72 25 18 72 25 18 72 25 18 72 25 18 72 25 18 72 25 18 72 25 18 72 25 18 72 25 18 72 25 18 72 25 18 72 25 18 72 25 18 72 25 18 72 25 18 72 25 18 72 25 18 72 25 18 72 25 18 72 25 18 72 25 18 72 25 18 72 25 18 72 25 18 72 25 18 72 25 18 72 25 18 72 25 18 72 25 18 72 25 18 72 25 18 72 25 18 72 25 18 72 25 18 72 25 18 72 25 18 72 25 18 72 25 18 72 25 18 72 25 18 72 25 18 72 25 18 72 25 18 72 25 18 72 25 18 72 25 18 72 25 18 72 25 18 72 25 18 72 25 18 72 25 18 72 25 18 72 25 18 72 25 18 72 25 18 72 25 18 72 25 18 72 25 18 72 25 18 72 25 18 72 25 18 72 25 18 72 25 18 72 25 18 72 25 18 72 25 18 72 25 18 72 25 18 72 25 18 72 25 18 72 25 18 72 25 18 72 25 18 72 25 18 72 25 18 72 25 18 72 25 18 72 25 18 72 25 18 72 25 18 72 25 18 72 25 18 72 25 18 72 25 18 72 25 18 72 25 18 72 25 18 72 25 18 72 25 18 72 25 18 72 25 18 72 25 18 72 25 18 72 25 18 72 25 18 72 25 18 72 25 18 72 25 18 72 25 18 72 25 18 72 25 18 72 25 18 72 25 18 72 25 18 72 25 18 72 25 18 72 25 18 72 25 18 72 25 18 72 25 18 72 25 18 72 25 18 72 25 18 72 25 18 72 25 18 72 25 18 72 25 18 72 25 18 72 25 18 72 25 18 72 25 18 72 25 18 72 25 18 72 25 18 72 25 18 72 25 18 72 25 18 72 25 18 72 25 18 72 25 18 72 25 18 72 25 18 72 25 18 72 25 18 72 25 18 72 25 18 72 25 18 72 25 18 72 25 18 72 25 18 72 25 18 72 25 18 72 25 18 72 25 18 72 25 18 72 25 18 72 25 18 72 25 18 72 25 18 72 25 18 72 25 18 72 25 18 72 25 18 72 25 18 72 25 18 72 25 18 72 25 18 72 25 18 72 25 18 72 25 18 72 25 18 72 25 18 72 25 18 72 25 18 72 25 18 72 25 18 72 25 18 72 25 18 72 25 18 72 25 18 72 25		X-7 CC-7 C	Labelle, Les Laurenrides, 1,170 Labelle, Les Laurenrides, 1,170 Lac-Beauport, Le Jecques-Carlier, 3,14 Lac-Beauport, Le Jecques-Carlier, 3,14 Lac-Berone Brome-Missiaguoi, 5,073 Lac-Etchenin, Les Etchenins, 2,488 Lac-Etchenin, Les Etchenins, 2,488 Lac-Etchenin, Les Ficherins, 18,489 Lac-Etchenin, Le Ficherins, 18,644 Lacolie, Le Hauf-Korbelleu, 15,644 Lacomorpier, Le Princherleu, 1,564 Lacomorpier, Le Princherleu, 1,186 Lasomorpier, Les Annier, Labelle, 2,085 L'Asomorpier, Les Annier, Labelle, 2,085 L'Asomorpier, L'Asomorpier, 1,186 Laurier-Station, Lothinière, 2,999 Laval, Laval, 330,383 Levalitre, Le Piord-U-Sagareny, 4,815 Laurier-Station, Lothinière, 2,999 Laval, Laval, 330,383 Levalitre, Polytier, 8,681 Levalitre, Putrus, 8,681 Levalitr	CC3 CC3 CC3 CC3 CC3 CC3 CC3 CC3 CC3 CC3
19,883 J12 MORE 19,874 G1-13 MORE 19,875 G1-14 MORE 19,875	22.794 23.673 23.673 23.673 22.677 22.677 22.677 22.677 22.677 22.677 22.677 22.677 22.677 22.677 22.677 22.677 22.677 22.677 22.677 22.677 22.677 22.677 22.677 22.677 22.677 22.677 22.677 22.677 22.677 22.677 22.677 22.677 22.677 22.677 22.677 22.677 22.677 22.677 22.677 22.677 22.677 22.677 22.677 22.677 22.677 22.677 22.677 22.677 22.677 22.677 22.677 22.677 22.677 22.677 22.677 22.677 22.677 22.677 22.677 22.677 22.677 22.677 22.677 22.677 22.677 22.677 22.677 22.677 22.677 22.677 22.677 22.677 22.677 22.677 22.677 22.677 22.677 22.677 22.677 22.677 22.677 22.677 22.677 22.677 22.677 22.677 22.677 22.677 22.677 22.677 22.677 22.677 22.677 22.677 22.677 22.677 22.677 22.677 22.677 22.677 22.677 22.677 22.677 22.677 22.677 22.677 22.677 22.677 22.677 22.677 22.677 22.677 22.677 22.677 22.677 22.677 22.677 22.677 22.677 22.677 22.677 22.677 22.677 22.677 22.677 22.677 22.677 22.677 22.677 22.677 22.677 22.677 22.677 22.677 22.677 22.677 22.677 22.677 22.677 22.677 22.677 22.677 22.677 22.677 22.677 22.677 22.677 22.677 22.677 22.677 22.677 22.677 22.677 22.677 22.677 22.677 22.677 22.677 22.677 22.677 22.677 22.677 22.677 22.677 22.677 22.677 22.677 22.677 22.677 22.677 22.677 22.677 22.677 22.677 22.677 22.677 22.677 22.677 22.677 22.677 22.677 22.677 22.677 22.677 22.677 22.677 22.677 22.677 22.677 22.677 22.677 22.677 22.677 22.677 22.677 22.677 22.677 22.677 22.677 22.677 22.677 22.677 22.677 22.677 22.677 22.677 22.677 22.677 22.677 22.677 22.677 22.677 22.677 22.677 22.677 22.677 22.677 22.677 22.677 22.677 22.677 22.677 22.677 22.677 22.677 22.677 22.677 22.677 22.677 22.677 22.677 22.677 22.677 22.677 22.677 22.677 22.677 22.677 22.677 22.677 22.677 22.677 22.677 22.677 22.677 22.677 22.677 22.677 22.677 22.677 22.677 22.677 22.677 22.677 22.677 22.677 22.677 22.677 22.677 22.677 22.677 22.677 22.677 22.677 22.677 22.677 22.677 22.677 22.677 22.677 22.677 22.677 22.677 22.677 22.677 22.677 22.677 22.677 22.677 22.677 22.677 22.677 22.677 22.677 22.677 22.677 22.677 22.677 22.677 22.677 22.677 22.677 22		CC-7 CC-7 C-14 C-14 C-14 C-14 C-13 C-15 C-15 C-15 C-17 C-13 C-17 C-17 C-17 C-17 C-17 C-17 C-17 C-17	Lac-au-Sauron, La Matigoddia, 1314 Lac-Baubort, La Jacquee-Carlier, 3/13 Lac-Baubort, La Jacquee-Carlier, 3/13 Lac-Baubort, La Jacquee-Carlier, 3/13 Lac-Barbani, Lac-Berbanini, 2,488 Lachenaie, Les Moulins, 18,489 Lachenaie, Les Moulins, 18,489 Lachenaie, Les Moulins, 18,649 Lachenaie, Le Granit, 5864 Lacolle, Le Haut-Richeleu, 15,54 Lacomption, L'Asconption, 1,1366 L'Asconption, Aincine-Lacolle, 2,085 L'Asconption, L'Asconption, 1,1366 L'Asconption, L'Asconption, 1,1366 Laterritee, Le Fjord-du-Sagueray, 4,815 Laurier-Station, Lothinière, 2,399 Laval, Lavel, 330,383 Laval, Lavel, 330,383 Laval, Lavel, 350,383	CC-3
1986 1986 1986 1986 1986 1986 1986 1986 1986 1986 1986 1986 1986 1986 1986 1986 1986 1986 1986 1986 1986 1986 1986 1986 1986 1986 1986 1986 1986 1986 1986 1986 1986 1986 1986 1986 1986 1986 1986 1986 1986 1986 1986 1986 1986 1986 1986 1986 1986 1986 1986 1986 1986 1986 1986 1986 1986 1986 1986 1986 1986 1986 1986 1986 1986 1986 1986 1986 1986 1986 1986 1986 1986 1986 1986 1986 1986 1986 1986 1986 1986 1986 1986 1986 1986 1986 1986 1986 1986 1986 1986 1986 1986 1986 1986 1986 1986 1986 1986 1986 1986 1986 1986 1986 1986 1986 1986 1986 1986 1986 1986 1986 1986 1986 1986 1986 1986 1986 1986 1986 1986 1986 1986 1986 1986 1986 1986 1986 1986 1986 1986 1986 1986 1986 1986 1986 1986 1986 1986 1986 1986 1986 1986 1986 1986 1986 1986 1986 1986 1986 1986 1986 1986 1986 1986 1986 1986 1986 1986 1986 1986 1986 1986 1986 1986 1986 1986 1986 1986 1986 1986 1986 1986 1986 1986 1986 1986 1986 1986 1986 1986 1986 1986 1986 1986 1986 1986 1986 1986 1986 1986 1986 1986 1986 1986 1986 1986 1986 1986 1986 1986 1986 1986 1986 1986 1986 1986 1986 1986 1986 1986 1986 1986 1986 1986 1986 1986 1986 1986 1986 1986 1986 1986 1986 1986 1986 1986 1986 1986 1986 1986 1986 1986 1986 1986 1986 1986 1986 1986 1986 1986 1986 1986 1986 1986 1986 1986 1986 1986 1986 1986 1986 1986 1986 1986 1986 1986 1986 1986 1986 1986 1986 1986 1986 1986 1986 1986 1986 1986 1986 1986 1986 1986 1986 1986 1986 1986 1986 1986 1986 1986 1986 1986 1986 1986 1986 1986 1986 1986 1986 1986 1986	20 673 20 395 20 395 20 395 20 395 20 395 20 120 20		B-8 EE-14 C0-14 C0-14 C0-14 C0-14 C0-14 C0-14 C0-14 C0-14 C0-15 C0-15 C0-15 C0-14 C0-14 C0-14 C0-14 C0-14 C0-14 C0-14 C0-14 C0-14 C0-14 C0-14 C0-14 C0-14 C0-14 C0-14 C0-14 C0-14 C0-14 C0-14 C0-14 C0-14 C0-14 C0-14 C0-14 C0-14 C0-14 C0-14 C0-14 C0-14 C0-14 C0-14 C0-14 C0-14 C0-14 C0-14 C0-14 C0-14 C0-14 C0-14 C0-14 C0-14 C0-14 C0-14 C0-14 C0-14 C0-14 C0-14 C0-15 C0-16 C0-16 C0-16 C0-16 C0-16 C0-16 C0-16 C0-16 C0-16 C0-16 C0-16 C0-16 C0-16 C0-16 C0-16 C0-16 C0-16 C0-16 C0-16 C0-16 C0-16 C0-16 C0-16 C0-16 C0-16 C0-16 C0-16 C0-16 C0-16 C0-16 C0-16 C0-16 C0-16 C0-16 C0-16 C0-16 C0-16 C0-16 C0-16 C0-16 C0-16 C0-16 C0-16 C0-16 C0-16 C0-16 C0-16 C0-16 C0-16 C0-16 C0-16 C0-16 C0-16 C0-16 C0-16 C0-16 C0-16 C0-16 C0-16 C0-16 C0-16 C0-16 C0-16 C0-16 C0-16 C0-16 C0-16 C0-16 C0-16 C0-16 C0-16 C0-16 C0-16 C0-16 C0-16 C0-16 C0-16 C0-16 C0-16 C0-16 C0-16 C0-16 C0-16 C0-16 C0-16 C0-16 C0-16 C0-16 C0-16 C0-16 C0-16 C0-16 C0-16 C0-16 C0-16 C0-16 C0-16 C0-16 C0-16 C0-16 C0-16 C0-16 C0-16 C0-16 C0-16 C0-16 C0-16 C0-16 C0-16 C0-16 C0-16 C0-16 C0-16 C0-16 C0-16 C0-16 C0-16 C0-16 C0-16 C0-16 C0-16 C0-16 C0-16 C0-16 C0-16 C0-16 C0-16 C0-16 C0-16 C0-16 C0-16 C0-16 C0-16 C0-16 C0-16 C0-16 C0-16 C0-16 C0-16 C0-16 C0-16 C0-16 C0-16 C0-16 C0-16 C0-16 C0-16 C0-16 C0-16 C0-16 C0-16 C0-16 C0-16 C0-16 C0-16 C0-16 C0-16 C0-16 C0-16 C0-16 C0-16 C0-16 C0-16 C0-16 C0-16 C0-16 C0-16 C0-16 C0-16 C0-16 C0-16 C0-16 C0-16 C0-16 C0-16 C0-16 C0-16 C0-16 C0-16 C0-16 C0-16 C0-16 C0-16 C0-16 C0-16 C0-16 C0-16 C0-16 C0-16 C0-16 C0-16 C0-16 C0-16 C0-16 C0-16 C0-16 C0-16 C0-16 C0-16 C0-16 C0-16 C0-16 C0-16 C0-16 C0-16 C0-16 C0-16 C0-16 C0-16 C0-16 C0-16 C0-16 C0-16 C0-16 C0-16 C0-16 C0-16 C0-16 C0-16 C0-16 C0-16 C0-16 C0-16 C0-16 C0-16 C0-16 C0-16 C0-16 C0-16 C0-16 C0-16 C0-1	Lac-Beauport, Le Jacques-Cartier; 3,713 Lac-Borner, Broma-Missiaguot, 5,073 Lac-Etcherini, Les Etcherinis, 2,488 Lac-Etcherini, Les Etcherinis, 2,488 Lachule, Algorinis, 18,499 Lachule, Le Monte-du-Vord, 9,008 L'Anonosation, Antonie-daelelle, 2,085 L'Ascomption, Lachorine-daelelle, 2,085 L'Ascomption, Lacomption, 1,354 Laurier-Station, Lotbinière, 2,399 Laval, Laval, 330,383 Leval, Laval, 330,383 Leval, Laval, 3,821 Levalire, D'Auray, 5,821 Levalire, D'Auray, 5,821 Levalire, D'Auray, 5,821 Levalire, D'Auray, 5,821	F-14 F-14 F-14 F-14 M-10 M-10 M-10 M-10 M-10 M-10 M-10 M-10 M-10 M-10 M-10 M-10 M-10 M-10 M-10 M-10 M-10 M-10 M-10 M-10 M-10 M-10 M-10 M-10 M-10 M-10 M-10 M-10 M-10 M-10 M-10 M-10 M-10 M-10 M-10 M-10 M-10 M-10 M-10 M-10 M-10 M-10 M-10 M-10 M-10 M-10 M-10 M-10 M-10 M-10 M-10 M-10 M-10 M-10 M-10 M-10 M-10 M-10 M-10 M-10 M-10 M-10 M-10 M-10 M-10 M-10 M-10 M-10 M-10 M-10 M-10 M-10 M-10 M-10 M-10 M-10 M-10 M-10 M-10 M-10 M-10 M-10 M-10 M-10 M-10 M-10 M-10 M-10 M-10 M-10 M-10 M-10 M-10 M-10 M-10 M-10 M-10 M-10 M-10 M-10 M-10 M-10 M-10 M-10 M-10 M-10 M-10 M-10 M-10 M-10 M-10 M-10 M-10 M-10 M-10 M-10 M-10 M-10 M-10 M-10 M-10 M-10 M-10 M-10 M-10 M-10 M-10 M-10 M-10 M-10 M-10 M-10 M-10 M-10 M-10 M-10 M-10 M-10 M-10 M-10 M-10 M-10 M-10 M-10 M-10 M-10 M-10 M-10 M-10 M-10 M-10 M-10 M-10 M-10 M-10 M-10 M-10 M-10 M-10 M-10 M-10 M-10 M-10 M-10 M-10 M-10 M-10 M-10 M-10 M-10 M-10 M-10 M-10 M-10 M-10 M-10 M-10 M-10 M-10 M-10 M-10 M-10 M-10 M-10 M-10 M-10 M-10 M-10 M-10 M-10 M-10 M-10 M-10 M-10 M-10 M-10 M-10 M-10 M-10 M-10 M-10 M-10 M-10 M-10 M-10 M-10 M-10 M-10 M-10 M-10 M-10 M-10 M-10 M-10 M-10 M-10 M-10 M-10 M-10 M-10 M-10 M-10 M-10 M-10 M-10 M-10 M-10 M-10 M-10 M-10 M-10 M-10 M-10 M-10 M-10 M-10 M-10 M-10 M-10 M-10 M-10 M-10 M-10 M-10 M-10 M-10 M-10 M-10 M-10 M-10 M-10 M-10 M-10 M-10 M-10 M-10 M-10 M-10 M-10 M-10 M-10 M-10 M-10 M-10 M-10 M-10 M-10 M-10 M-10 M-10 M-10 M-10 M-10 M-10 M-10 M-10 M-10 M-10 M-10 M-10 M-10 M-10 M-10 M-10 M-10 M-10 M-10 M-10 M-10 M-10 M-10 M-10 M-10 M-10 M-10 M-10 M-10 M-10 M-10 M-10 M-10 M-10 M-10 M-10 M-10 M-10 M-10 M-10 M-10 M-10 M-10 M-10 M-10 M-10 M-10 M-10 M-10 M-10 M-10 M-10 M-10 M-10 M-10 M-10 M-10 M-10 M-10 M-10 M-10 M-10 M-10 M-10 M-10 M-10 M-10 M-10 M-10
19.550 CC-5 NORTH 19.540 CC-5 NORTH 19.440 CC-5 CO-14 19.440 CC-5 CC-5 19.440 CC-	88.395 88.395 20.332 20.332 46.185 46.185 46.185 12.167 13.2167 13.2167 13.2167 13.2167 13.2167 13.2167 13.2167 13.2167 14.380 GES 53.18 GES 53.18		EE-14 Q-14 Q-14 Q-14 X-5 E-13 B-8 B-8 B-8 B-8 B-13 M-12 K-13 K-13 K-13 M-12 M-12 M-12 M-12 M-12 M-12 M-12 M-13 M-12 M-13 M-14 M-14 M-14 M-14 M-14 M-14 M-14 M-14	Lac-Brome, Brome-Missisquoi, 5,073 Lac-Etcherinin, Les Etcherinin, 2,488 Lacherinin, Les Etcherinin, 2,488 Lacherini, Les Moulins, 18,489 Lacherini, Les Moulins, 18,489 Lacherini, Les Moulins, 18,489 Lacherine, Le Fornit, 5844 Latoniele, Le Plaut-Profesiou, 15,64 Lacherinie, Le Granit, 5845 Latoniele, Le Privier-du-Nord, 9,008 L'Annonciation, Antoine-Labelle, 2,085 L'Assoniption, L'Asconption, 11,366 L'Assoniption, L'Asconption, 11,366 Lateritee, Le Fjord-du-Sagueriny, 4,815 Lateritee, Le Fjord-du-Sagueriny, 4,815 Lateritee, Le Fjord-du-Sagueriny, 4,815 Laurier-Station, Lothinière, 2,399 Laval, Lavel, 330,383 Laval, Lavel, 580,383 Laval, Lavel, 580,81	7.00 M-10 M-10 M-10 M-10 M-10 M-10 M-10 M-
18 18 18 18 18 18 18 18	20 332 20 332 20 347 21 57 22 167 22 167 23 109 24 638 42 638 42 638 42 638 44 389 33 109 44 389 35 108 44 389 35 108 44 389 35 108 44 389 35 108 44 389 35 108 44 389 35 108 44 389 36 108 37 108 38		AA-2 GG-15 M-12 M-12 M-11 M-11	Lac-Etchemin, Les Etchemins, 2,488 Lachenaie, Les Moulins, 18,489 Lachule, Argenteuir, 11,483 Lachule, Argenteuir, 11,483 Lachule, Argenteuir, 11,482 Lachule, Argenteuir, 15,484 Lacolle, Le Haut-Richelieu 1,554 Latonitaire, Le Haut-Richelieu 1,554 Latonitaire, Le Haut-Richelieu 1,546 L'Annoration, Antinier Labelle, 2,085 L'Ascension-de-Notre Seigneur, Lac-Saint-ken-Est 1,354 Lavalire, Le Fjord-du-Sagereay, 4,815 Laurier-Station, Lotbinière, 2,399 Laval. Laval, 330,383 Le Blic, Rimousièr-Neigette, 1,354	E-14 E-14 E-14 E-14 E-14 E-12 E-12 E-13 E-13 E-14 E-14 E-14 E-14 E-14 E-14 E-14 E-14
13,47 61-13 70 70 70 70 70 70 70 7	16,576 4,185 4,5185 4,5185 4,185 1,182,167 1,182,167 1,182,167 1,183,027 1,138,027 1,138,027 1,138,027		K-13 W-12 M-12 M-12 M-13 M-13 M-14 M-15 M-13 M-14 M-14 M-14 M-14 M-14 M-14 M-14 M-14	Lachenale, Les Moulins, 18,499 Lachenale, Les Moulins, 18,499 Lachenale, Afgerfault, 11,483 Lachenale, Le Psiur/Potelleu, 15,544 Lachenale, Le Psiur/Potelleu, 15,544 Lachenale, Le Psiur-Potelleu, 15,544 L'Ascension-de-Note Seigneur, Lac-Saint-Lean-Est, 1,384 L'Ascension-de-Note Seigneur, Lac-Saint-Lean-Est, 1,384 L'Ascension-de-Note Seigneur, 1,1365 L'Ascension-de-Note Seigneur,	EE-14 M-10 M-10 M-10 M-10 M-10 M-10 M-10 M-10
13,437 G-13 PORT 15,437 G-13 PORT 14,054 D-13 PORT 15,437 G-13 PORT 15,437	45,185 2,267 2,267 2,2167 33,090 33,090 42,638 APISCAU 40,308 11E 113,240 11E 113,240 11E 113,240 11E 113,240 11E 113,240 11E 113,360 11,783,027 11,783,027	Childrean Hollochines and ST9 Childrean Hollochines and Childrean Last Childrens del Childrean Last Childrens del Childrean Last Children Hollochines del Children Hollochines Marincoungan Education Children Marincoungan State Children Children Children Children Children Libraria Children Children Last State Children Children Children Last State Children Children Last State Child	L-6 E-13 A-2 A-2 A-2 A-2 A-2 A-2 A-2 A-2 A-13 A-12 A-13 A-13 A-13 A-13 A-13 A-13 A-13 A-13	Lachute, Argenteuri 11,483 Lachute, Argenteuri 11,483 Lachute, Argenteuri 11,483 Lachute, Le Hauf-Rohmite, 1564 Latoritanie, Le Rybere-du-Morch 9,008 L'Annonciation, Antichie-Labelle, 2,085 L'Asconsion-de-Mottle Seigneur, 2,085 L'Asconstion-de-Mottle Seigneur, 13-66 L'Asconstropten, L'Asconstyfor, 13-66 L'Asconstropten, L'Asconstyfor, 13-66 Laurieries, Morticain, 2,703 Laurieries, Androian, 2,703 Laurierie, Dyuray, 5,821 Lavial, Lavial, 380,383 Lavial, Lavial, 380,383 Lavial, Principle, 13-64	M-10 M-10 M-10 M-10 M-10 M-10 M-10 M-10
15.919 F-14 RINO	22,077 22,120 32,120 33,120 33,090 33,090 42,038 APISCAU 40,390 16,027 11,17,139,1795 16,077 17,138,175 17,138,175	Challeau, Las Collines-de-Outacous, 19,109 Challeau, Las Collines-de-Outacousis Chicloutimi, Le Fjord-du-Caguenay, 62 Chicoutimi, Le Fjord-du-Caguenay, 63 Chicoutimi, Le Fjord-du-Caguenay, 63 Challeaus-Outarides, Manicouragan, 2 Clemmnt, Charlevolve-Est, 3,225 Coatrock, Coaricook, 6,653 Controcoeut, Lajemments, 3,155 Contrace-du-La, Naudreui-Souriarges, Contrace-du-La, Naudreui-Souriarges, Contrate-ui-leiter, Naudreui-Souriarges, Contrate-ui-leiter, Naudreui-Souriarges, Contrate-ui-leiter, 2,339 Carather, Johlert, 2,339 Charles, John 2,330	Here to the control of the control o	Lackholer y regional, is set al achieved by the set along the behalves between the set along the behalves below the set along the behalves below to the set along the set	M-10 M-10 M-10 M-10 M-10 M-10 M-10 M-10
15.979 W-12 RIVINE	23,120 18,712 18,712 13,120 13,120 13,120 14,62 11,120 11,120 11,130 11,130 11,130 11,130 11,130 11,130 11,130 11,130 11,130 11,130 11,130 11,130 11,130 11,130 11,130 11,130 11,130 11,130 11,130 11,130 11,130 11,130 11,130 11,130 11,130 11,130 11,130 11,130 11,130 11,130 11,130 11,130 11,130 11,130 11,130 11,130 11,130 11,130 11,130 11,130 11,130 11,130 11,130 11,130 11,130 11,130 11,130 11,130 11,130 11,130 11,130 11,130 11,130 11,130 11,130 11,130 11,130 11,130 11,130 11,130 11,130 11,130 11,130 11,130 11,130 11,130 11,130 11,130 11,130 11,130 11,130 11,130 11,130 11,130 11,130 11,130 11,130 11,130 11,130 11,130 11,130 11,130 11,130 11,130 11,130 11,130 11,130 11,130 11,130 11,130 11,130 11,130 11,130 11,130 11,130 11,130 11,130 11,130 11,130 11,130 11,130 11,130 11,130 11,130 11,130 11,130 11,130 11,130 11,130 11,130 11,130 11,130 11,130 11,130 11,130 11,130 11,130 11,130 11,130 11,130 11,130 11,130 11,130 11,130 11,130 11,130 11,130 11,130 11,130 11,130 11,130 11,130 11,130 11,130 11,130 11,130 11,130 11,130 11,130 11,130 11,130 11,130 11,130 11,130 11,130 11,130 11,130 11,130 11,130 11,130 11,130 11,130 11,130 11,130 11,130 11,130 11,130 11,130 11,130 11,130 11,130 11,130 11,130 11,130 11,130 11,130 11,130 11,130 11,130 11,130 11,130 11,130 11,130 11,130 11,130 11,130 11,130 11,130 11,130 11,130 11,130 11,130 11,130 11,130 11,130 11,130 11,130 11,130 11,130 11,130 11,130 11,130 11,130 11,130 11,130 11,130 11,130 11,130 11,130 11,130 11,130 11,130 11,130 11,130 11,130 11,130 11,130 11,130 11,130 11,130 11,130 11,130 11,130 11,130 11,130 11,130 11,130 11,130 11,130 11,130 11,130 11,130 11,130 11,130 11,130 11,130 11,130 11,130 11,130 11,130 11,130 11,130 11,130 11,130 11,130 11,130 11,130 11,130 11,130 11,130 11,130 11,130 11,130 11,130 11,130 11,130 11,130	Chibogama, Nord-Gu-Dubber, Silo Chibogama, Mord-Gu-Dubber, Silo Chibogama, Mord-Gu-Dubber, Silo Chibogama, Mord-Gu-Dubber, Silo Chibogama, Charles, Marincuaga, S. Coalicos, Coalicos, 6 525 2 Coalicos, Coalicos, 6 525 2 Controcoul. Laboraneais, 3,155 Coatanielle, Brome-Missique, 1289 Covarasville, Brome-Missique, 1289 Crather, Joliefe, 2,339 Charles, Joliefe, 2,339 Danville, Asbestor, 1,766 Danville, Asbestor, 1,766	AA-2 AA-2 AA-12 M-12 K-13 V-7 V-3 Y-3 M-11	Lacollie, Le Hauf-Richeller I, 1554 Lacollie, Le Hauf-Richeller I, 1554 L'Amorication, Antoine-Labolle, 2085 L'Asconsion-de-Notice Segiment, Lac-Saint-Jean-Est, 1354 L'Asconsion-de-Notice Segiment, Lac-Saint-Jean-Est, 1354 L'Asconsion-de-Notice Segiment, 1366 L'Asconsioned Programment I, 306 L'Asconsioned Programment I, 306 Laurier Sation, Lothinière, 2, 399 Laurier Sation, Lothinière, 2, 399 Laurier Sation, Lothinière, 2, 399 Lavaite Lavait, 303,399 Ravaite D'Auray, 5,621	M-19 V-4 V-4 V-4 V-4 V-6 V-6 V-6 V-6 V-6 V-6 V-6 V-6 V-6 V-6
1979 1979 1979 1979 1979 1979 1979 1979 1979 1979 1979 1979 1979 1979 1979 1979 1979 1979 1979 1979 1979 1979 1979 1979 1979 1979 1979 1979 1979 1979 1979 1979 1979 1979 1979 1979 1979 1979 1979 1979 1979 1979 1979 1979 1979 1979 1979 1979 1979 1979 1979 1979 1979 1979 1979 1979 1979 1979 1979 1979 1979 1979 1979 1979 1979 1979 1979 1979 1979 1979 1979 1979 1979 1979 1979 1979 1979 1979 1979 1979 1979 1979 1979 1979 1979 1979 1979 1979 1979 1979 1979 1979 1979 1979 1979 1979 1979 1979 1979 1979 1979 1979 1979 1979 1979 1979 1979 1979 1979 1979 1979 1979 1979 1979 1979 1979 1979 1979 1979 1979 1979 1979 1979 1979 1979 1979 1979 1979 1979 1979 1979 1979 1979 1979 1979 1979 1979 1979 1979 1979 1979 1979 1979 1979 1979 1979 1979 1979 1979 1979 1979 1979 1979 1979 1979 1979 1979 1979 1979 1979 1979 1979 1979 1979 1979 1979 1979 1979 1979 1979 1979 1979 1979 1979 1979 1979 1979 1979 1979 1979 1979 1979 1979 1979 1979 1979 1979 1979 1979 1979 1979 1979 1979 1979 1979 1979 1979 1979 1979 1979 1979 1979 1979 1979 1979 1979 1979 1979 1979 1979 1979 1979 1979 1979 1979 1979 1979 1979 1979 1979 1979 1979 1979 1979 1979 1979 1979 1979 1979 1979 1979 1979 1979 1979 1979 1979 1979 1979 1979 1979 1979 1979 1979 1979 1979 1979 1979 1979 1979 1979 1979 1979 1979 1979 1979 1979 1979 1979 1979 1979 1979 1979 1979 1979 1979 1979 1979 1979 1979 1979 1979 1979 1979 1979 1979 1979 1979 1979 1979 1979 1979 1979 1979 1979 1979 1979 1979 1979 1979 1979 1979 1979	18,715 182,167 182,167 193,090 190,090 190,090 190,090 190,090 190,090 190,090 190,090 190,090 190,090 190,090 190,090 190,090 190,090 190,090 190,090 190,090 190,090 190,090 190,090 190,090 190,090 190,090 190,090 190,090 190,090 190,090 190,090 190,090 190,090 190,090 190,090 190,090 190,090 190,090 190,090 190,090 190,090 190,090 190,090 190,090 190,090 190,090 190,090 190,090 190,090 190,090 190,090 190,090 190,090 190,090 190,090 190,090 190,090 190,090 190,090 190,090 190,090 190,090 190,090 190,090 190,090 190,090 190,090 190,090 190,090 190,090 190,090 190,090 190,090 190,090 190,090 190,090 190,090 190,090 190,090 190,090 190,090 190,090 190,090 190,090 190,090 190,090 190,090 190,090 190,090 190,090 190,090 190,090 190,090 190,090 190,090 190,090 190,090 190,090 190,090 190,090 190,090 190,090 190,090 190,090 190,090 190,090 190,090 190,090 190,090 190,090 190,090 190,090 190,090 190,090 190,090 190,090 190,090 190,090 190,090 190,090 190,090 190,090 190,090 190,090 190,090 190,090 190,090 190,090 190,090 190,090 190,090 190,090 190,090 190,090 190,090 190,090 190,090 190,090 190,090 190,090 190,090 190,090 190,090 190,090 190,090 190,090 190,090 190,090 190,090 190,090 190,090 190,090 190,090 190,090 190,090 190,090 190,090 190,090 190,090 190,090 190,090 190,090 190,090 190,090 190,090 190,090 190,090 190,090 190,090 190,090 190,090 190,090 190,090 190,090 190,090 190,090 190,090 190,090 190,090 190,090 190,090 190,090 190,090 190,090 190,090 190,090 190,090 190,090 190,090 190,090 190,090 190,090 190,090 190,090 190,090 190,090 190,090 190,090 190,090 190,090 190,090 190,090 190,090 190,090 190,090 190,090 190,090 190,090 190,090 190,090 190,090 190,090 190,090 190,090 190,090 190,090 190,090 190,090 190,090 190,090 190,090 190,090 190,090 190,090 190,090 190,090 190,090 190,090 190,090 190,090 190,090 190,090 190,090 190,090 190,090 190,090 190,090 190,090 190,090 190,090 190,000 190,000 190,000 190,000 190,000 190,000 190,000 190,000 190,000 190,000 190,000 190,000 190,000 190,000 190,000 190,000	Chrootimi, Le Fjord-du-Sagueray, 88 Chuteau-Cutardea, Manicougan, 2 Chuteau-Cutardea, Manicougan, 2 Chemont, Charlevolv-Est, 3225 Coaticook, Coaticook, 6,653 Contraccobul, Lajermerals, 3,155 Contraccobul, Lajermerals, 3,155 Cockesine, Le Haut-Sant-François, 1, Cockesine, Le Haut-Sant-François, 1, Coteau-du-Lac, Vaudrauir-Soulanges, Cowaraville, Borne-Missisquoi, 12,05 Crathres, Joileffe, 2,339 Darville, Ashastos, 1,796 Darville, Ashastos, 1,796 Darville, Ashastos, 1,796 Darville, Ashastos, 1,796	M-12 M-12 M-12 K-13 V-7 V-7 M-11	Latontiarie, La Riviere-du-Nord 9,008 L'Amorolation, Antinie-da-bole, 2,085 L'Ascension-de-Notre Segimeur, Lac-Saint-ken-Est, 1,354 L'Ascension-de-Notre Segimeur, Lasc-Saint-ken-Est, 1,354 Laterritee, Lordontier, 1,366 Laterritee, Le Fjord-du-Sagueray, 4,815 Laurier-Station, Lotbinière, 2,399 Laval, Laval, 330,383 Levalire, D'Auriey, 5,821 Levalire, D'Auriey, 5,821	F-13 CC-1 EE-14
217,609 L-6 ROUGE 217,609 L-6 ROUGE 21,632 L-6 ROUGE 22,215 R-11 ROUGE 22,2215 H-15 R-11 ROUGE 23,632 R-14 ROUGE 24,619 R-12 R-11 ROUGE 24,619 R-12 R-12 R-12 R-12 R-12 R-12 R-12 R-12	132.167 33.090 33.090 34.080 18.027 119.240 119.240 14.389 15.318 17.38.027	Chute aux Outsides. Maniecousen; Chute aux Outsides. Maniecousen; Clemont, Chalevockes, 3,225 Centrook, Coetlook, 6,652 Coetlook, 6,652 Coetlook, 6,652 Contecourt. Lajenmerals, 3,155 Cortecourt. Lajenmerals, 0,155 Cortecourt. Contract. Contract. Lajenmeral Missistory 1,205 Contract. Joint Lajenmeral	AA-2 G-15 M-12 K-13 V-7 Y-3 Y-3	L'Annonciation, Antoine-Labelle, 2,085 L'Assanison-de-Notro Seigneur, Lac-Saint-Lean-Est, 1,384 L'Assoniption, L'Assoniption, 1,366 Lateritete, Le Fjord-Lu-Saguenay, 4,815 Laurentides, Montcain, 2,703 Laurentides, Montcain, 2,703 Lauren-Station, Lothinière, 2,399 Laval, Laval, 330,383 Laval, Laval, 58,621 Le Bic, Firmousie-Neigetie, 1,354	F-13 CC-1 EE-14
Page	33,090 42,638 18,027 18,027 23,082 19,240 44,389 95,318 11,788,027	Clemont, Charlevolv-Est, 3,225 Costoook, G683 Colerates, L'Amante, 1,559 Controlocolt, Lajermerats, 3,155 Cooks vie. Le Hard-Saint-Tempols, 1, Cobes vie. Le Ha	G-15 M-12 K-13 V-7 Y-3 Y-3	L'Ascension-de-Notre Seigneur, Lac-Saint-beartes, 1, 384 Lac-Saint-beartes, 1, 384 Laterrière, Le Fjord-du-Saguenay, 4,815 Laurentides, Montam, 2,73 Laurentides, Montam, 2,73 Lauren-Station, Lothinière, 2,399 Laval, Laval, 330,383 La Bic, Rimousi-Neigette, 1,354	P-12 P-13 P-13 P-13 P-13 P-13 P-13 P-13 P-13
Sol, 605 O-14 ROUGH	42,638 40,905 40,905 19,240 19,240 41,389 17,783,027	Coationok, Coationok, 6,683 Coletaine, Lymainer, 1,359 Coletaine, Lymainer, 1,359 Contrecourt, Lajentmerals, 3,155 Cookestire, Le Haut-Saint-François, 1, Colesaire, Le Haut-Saint-François, 1, Colesaire, Vaudrauli-Soulanges, Coratres, Joliefe, 2,339 Crathers, Joliefe, 2,339 Darville, Ashastos, 1,796 Darville, Ashastos, 1,796 Darville, Markaska, 1,068	M-12 K-13 V-7 Y-3 Y-3 M-11	Lac-Saint-Jean-Est, 1384 L'Asomption, L'Asomption, 1386 Lateritete, Le Fjord-du-Saguenay, 4815 Laurentides, Montain, 2,703 Lauren-Station, Lothdrine, 2,703 Lavall Laval, 330,383 Levallte, D'Aurey, 5,821 Levallte, D'Aurey, 5,821	E-12 U-5 U-5 V-13 K-10 K-10 E-14
10 2 2 2 2 2 2 2 2 2	18,027 18,027 23,082 23,082 44,389 95,318 17,783,027	Coleraine LAmiante, 1,359 Conteracout, Lagrammerats, 3,155 Cooks vie, Le Haut-Saint-Yangos, 1, Coteau-du-Lac, Vandreud-Soulanges, Cowarsville, Brome-Missisquo, 12,05 Crathers, Joilette, 2,339 Darwile, Ashestos, 1,796 Darwile, Ashestos, 1,796 Darwile, Ashestos, 1,796	K-13 V-7 Y-3 Y-3 M-11	L'Assomption, L'Assomption, 11,386 Alterrière, Le Fjord-du-Saguensy, 4,815 Laurentides, Montrain, 2,703 Laurier-Station, Lotbinière, 2,399 Avail, Lavail, 30,339 Lavalties, D'Audrey, 6,821 Le Bic, Rimousi-Veligette, 1,354	K-10 CC-13 CC-14 EF-14
1,000 1,000 1,000 1,000 1,000 1,000 1,000 1,000 1,000 1,000 1,000 1,000 1,000 1,000 1,000 1,000 1,000 1,000 1,000 1,000 1,000 1,000 1,000 1,000 1,000 1,000 1,000 1,000 1,000 1,000 1,000 1,000 1,000 1,000 1,000 1,000 1,000 1,000 1,000 1,000 1,000 1,000 1,000 1,000 1,000 1,000 1,000 1,000 1,000 1,000 1,000 1,000 1,000 1,000 1,000 1,000 1,000 1,000 1,000 1,000 1,000 1,000 1,000 1,000 1,000 1,000 1,000 1,000 1,000 1,000 1,000 1,000 1,000 1,000 1,000 1,000 1,000 1,000 1,000 1,000 1,000 1,000 1,000 1,000 1,000 1,000 1,000 1,000 1,000 1,000 1,000 1,000 1,000 1,000 1,000 1,000 1,000 1,000 1,000 1,000 1,000 1,000 1,000 1,000 1,000 1,000 1,000 1,000 1,000 1,000 1,000 1,000 1,000 1,000 1,000 1,000 1,000 1,000 1,000 1,000 1,000 1,000 1,000 1,000 1,000 1,000 1,000 1,000 1,000 1,000 1,000 1,000 1,000 1,000 1,000 1,000 1,000 1,000 1,000 1,000 1,000 1,000 1,000 1,000 1,000 1,000 1,000 1,000 1,000 1,000 1,000 1,000 1,000 1,000 1,000 1,000 1,000 1,000 1,000 1,000 1,000 1,000 1,000 1,000 1,000 1,000 1,000 1,000 1,000 1,000 1,000 1,000 1,000 1,000 1,000 1,000 1,000 1,000 1,000 1,000 1,000 1,000 1,000 1,000 1,000 1,000 1,000 1,000 1,000 1,000 1,000 1,000 1,000 1,000 1,000 1,000 1,000 1,000 1,000 1,000 1,000 1,000 1,000 1,000 1,000 1,000 1,000 1,000 1,000 1,000 1,000 1,000 1,000 1,000 1,000 1,000 1,000 1,000 1,000 1,000 1,000 1,000 1,000 1,000 1,000 1,000 1,000 1,000 1,000 1,000 1,000 1,000 1,000 1,000 1,000 1,000 1,000 1,000 1,000 1,000 1,000 1,000 1,000 1,000 1,000 1,000 1,000 1,000 1,000 1,000 1,000 1,000 1,000 1,000 1,000 1,00	18,027 23,082 119,240 44,389 95,318 1,783,027	Contrecceur, Lajenmerais, 3,155 Contrecceur, Lajenmerais, 3,155 Coteau-du-Lac, Vaurierais-Coulanges, Corearea, Joilente, 2,339 Danville, Asbestos, 1,796 Danville, Asbestos, 1,796 Danville, Asbestos, 1,796	V-7 L-13 Y-3 M-11	Laterrière. Le Fjord-du-Saguenay, 4,815. Laurendies, Mondrahm, 2,703. Laurier-Station, Lotbinière, 2,399. Laval, Laval, 330,383. Lavalire. D'Auriey, 5821. Le Bic, Rimousi-Neigelte 1,354.	F-13 CC-1 CC-1 E-14
18,000 1,000 1,000 1,000 1,000 1,000 1,000 1,000 1,000 1,000 1,000 1,000 1,000 1,000 1,000 1,000 1,000 1,000 1,000 1,000 1,000 1,000 1,000 1,000 1,000 1,000 1,000 1,000 1,000 1,000 1,000 1,000 1,000 1,000 1,000 1,000 1,000 1,000 1,000 1,000 1,000 1,000 1,000 1,000 1,000 1,000 1,000 1,000 1,000 1,000 1,000 1,000 1,000 1,000 1,000 1,000 1,000 1,000 1,000 1,000 1,000 1,000 1,000 1,000 1,000 1,000 1,000 1,000 1,000 1,000 1,000 1,000 1,000 1,000 1,000 1,000 1,000 1,000 1,000 1,000 1,000 1,000 1,000 1,000 1,000 1,000 1,000 1,000 1,000 1,000 1,000 1,000 1,000 1,000 1,000 1,000 1,000 1,000 1,000 1,000 1,000 1,000 1,000 1,000 1,000 1,000 1,000 1,000 1,000 1,000 1,000 1,000 1,000 1,000 1,000 1,000 1,000 1,000 1,000 1,000 1,000 1,000 1,000 1,000 1,000 1,000 1,000 1,000 1,000 1,000 1,000 1,000 1,000 1,000 1,000 1,000 1,000 1,000 1,000 1,000 1,000 1,000 1,000 1,000 1,000 1,000 1,000 1,000 1,000 1,000 1,000 1,000 1,000 1,000 1,000 1,000 1,000 1,000 1,000 1,000 1,000 1,000 1,000 1,000 1,000 1,000 1,000 1,000 1,000 1,000 1,000 1,000 1,000 1,000 1,000 1,000 1,000 1,000 1,000 1,000 1,000 1,000 1,000 1,000 1,000 1,000 1,000 1,000 1,000 1,000 1,000 1,000 1,000 1,000 1,000 1,000 1,000 1,000 1,000 1,000 1,000 1,000 1,000 1,000 1,000 1,000 1,000 1,000 1,000 1,000 1,000 1,000 1,000 1,000 1,000 1,000 1,000 1,000 1,000 1,000 1,000 1,000 1,000 1,000 1,000 1,000 1,000 1,000 1,000 1,000 1,000 1,000 1,000 1,000 1,000 1,000 1,000 1,000 1,000 1,000 1,000 1,000 1,000 1,000 1,000 1,000 1,000 1,000 1,000 1,000 1,000 1,000 1,000 1,000 1,000 1,0	23,082 119,240 44,389 1,783,027 1,783,027	Cookshire, Le Haut-Saint-François, 1, Coekshire, Le Haut-Saint-François, 1, Coteau-dut-Lac, Valenteral-Souldanges, Covanswille, Bronne-Aldesseyor (1, 208 Crathres, Joilefe, 2, 339 Darwille, Asbestos, 1, 796 Darwille, Asbestos, 1, 796 Darwille, Marketos, 1, 796 Darwille, Marketos, 1, 796 Darwille, Asbestos, 1, 796 Darwille, Marketos, 1, 796 Darwille,	L-13 Y-3 M-11	Laurentides, Montrolin, 2,703 Laurentides, Montrolin, 2,703 Lavalia, Laval, 330,393 Lavalia, DAutray, 5,821 Le Bic, Rimouski-Neigette, 1,354	L-9 K-10 CC-1
140,541 141,541 141,541 141,541 141,541 141,541 141,541 141,541 141,541 141,541 141,541 141,541 141,541 141,541 141,541 141,541 141,541 141,541 141,541 141,541 141,541 141,541 141,541 141,541 141,541 141,541 141,541 141,541 141,541 141,541 141,541 141,541 141,541 141,541 141,541 141,541 141,541 141,541 141,541 141,541 141,541 141,541 141,541 141,541 141,541 141,541 141,541 141,541 141,541 141,541 141,541 141,541 141,541 141,541 141,541 141,541 141,541 141,541 141,541 141,541 141,541 141,541 141,541 141,541 141,541 141,541 141,541 141,541 141,541 141,541 141,541 141,541 141,541 141,541 141,541 141,541 141,541 141,541 141,541 141,541 141,541 141,541 141,541 141,541 141,541 141,541 141,541 141,541 141,541 141,541 141,541 141,541 141,541 141,541 141,541 141,541 141,541 141,541 141,541 141,541 141,541 141,541 141,541 141,541 141,541 141,541 141,541 141,541 141,541 141,541 141,541 141,541 141,541 141,541 141,541 141,541 141,541 141,541 141,541 141,541 141,541 141,541 141,541 141,541 141,541 141,541 141,541 141,541 141,541 141,541 141,541 141,541 141,541 141,541 141,541 141,541 141,541 141,541 141,541 141,541 141,541 141,541 141,541 141,541 141,541 141,541 141,541 141,541 141,541 141,541 141,541 141,541 141,541 141,541 141,541 141,541 141,541 141,541 141,541 141,541 141,541 141,541 141,541 141,541 141,541 141,541 141,541 141,541 141,541 141,541 141,541 141,541 141,541 141,541 141,541 141,541 141,541 141,541 141,541 141,541 141,541 141,541 141,541 141,541 141,541 141,541 141,541 141,541 141,541 141,541 141,541 141,541 141,541 141,541 141,541 141,541 141,541 141,541 141,541 141,541 141,541 141,541 141,541 141,541 141,		Coteau-du-Lac, Vaudreuir-Soulanges, Cowarsville, Brome-Missisquoi, 12.05 Crabtree, Joliette, 2,339 Davelluyille, Asbestos, 1,786 Davelluyille, Afribabska, 1,038	Y-3	Laurier-Station, Lotbinière, 2,399 Laval, Lavel, 390,399 Lavaltrie, D'Artray 5,821 Le Bic, Rimousiè-Neigette, 1,354	O-13 K-10 CC-1 EE-14
A		Cowarsville, Bronne-Missisquoi, 12,05 Crabtree, Joliette, 2,339 Darville, Asbestos, 1,796 Daveluynille, Arthabaska, 1,038	M-11	Laval, <i>Laval</i> , 330,393 Lavaltrie, <i>D'Autray</i> , 5,821 Le Bic, <i>Rimouski-Neigette</i> , 1,354	CC-1 EE-14
2,216,22 (4.1) 2,216,22 (4.1) 2,216,22 (4.1) 2,216,22 (4.1) 2,216,23 (4.1) 2,439 (4.1) 2,439 (4.1) 2,439 (4.1) 2,439 (4.1) 2,439 (4.1) 2,439 (4.1) 2,439 (4.1) 2,439 (4.1) 2,439 (4.1) 2,439 (4.1) 2,439 (4.1) 2,439 (4.1) 2,439 (4.1) 2,439 (4.1) 2,439 (4.1) 2,439 (4.1) 2,439 (4.1) 2,439 (4.1) 2,439 (4.1) 2,439 (4.1) 2,439 (4.1) 2,439 (4.1) 2,439 (4.1) 2,439 (4.1) 2,439 (4.1) 2,439 (4.1) 2,439 (4.1) 2,439 (4.1) 2,439 (4.1) 2,439 (4.1) 2,439 (4.1) 2,439 (4.1) 2,439 (4.1) 2,439 (4.1) 2,439 (4.1) 2,439 (4.1) 2,439 (4.1) 2,439 (4.1) 2,439 (4.1) 2,439 (4.1) 2,439 (4.1) 2,439 (4.1) 2,439 (4.1) 2,439 (4.1) 2,439 (4.1) 2,439 (4.1) 2,439 (4.1) 2,439 (4.1) 2,439 (4.1) 2,439 (4.1) 2,439 (4.1) 2,439 (4.1) 2,439 (4.1) 2,439 (4.1) 2,439 (4.1) 2,439 (4.1) 2,439 (4.1) 2,439 (4.1) 2,439 (4.1) 2,439 (4.1) 2,439 (4.1) 2,439 (4.1) 2,439 (4.1) 2,439 (4.1) 2,439 (4.1) 2,439 (4.1) 2,439 (4.1) 2,439 (4.1) 2,439 (4.1) 2,439 (4.1) 2,439 (4.1) 2,439 (4.1) 2,439 (4.1) 2,439 (4.1) 2,439 (4.1) 2,439 (4.1) 2,439 (4.1) 2,439 (4.1) 2,439 (4.1) 2,439 (4.1) 2,439 (4.1) 2,439 (4.1) 2,439 (4.1) 2,439 (4.1) 2,439 (4.1) 2,439 (4.1) 2,439 (4.1) 2,439 (4.1) 2,439 (4.1) 2,439 (4.1) 2,439 (4.1) 2,439 (4.1) 2,439 (4.1) 2,439 (4.1) 2,439 (4.1) 2,439 (4.1) 2,439 (4.1) 2,439 (4.1) 2,439 (4.1) 2,439 (4.1) 2,439 (4.1) 2,439 (4.1) 2,439 (4.1) 2,439 (4.1) 2,439 (4.1) 2,439 (4.1) 2,439 (4.1) 2,439 (4.1) 2,439 (4.1) 2,439 (4.1) 2,439 (4.1) 2,439 (4.1) 2,439 (4.1) 2,439 (4.1) 2,439 (4.1) 2,439 (4.1) 2,439 (4.1) 2,439 (4.1) 2,439 (4.1) 2,439 (4.1) 2,439 (4.1) 2,439 (4.1) 2,439 (4.1) 2,439 (4.1) 2,439 (4.1) 2,439 (4.1) 2,439 (4.1) 2,439 (4.1) 2,439 (4.1) 2,439 (4.1) 2,439 (4.1) 2,439 (4.1) 2,439 (4.1) 2,439 (4.1) 2,439 (4.1) 2,439 (4.1) 2,439 (4.1) 2,439 (4.1) 2,439 (4.1) 2,439 (4.1) 2,439 (4.1) 2,439 (4.1) 2,439 (4.1) 2,439 (4.1) 2,439 (4.1) 2,439 (4.1) 2,439 (4.1) 2,439 (4.1) 2,439 (4.1) 2,439 (4.1) 2,439 (4.1) 2,439 (4.1) 2,439 (4.1) 2,439 (4.1) 2,439 (4.1) 2,439 (4.1) 2,439 (4.1) 2,439 (4.1) 2,439 (4.1) 2,439 (4.1) 2,439 (4.1) 2,439 (4.1) 2,439 (4.1) 2,439 (4.1) 2,4	95,318 1,783,027 7,138,795	Crabtree, Johette, 2,339 Darville, Asbestos, 1,796 Daveluville, Arthabasses, 1,038		Lavaltrie, D'Autray, 5,821 Le Bic, Rimouski-Neigette, 1,354	CC-1 EE-14
22215 H-15 VILLE 21632 G-12 TOT 313439 B-15 313433 B-15 31343 B-15 3134 B	7,138,795	Darville, Asbestos, 1,796 Daveluyville, Arthabaska, 1,038	9-11	Le Bic, Rimouski-Neigette, 1,354	CC-1
21 632 64-12 TOT	7,138,795	Daveluyville, Arthabaska, 1,038	V-12		EE-14
20.851 BB6 BB6 BB6 BB6 BB6 BB6 BB6 BB6 BB6 BB		C	Ē	Le Gardeur, L'Assomption, 16.853	
13.439 D-15 19.739 B-6 19.7306 W-9 19.7309 B-142 19.7406 W-9 19.7406 W-9 19.7406 W-9 19.7406 W-9 10.7406 W-9 10.74		N	X-11	Lebel-sur-Quévillon, Mord-du-Québec, 3.416	5
13.733 BB5 77.006 W-9 10.006 W-9			6-17		HH-14
77.006 W-9 2.819 H-12 2.819 H-12 2.819 H-12 2.810 CC2 2.	CITIES AND TOWNS	Delisle. Lac-Saint-Jean-Est. 4.256	E-12	Lennoxville. La Région-Sherbrookoise. 4.036	X-12
24819 H+12 None. 20.8819 CC4 of the CC2 of the CC2 of the CC3 of t		Delson, Roussillon, 6,703	L-10	L'Épiphanie, L'Assomption, 4,153	9-0
20.083 CC4 Note: 20.166 CC2 Order Note: 20.088 CC4 Order Note: 20.088 U-1 Section Note: 20.088 U		_	F-12	Léry, Roussillon, 2,410	-T-11
20.166 0.702 0.108 20.262 0.413 0.414 20.262 0.414 20.262 0.414 20.262 0.415 20.262 0.415 20.262 0.415 20.262 0.415 20.262 0.415 20.262 0.415 20.262 0.415 20.262 0.415 20.262 0.415 20.262 0.415 20.262 0.415 20.262 0.415 20.262 0.415 20.262 0.415 20.262 0.415 20.262 0.415 20.262 0.415 20.262 0.415 20.262 0.415 20.262 0.415 20.262 0.415 20.262 0.415 20.262 0.415 20.262 0.415 20.262 0.415 20.262 0.415 20.262 0.415 20.262 0.415 20.262 0.415 20.262 0.415 20.262 0.415 20.262 0.415 20.262 0.415 20.262 0.415 20.262 0.415 20.262 0.415 20.262 0.415 20.262 0.415 20.262 0.415 20.262 0.415 20.262 0.415 20.262 0.415 20.262 0.415 20.262 0.415 20.262 0.415 20.262 0.415 20.262 0.415 20.262 0.415 20.262 0.415 20.262 0.415 20.262 0.415 20.262 0.415 20.262 0.415 20.262 0.415 20.262 0.415 20.262 0.415 20.262 0.415 20.262 0.415 20.262 0.415 20.262 0.415 20.262 0.415 20.262 0.415 20.262 0.415 20.262 0.415 20.262 0.415 20.262 0.415 20.262 0.415 20.262 0.415 20.262 0.415 20.262 0.415 20.262 0.415 20.262 0.415 20.262 0.415 20.262 0.415 20.262 0.415 20.262 0.415 20.262 0.415 20.262 0.415 20.262 0.415 20.262 0.415 20.262 0.415 20.262 0.415 20.262 0.415 20.262 0.415 20.262 0.415 20.262 0.415 20.262 0.415 20.262 0.415 20.262 0.415 20.262 0.415 20.262 0.415 20.262 0.415 20.262 0.415 20.262 0.415 20.262 0.415 20.262 0.415 20.262 0.415 20.262 0.415 20.262 0.415 20.262 0.415 20.262 0.415 20.262 0.415 20.262 0.415 20.262 0.415 20.262 0.415 20.262 0.415 20.262 0.415 20.262 0.415 20.262 0.415 20.262 0.415 20.262 0.415 20.262 0.415 20.262 0.415 20.262 0.415 20.262 0.415 20.262 0.415 20.262 0.415 20.262 0.415 20.262 0.415 20.262 0.415 20.262 0.415 20.262 0.415 20.262 0.415 20.262 0.415 20.262 0.415 20.262 0.415 20.262 0.415 20.262 0.415 20.262 0.415 20.262 0.415 20.262 0.415 20.262 0.415 20.262 0.415 20.262 0.415 20.262 0.415 20.262 0.415 20.262 0.415 20.262 0.415 20.262 0.415 20.262 0.415 20.262 0.415 20.262 0.415 20.262 0.415 20.262 0.415 20.262 0.415 20.262 0.415 20.262 0.415 20.262 0.415 20.262 0.415 20.262 0.415 20.262 0.415 20.262 0.415 20.262	s that of the city or town, second, tha	_	GG-11	Les Escoumins, La Haute-Côte-Nord, 1,751	E-16
25.068 J-13 25.068 J-13 25.068 J-13 25.073	it is located, then the population and	_	K-13	Lévis. Les Chutes-de-la-Chaudière. 40,407	F13
132-450 W11 1 1 1 1 1 1 1 1 1 1 1 1 1 1 1 1 1		Dolbeau, Maria-Chapdelaine, 8,310	D-11	L'île-Perrot, Vaudreuil-Soulanges, 9,178	11-10
83773 U-4 20,262 H-5 2		L-11 Donnacona, Portneuf, 5,739	1-12	Linière, Beauce-Sartigan, 1,001	K-14
20.262 H5 113.832 H5 113.832 H5 113.832 H6 112.852,401 F12 112.852,618 U-6 113.832 H6 113.832 H6 113.832 H7 113.832 H7 113.832 H7 113.832 H7	ine. 1.111	_	¥.	Longueull. Champlain, 127,977	W-6
113,832 V6		_	Z-8	Lorraine. Thérèse-de-Blainville. 8.876	EE-12
52,401 F-12 U-6		_	X-13	Louiseville, Maskinongé, 7,911	1-1
95,618 U-6 45,020 J-13 102,188 U-5 330,393 EE-12 67,109 L-7		_	S-15	Luceville, La Mitis, 1,421	CC-2
	taouais, 3,914		M-11	Macamic, Abitibi-Quest, 1,711	D-2
		.L-12 Ferme-Neuve, Antoine-Labelle, 2,178	1-7	Magog, Memphrémagog, 14,050	M-12
		_	3-00		F-3
52,288 T-7		_	X-12	Maniwaki, La Vallée-de-la-Gatineau, 4,527	9-0
100		_	F-16	Maple Grove, Beauhamors-Salaberry, 2,606	11-00
01-0		_	0 10	Marieville, Kouville, 5,510	1
23,800 D-9	400	A-14 Gaspe, La Core-Gaspe, 10,517	BB-/	Mascouche, Les Moullins, 26,097	200
LE CONDITION DESCRIPTION OF THE DESCRIPTION DESCRIPTION DESCRIPTION DESCRIPTION DESCRIPTION DE CONTRACTOR DE CONTR	0,400	1.14 do l'Ordansie 217 800	4	Matagami Mond du Oudhan 2 242	0 0
CHELIEII 07 530 X-8			112	Matana Matana 12 364	BB-3
NCOIS 21.946 L-13		_	K-6	McMasterville. La Vallée-du-Richelieu. 3.813	66-16
LE HAUT-SAINT-LAURENT22,007 M-7 Bellefeuille, La Riviere-du-Nord, 12,803		_	14	Melocheville, Beauhamois-Salaberry, 2,486	JJ-10
IRICE16,293 E-7		_	CC-7	Metabetchouan, Lac-Saint-Jean-Est, 3,474	E-12
21,340 BB-7 B	as,	Grand-lle, Beauhamois-Salaberry, 4,458	7.3	Mirabel, Mirabel, 22,689	6-1
INT-FRANÇOIS33,422 L-11	re, 15,594		11-7	Mistassini, Maria-Chapdelaine, 6,904	D-12
LEKABLE		I-13 Greenleid Park, Champlain, 17,337	4 - H	Mont-Ioli / a Mitie & Se7	000
75 508 P-14		K-19 Hardeine Meniconage 13 898	0.47	Mont-Laurian Antoina-Laballa 8 007	17
ı ıç				Montmagny Montmagny 11 885	114
18,356 J-14		_		Mont-Rolland, Les Pays-d'en-Haut, 2.882	5
MM-7	. *	_	BB-13	Mont-Saint-Hilaire, La Vallée-du-Richelieu, 13,064GG-17	.66-17
22,936 Y-5		_	X-3	Murdochville, La Côte-de-Gaspé, 1,595	BB-6

INDEX (CONTINUED) - Map of Quebec

													_	_					_		_	_	_	_	_		_		_						_																						
8-7	25	£	6-14	5.45	0 0	0 -W		6-1	e :	4 4	35	B-9	12	-12	K-10	13	- -	11-10	7.5	K-13	12	Z - 1	1 8	9 9		6-8:	W-9	유	۳.	9 2	2 9	9 9	2 9	9-/	K-12	Ξŝ	-12	M-12	12	17-1	L-12	o o															
	Saint-Thomas-d'Aquin, Le Val-Saint-François, 4,196 .W-12		Ö	Saint-Urbain-Premier, Beauhamois-Salaberry, 1,179				1	00	-				1						Y	1		ď					×	ŧ	Ė					Ť		- د	T W		7	1																
	is, 4,1	95		1,1						,	4 α	Shawinigan, Le Centre-de-la-Mauricle, 11,804		98		Stoneham-et-Tewkesbury, La Jacques-Cartler, 4,842		776												Val-des-Monts, Les Collines-de-l'Outaouais, 7,231			166						213																		
	ranço	Saint-Timothée, Beauhamois-Salaberry, 8,495		laben	Saint-Zénon Matawinia 1 146	Saint-Zotique, Vaudreuil-Soulanges, 3,683			İ	00 30	Shawinican Le Centre-de-la-Mauricia 18 678	ricle.		Sherbrooke, La Région-Sherbrookoise, 76,786		Cart		Terrasse-Vaudreuil, Vaudreuil-Soulanges, 1,977								988			ľ	ouais,	Validationalism La Monavilla Beause 1 144		Vaudreuil-Dorion. Vaudreuil-Soulanges. 18,466			Ville-Marie, Témiscamingue, 2,770		Wateniou, La naure-ramaska, 4,040	Weedon-Centre, Le Haut-Saint-François, 1,213																		
Saint-Simon, Les Maskoutains, 1,168 Saint-Théodore-d'Acton. Acton. 1,633	aint-Fr	laberr		is-Sa	2	es, 3,					cau,	a-Mau		koise		sanbo	Témiscamina. Témiscaminave. 3.112	ulang	1				700	è L	6	Trois-Rivières-Ouest, Francheville, 22,886		Valcourt, Le Val-Saint-François, 2,442	e !	Outac	90	ince,	andes			0	040	oise .	ranço	3	4,904																
ins, 1	/al-Se	is-Sa	528	hamo	7 7	ulang		9,600	742	3,488	mapis a.Ma	-de-le		arbrod	,248	.a Jac	3,017	uil-So	2,214	17,63	١,	1	2 7	3.9	48.4	lliven		cols, 2	3,47	-de-	282	842	Soul	854	1,174	, 2,7	4 03	id, 4,	aint-F	1,01	cois, 4	415,															
kouta	, Le	harno	ok, 1	Beau	niche is 1	uil-So	ď,	7, 26	9	5	35-58	Sentre	532	n-She	N, 23	7 Kuno	amine	andre	ins, 4	ante,		7,27	20, 12	SOLLING	eville	Franc		France	tides,	ollines	r, 24,	/s 18	dreuil	ais, 4,	ка, 38	ningue	2,904	Shar	aut-S	oeqe/	France	nge,															
s Mas d'Acto	Aquin	Beau	arc, z, arleve	mier,	fewir fewir	andre	leyfie	alabe	tapéd	38-de	Cantra	Le C	ac, 1,6	Régio	chelie	vkesb	emisc.	ui, V	Moul	L'Ami	u, 2,4	aska,	Chelle	es Ba	ranch	uest,	070	Saint	annen	S S	0-10 0-10 0-10 0-10 0-10 0-10 0-10 0-10	mera	Vau	птег	abas	iscam	aska,	ure- re	LeH	90-00	Saint	SKINO															
n, Le dore-	nas-d	thée,	in C.	in-Pre	700	ne. V	de-Va	S-sio	a Ma	, Vall	-idec	P-Sud	Ponti	э, Га	as-R	et-Te	na. 7	audre	3, Les	ines,	pinea	urthab	des-Mo	as I	9 6	O-se	n, 1,	e Val-	Tes T	uts, /	al/lee-	Jajen	Jorion	Lajer	, Art	Tém	o Ho	B B B	entre,	Nord-	e Val	e, Ma															
Saint-Simon, <i>Les Maskoulains</i> , 1,168 Saint-Théodore-d'Acton, Acton, 1,633	-Thor	Ë i	Saint-Urbain, Charlevoix, 1,528	-Urba	Saint-Victor, Robert-Critche, 1,253 . Saint-Zénon Matawinie 1 146	-Zotio	Salaberry-de-Valleyfield,	Beauhamois-Salaberry, 26,600	Sayabec, La Matapédia, 1,742	Senneterre, Vallee-de-l'Or, 3,488	iles,	iniga	Shawville, Pontiac, 1,632	prook	Sorel, Le Bas-Richelieu, 23,248	sham:	Témiscamina, Témiscaminaue, 3	N-ess	Terrebonne, Les Moulins, 42,214	Thetford Mines, L'Amiante, 17,635	Thurso, Papineau, 2,498	Ingwick, Arthabaska, 1,278	Tring, Le Bas-Michelleu, 12,773	Imig-concilon, Accest-Cincile, 1,3c	Trois-Rivières, Francheville, 48,419	Riviè	Upton, Acton, 1,070	nrt, L	Val-David, Les Laurentides, 3,473	es-Wc	Vallée-loostion / a Moraelle De	Variences Laiemmerals 18.842	reull-C	Verchères, Lajemmerais, 4,854	Victoriaville, Arthabaska, 38,174	Marie	Warwick, Arthabaska, 2,904		on-C	Wemindji, Nord-du-Québec, 1,013	Windsor, Le Val-Saint-François, 4,904	ramachiche, <i>Maskinonge</i> , 1,314															
Saint	Saint	Saint	Saint	Saint	Saint	Saint	Salat	Bea	Saya	Senn	Shau	Shav	Shav	Shert	Sore	Stone	Témi	Тетта	Terre	Thet	Ë,	e l	T ago	N S	E S	Trois	Upto	Valco	Val-D	Val-d	Vald	Varie	Vaud	Verch	Victo	- Mile	Wary	Wate	Week	Wem	Wind:	Хаш															
m =	_	- 0		# 0	u =			60	m r	n =	+ -			_	10	_	10	_	10	_	m -	+ 0	0.6	_			_		-	m 1			_	+	O.	(0.1				_	-	0.0	- 10	10.1	10		m	m ı	0 =	- 10	OI.	_		IO N		m	0 4
F-11	K-10	K-11		41-7	K-14	Ö	щ.		6-7	5	2 X	Ϋ́		Ξ	U-5	Ż	P-15	8	H-15		A .	41-14	17.7	99-10	A A	Α-Λ	S-7	H-14	-14	×	- E	3 2		Υ.	00-12	X-6	0.16	7 2	Ť	9	¥.	3 =	H-15	I-15	G-15	ž	×	W-8	5 5	P-16	0	P-14	M-10	55	13	4 .0-3	200
							,130		8											6,435				:																														9		2,90	
		, 907				3,92	oup, 1	7	1,75					_		913				leu, 3		500	4,04	000	2				Ì,	0					71																		707	F 100	,	-Haut	
565	330	naska		0	1,877	uricie.	-du-L	4,20	mond,		872	N O	4	38,98		ns, 2,	-	1177		Sichel	3,916	1,49	ncne,	nese,	í e					1,19	9, 1,2	7 327	0		a, 1,4	-	9 05	ČS.	.63			L					789						ille, 5	4,30		-d'en	ĺ,
Roy.	ie, 1,5	at-Yan	5	1,17	-ESt.	a-Mau	ivière	ption,	Junu C	4	0 9	42,	1,37	ains,	=	ontai	16.16	ves, 1	961	laut-f	ord, 2	audna	77-11	netac	4.609	1,143	0	971	8	iges,	hasse	ould,	, in		couat	18,37	3555	men,	winie,	,937	3,251	1 610	1		504	960	ille, 2,	249	982	263		6.35	pierv	calm,	604	Pays	
ne-du	tawin	Nicole	,862	artiga	Sertion	9-de-l	na, R	ssom	am, I	98.5	7, 1,7	77.0	Loup,	skout	, 2,26	Mask	dière.	Basq	ef, 1,9	101	V-10	9-9e	6	W-W	ides	ains,	1,15	n, 20,	e, 1,3	Soular	Marter	Metal	, de	1,380	Témis	lleu,	SSe, 1	S of	Mata	///e, 1	ond, 9	. 1981	ska, 1	066	(a, 2,5	ille.	Rouv	ns, 2,	mine	1,98	6,3,37	dière	de-Ne	Mont	7S, 10	s, Les	, i
Jomai	s, Ma	Lac,	tray, 2	Nce-S	Serrice of	Centr	Sacou	a, L'A	arant	ere, 1	Reco	notain	-np-e	s Ma	ntcalm	597	Chau	res	i, L'Isl	helieu	were	Coffe	agince very	0.0	urent	skout	Pongé	mplai	chass	reuil-	gon,	n e a	zague	berry,	Ē	Riche	Vecha rrière	mere a	aints,	ncher	mmn	on, 1	oura	slet, 2	ourasi	pieny	stord,	kouta	Ches	echas	neun	Chau	rdins	nigan,	sjardli	Monts	Neville
168	-Valoi	is-du	D'Au	Bea	Pac Ber	19	de	Majell	-de-C	otbin	100	Chan	Rivièr	э, 7е	, Mor	ptiste	9909	-Dieu	II-Jol	달.	La R	1, 1, 8	90-0	1	87 89	ss Ma	Aaskir	Cha	Belle	Vaud	Stan	Frank	God	-Sala	-Ha	Haur	e, Bel	2 2	les-S	, Fra	ë, D	wingn Res	, Kan	e, L'Is	Kamo	de-Na	ppots	Masi	leed lee	, Bell	d, P	neur, ne-ta-	es Ja	- Act	d, De	-des-	2000
licien,	lix-de	ranço	briell,	déon	deon	orges	orges	-rard-	emair	les, L	arion,	bert,	bert,	acint	senbo	an-Ba	ures-u	an-de	an-Po	an-Su	rôme,	achim	-udes	doo.	vite.	de, Le	stin, A	mbert	zare,	zare,	ep-uo	ils-de	uis-de	arnois	uis-dt	c, Le	llachii		chel-d	rcisse	sépho	ner, A	côme	liidm.	scal,	dins	N-P-In	9, 768	arre, 1	phaēl	Jomes .	ntes	i i	ep-de	muak	nveur	meon,
Saint-Faustin, Les Laurentides, 1,609 Saint-Félicien. Le Domaine-du-Roy 9.599	Saint-Félix-de-Valois, Matawinie, 1,530	Sainte-François-du-Lac, <i>Nicolet-Yamaska</i> , 907	Saint-Gabriel, D'Autray, 2,862	Saint-Gédéon, Beauce-Sartigan, 1,770	Saint-George Resupe-Sertion 20 057	Saint-Georges, Le Centre-de-la-Mauricie, 3,929	Saint-Georges-de-Cacouna, Rivière-du-Loup, 1,130	Saint-Gérard-Majella, L'Assomption, 4,207	Saint-Germain-de-Grantham, Drummond, 1,753	Saint-Gilles, Lotbiniere, 1,806	Saint-Hippohyte Le Res-Richelleur 5 679	Saint-Hubert, Champlain, 77,042	Saint-Hubert, Rivière-du-Loup, 1,374	Saint-Hyacinthe, Les Maskoutains, 38,981	Saint-Jacques, Montcalm, 2,261	Saint-Jean-Baptiste, Les Maskoutains, 2,913	ann Jean Chules-de-la-Chaudière. 16.161	Saint-Jean-de-Dieu, Les Basques, 1,177	Saint-Jean-Port-Joli, L'Islet, 1,961.	Saint-Jean-Sur-Richelieu, Le Haut-Richelieu, 36,435	Saint-Jerôme, La Riviere-du-Nord, 23,916	Saint-Joachim, La Core-de-Beaupre, 1,493	Saint-Joseph-de-Seauce, Robert-Critical, 3,240	Saint-Joseph-de-Solei, 28 Bas-Nichelley, 1,97, Saint-Ioseph-du-Lac, Detx-Montagnes, 4,930	Saint-Jovite. Les Laurentides. 4:609	Saint-Jude, Les Maskoutains, 1,143	Saint-Justin, Maskinongé, 1,152	Saint-Lambert, Champlain, 20,971	Saint-Lazare, Bellechasse, 1,300	Saint-Lazare, Vaudreuil-Soulanges, 11,193	Saint-Leon-de-Standon, <i>Bellechasse</i> , 1,237 Saint-Léon-le-Grand J. Matacédia, 1,145	Saint-Leur-le-Crain, La marabeura, 1,14; Saint-Louis-de-France, Bécancour, 7.327	Saint-Louis-de-Gonzague.	Beauhamois-Salaberry, 1,380	Saint-Louis-du-Ha! Ha!, Témiscouata, 1,471	Saint-Luc, Le Haut-Richelleu, 18,371	Saint-Marachie, Bellechasse, 1,355	Saint-Maurice Ecocheville 2 295	Saint-Michel-des-Saints, Matawinie, 1,631	Saint-Narcisse, Francheville, 1,937	Saint-Nicéphore, Drummond, 9,251	Saint-Omer, Avingnon, 1,381	Saint-Pacôme, Kamouraska, 1,177	Saint-Pamphile, L'Islet, 2,990	Saint-Pascal, Kamouraska, 2,504	Les Jardins-de-Napierville, 1,960	Saint-Paul-d'Abbotsford, Rouville, 2,789	Saint-Pie, Les Maskoutains, 2,249	Saint-Pierre, L'Ille-d'Orleans, 1,982 Saint-Prosper Les Etchemins 9.467	Saint-Raphaēl, Bellechasse, 1,263	Saint-Raymond, Portneuf, 3,375	Saint-Recempteur, Les Chutes-de-la-Chaudière, 6.358	Saint-Rémi, Les Jardins-de-Napierville, 5,707	Saint-Boch-de-l'Achigan, Montcalm, 4,305	Saint-Romuald, Desjardins, 10,604	Saint-Sauveur-des-Monts, Les Pays-d'en-Haut, 2,904	Saint-Simeon, Bondventure, 1,211
S S	Sa	S o	Sa	SS C	n d	Sas	Sa	Sa	e c	n o	n o	Sa	Sa	Sa	Sa	S	7	Sa	Sa	Sa	s c	g d	n o	o co	S	Sa	Sa	Sa	eg e	es c	ສ ບໍ	o co	S	В	Sa	Sa	S o	n d	Sas	Sa	Sa	ກິດ	Sas	Sa	S o	7	Sa	Sa	S C	Sas	Sa	og /	Sa	e ပိ	Sa	Sa	n d
- CC-0	유	N-8		9-9	N.	M-10		.В-8	BB-13	4	6-15	EE-9	8-X	9-L	6	1 Y	88-3	7-10	71-0.	6. S	6.9	9 4	112		V-4	23	9-	-13		6 4	6-X-0	2 -	9 9	9-L	1-14	유	9 9	7 N	5 S	J-14	Ŧ.	2 -	J-13	유 :	7	0-15	T-16	φ.	12	3 =	W-4	0-14	.H-9	φ q	5.7	7-0.	2 5
5	88			66-16		Σ			88	0	61-555 A.I.	Ü	8-X					3	9	1		ž - 8 r	1		٧-4		ä			P-13	0	7	λ-6		١	90	0.16	^ د		٦	7:	T-11	1	Ö	7	0	٦	۲ ا	11.5		>	Ċ				1	-
									İ						i				16		699	9,3,0	o y	:							1,88					40,	200	8						3,295			48									318	į
														8					6, 2,2	L :	des, t	aaupn	Desile,	, 5,1		277	14				aska,		//e, 1			eville,	1,17	- - - - -			455		996	nes, E	2,31		m, 1,2				23,47		823	av.	2 8	ieu, 2	l,
900	198	1,284							2,892					10,01			82		spass	5,83	nrent	g g	-Gas hollo	Jane J		ent. 1	19, 2,	24	artie		-Yam		pierv		3	anch	guce,	Jielali.		384	ie, 1,	8	10.9	ontag	berry,	060.1	artige	4,153			ges, a	20	ille, 3	000	1,00	Sichel	Saint-rablen, Kimouski-Neigette, 1,636
179,0	Jp, 1,	ains,	6,073	F. 5	90,	Les Jardins-de-Napierville, 1,544	'n,	966'9	Ęst,	74.7			0	iette,	- :	21,93	9.13	760	Bellec	-Haut	98 La	9	anner de la constante	DIVI-SI	Thérèse-de-Blainville, 12.908	-Laun	leiget	13,7	nes-C		Jaure 0 021	2 8	de-Na	559	18, 91	an, Fr	le-Bei	4 030	3,778	78, 1,	<i>fauric</i>	-	eauce	W-XI	-Sala	answe ans,	S-eon	tains,	4α		oulan	aint-Etienne-de-Lauzon, Les Chules-de-la-Chandière, 8 207	nchev	1,431	abelle	Bas-F	ene.
nière.	n-To	skout	nay,	La Vallée-du-Richelleu, 11,771	le ur.	rville.	winiga	Le Centre-de-la-Mauricie, 3,998	Jean	VIIII.	La Vallee-du-Richelleu, 23,714 aint-Callyte Montcalm 4 881	399	2,99	e, Jol	1,92	llon,	y, '''	ie, 1,	and,	d'en	11s, Le	e, La	100	9 2	12.9	Saint	Jski-N	nollis	Jacq	458	, La	16.	dins-c	7BY, 1	Orlean	atisce	ouvel	Parier 9	alm, e	hemir	0-la-h	419	9//e-B	ic, De	arnols of Var	J'Orle	Веа	skoul	200	1,5	S-line	m, undièn	Fra	ngé,	nue-L	97 'F	-New
l othi	ière-d	as Ma	and,	helle	100	Vapie	Sha	Maur	Saint	ontar	inemen.	bel, 2	uville	romė	awinie	issno.	Mata	fawir	Buckl	Pay	s-Mor	eaupr	MONIE	Plain,	nville	Haut	Rimor	Rous	de-la	tier, 4	Millton	inièn	as Jar	D'Aut	île-D'	H-9p.	La N	MC, N	Monte	ss Etc	p-euti	Arth	Nouve	·le-La	eauha	L'Île-c	Tring	es Ma	irabei, fralm	ékinac	/audre	Lauzo	Grè	skind	Anto	Sore	OUSK
n, A	e, Riv	bé, Le	ie-G,	IV-RIC	-Sud.	S-019-1	ce-de	de-la-	790	de-M	10-F30	Mira	e, Ro	s-Bor	Mate	ant, R	Se. La	n, Me	n-de-	9, Les	ne-de	g-ep-	-OBS-	des	-Blai	9, 19	ine,	erine,	erine	La Jacques-Cartier, 4,428	-ep-e	101	. L	beth,	7 'el	viève	dime,	le-d	ne, A	ne, Le	ģ.	L9 A	, La	ne-sur	ne, B	nille,	m-de-	7 9	Man M	le, Me	sse, V	e-de-	e-des	e, Ma	nique, t	ire-de	2
Saint-Anollinaire. Lothinière. 1.797	rsène	Sarnal Sarth	asile Sasile	elliée-c	Sasile	lardin	3onifa	entre-	Sruno	Sruno Wan	Sallyte	Sanut	Zésair	Charle	20me	Const	Jama	Damie	Jamie	Adèle	-Agatt	Anne	Anne	Anne	se-de	Barb	Bland	Çath	Çat	edne	5 5	i d	doug	Élisa	Fami	Gene	Hene	Jean Fills	Julie	Justin	Jile, L	Mark	-Marie	Marth	-Marti Perm	Pétro	phre	Rosa	Sopre	Thèc	Thén	Shute	tienn	-Ursu	-Véro	-Victo	anne
aint-/	Saint-Arsène, Rivière-du-Loup, 1,198	Saint-Barnabé, Les Maskoutains, 1,284	Saint-Basile-le-Grand,	79 NS	Saint-Barnard-Jo-I acollo	Les	Saint-Boniface-de-Shawinigan,	O P	Saint-Bruno, Lac-Saint-Jean-Est, 2,892	Saint-Bruno-de-Montarville,	La Vallee-du-Richelleu, 23,714 Saint-Callyte Montcalm 4 681	Saint-Canut, Mirabel, 2,399	Saint-Césaire, Rouville, 2,990	aint-C	Saint-Côme, Matawinie, 1,921	Saint-Constant, Roussillon, 21,933	Saint-Damase, La Matapédia, 1.362	Saint-Damien, Matawinie, 1,760	Saint-Damien-de-Buckland, Bellechasse, 2,216	Sainte-Adèle, Les Pays-d'en-Haut, 5,837	ainte	Sainte-Anne-de-Beaupre, La Core-de-Beaupre, 3,023 . N-16	Sainte-Anne-des-Wonts, La naure-daspesie, 5,51	Sainte-Anne-des-Plaines	There	Sainte-Barbe, Le Haut-Saint-Laurent, 1,277	Sainte-Blandine, Rimouski-Neigette, 2,114	Sainte-Catherine, Roussillon, 13,724	Sainte-Catherine-de-la-Jacques-Cartier,	La Ja	Sainte-Cecile-de-Milton, La Haute-Yamaska, 1,889 Cainto-Chaire, Ballochanno, 2,021	Sainte-Croix / othinière 1.618	Saint-Édouard, Les Jardins-de-Napierville, 1.257	Sainte-Élisabeth, D'Autray, 1,559	Sainte-Famille, L'Île-D'Onleans, 913	Sainte-Geneviève-de-Batiscan, Francheville, 1,044	Sainte-Henedine, La Nouvelle-Beauce, 1,175 Cainte, Jeanne A'Ara, Maria Chandelaine, 1,18	Sainte-Jeanne-d'Aic, Mana-Criapueiaine, 1,136 Sainte-Iulia / aiommanais 24 030	Sainte-Julienne, Montcalm, 6,778	Sainte-Justine, Les Etchemins, 1,084	Saint-Elle, Le Centre-de-la-Mauricie, 1,455	Sainte-Luce, L3 Mitts, 1,419	Sainte-Marie, La Nouvelle-Beauce, 10,966	Sainte-Marthe-sur-le-Lac, Deux-Montagnes, 8,295	Sainte-Martine, <i>Beauhamols-Salaberry</i> , 2,316	Sainte-Pétronille, L'Île-d'Orleans, 1,024 .	Saint-Éphrem-de-Tring, Beauce-Sartigan, 1,248	Sainte-Rosalie, Les Maskoutains, 4,153	Saint-Esprit Montralm 1 908	Sainte-Thècle, Mékinac, 1,526	Sainte-Thérèse, Vaudreuil-Soulanges, 23,477	saint-Etienne-de-Lauzon, Les Chutes-de-la-Chand	Saint-Étienne-des-Grès, Francheville, 3,823	Sainte-Ursule, Maskinongé, 1,431	Sainte-Véronique, Antoine-Labelle, 1,088	Sainte-Victoire-de-Sorel, Le Bas-Richelleu, 2,318	Saint-rabien, Kimouski-Neigerre, 1,636
n on	S	o o	0 00		n a)	S		o o	מ	ď	0 00	S	S	S	on o	0 00	00	S	S)	o o	n c	n u	0 00)	S	S	S	S	(on o	o co	0 00	00	S	S	so o	n o	0 00	S	s c	ט מ	0 00	S	on o	o co	S	o o	n o	0 00	o o	מ	S	on o	0 00	S) (i)	n u
P-13	9-00	900	E-13	Ā	1	9	U-10	G-17	0	p 9	3 5	Z = .	7.4	7-1/	00-7	- F-1	2 4	712	G-16	14	14	4 0	0 7	9 4	P-13	12.5	P-12	FF-2	3	88-5	Ž 2	14	6-3	2	HH-16	L-12	X-5	BB-16	44-8	Y-2	9-19	2 2	7 1 2 1 2 1 2 1	W-4	X-7	E-13	P-10	= ;	5 7	120	W-6	41-99 7-5		.BB-16	W-2	8-M-8	2
	٦	Ĭ						Ĭ							٧	ľ			Ĭ	1									ľ	1	000			Ī	Ī		-	ä			1		П			Ī	1	1			Č	n		0		ľ	1
							343			000	SOS,			20												2					AGE	400,							ıρ	381			904								,						i
3,00						25	nd, 1,	93		-	oup, 1		04	7,32						145	68	43		722		u, 7.0					éhoc	ener,				2		a	2,03	3, 1,5	721		3, 16,0		q	000		1,430	380	2,741	Č	108				549	000
arville,		941	3,873			6.83	mmo	a, 2,1		1	-00-5	80	t, 1,6	helieu	578		0.023		259	te, 4,	an, 1	5, 5,4		A Siei	,	oisca		169			ç	2		*		3,05	148	5 6	aspé	nlange	, 14,7	1 640	akoise	12,0	ac	v. 172		ska,	907	ngé, k		the 3.4		002	0 -	ent, 2,	N.
Napie	1,568	re, 3,	aine,	99		oliette	II, Dr.	count	el,	4,835	Mere	2,06	auren	u-Rici	œ, 1,	628	es. 1		nta, 3,	Veiget	Sonoc	tagne	0,18	vitaor.	3	Cania		190, 1	1, 7,30		- oui	1 684	3	53,82		nçois	38, 2, 4	ic, ol	de-G	il-Sor	Took	80.0	erbroc	nges,	opula	uena	714	thaba	Ka, T,	skino	7,10	Jollet Jollet		1	1,47	Laun	D
13	nture,	ventu	ska, 4 spdela	st, 1,0	7 OS	ies, Ju	onse	émis	Carm	mole,	196°	3000	aint L	Vée-d	17-Per	90, 1,	ulano	3,810	scous	N-INSI	Manic	-Mon	BVIIIB	10/10/	4 13	ères-C	170	Quet	-Nora	100	186	Jan Jan	855	tion, t	195	nt-Fra	nlangé pinett	ri Ma	Côte	ndreu	no-du	nre, 1	w-She	Soula	1,237	I-Sag	30, 1,0	ck, Ar	ouras out B	s, Max	nerais	dare.	ard,	546	opinio nteuil,	Saint	nasse
f 10	пачел	Bona	a-Cha	Oues	- He-F	Prain	3on-C	ac, 7	-tuoM	-Mau	OTTA	hrém.	aut-Se	a Vai	Roche	pines	W-So	aple, 6	Témi	Rimor	des,	Deux	rancn	ines.	theuf	f-Rivie	1,14	np-pu	ne-du	916	ble, 3	VICOLIA	nie. 3.	somp	le, 3,	I-Sair	II-Sou	N-DVS	d, La	e, Va	Rivie	Amia	Régio	-line	ville,	ard-di.	fékina	Varwic	Kam Le H	Monts	nmel	5 P	Less	ite, 2	Arge/	Haut-	Sellec
Les J	e, Bo	ond, I	Maria	.p/t/p/	Sourle Sourle	a-des-	3-du-E	J-np-6	-np-e	-08-18	-np-e	Memp	Le He	ark, L	, Le F	lle, P.	andrei	L'Éra	Jook,	ère,	Outai	met.	alc, n	S Coll	Por	Sep	ortner	k, No	Rivie	uns, 1	L'Era	Man	atawii	L'As	Rouvill	Le Va	udreu	id to	Renar	udett	dno,	111e, 1	t, La	Vaud	t, Rou	Le Fic	he, M	-de-1	ndre,	-des-	ile, La	olse,	et-de-	Nerge	Est	t, Le	a company
Napierville, Les Jardins-de- Neuville, Portneuf, 1.013	New Carlisle, Bonaventure, 1,568	New Richmond, Bonaventure, 3,941	Normandin, Maria-Chapdelaine, 3,873	Normétal, Abitibi-Quest, 1,065	Vendreuil-Soulenge 7 050	Notre-Dame-des-Prairies, Joliette, 6,837	Notre-Dame-du-Bon-Conseil, Drummond, 1,343	Notre-Dame-du-Lac, Témiscouata, 2,193	Notre-Dame-du-Mont-Carmel	Le Centre-de-la-Mauricie, 4,835	Notre-Dame-du-Portage, Kiviere-du-Loup, 1,209 Notivelle Aribanon 2 111	Omerville, Memphrémagog, 2,068	Ormstown, Le Haut-Saint-Laurent, 1,604	Otterburn Park, La Vallée-du-Richelieu, 7,320	Pabos Mills, Le Rocher-Percé, 1,578	Papineauville, Papineau, 1,628	Pincourt, Vaudreuit-Soulanges, 10,023	Plessisville, L'Érable, 6,810	Pohénégamook, Témiscouata, 3,259	Pointe-au-Père, Rimouski-Neigette, 4,145	Pointe-aux-Outardes, Manicouagan, 1,339	Pointe-Calumet, Deux-Montagnes, 5,443	Pointe-du-Lac, Francheville, 6,197	Pontiac Les Collines-de-l'Outsousis 4.722	Pont-Bouge. Portneuf. 4.133	Port-Cartier, Sept-Rivières-Caniapiscau, 7,070	Portneuf, Portneuf, 1,470	Povungnituk, Nord-du-Québec, 1,169	Prevost, La Riviere-du-Nord, 7,308	Price, La Mitis, 1,916	Princeville, L'Erable, 3,997	Guebec, Communatie-Orbanie-Ge-Ca Bagueneau, Maniconagan, 1,684	Rawdon, Matawinie, 3,855	Repentigny, L'Assomption, 53,824	Richelieu, Rouville, 3,195	Richmond, Le Val-Saint-François, 3,053	Rigaud, Vaudreuli-Soulanges, 2,448 Dimension Dimension Nationals 24 773	Himouski, Kimouski-Neigelle, 31,773 Bimouski-Est Rimouski-Neigette 2 119	Rivière-au-Renard, La Côte-de-Gaspé, 2,035	Rivière-Beaudette, Vaudreuil-Soulanges, 1,381	Rivière-du-Loup, Rivière-du-Loup, 14,721	Robertsonville, L'Amiante, 1,829	Rock Forest, La Région-Sherbrookoise, 16,604	Rosemère, Vaudreuil-Soulanges, 12,025	Rougemont, Rouville, 1,237	Saquenay, Le Fjord-du-Saquenay, 172,000.	Saint-Adelphe, Mékinac, 1,014	Saint-Albert-de-Warwick, Arthabaska, 1,430	Saint-Alexandre, Kamouraska, 1,807 Saint-Alexandre 1 e Haut-Bichelieu, 9,380	Saint-Alexis-des-Monts, Maskinongé, 2,741	Saint-Amable, Lajemmerais, 7,105	Saint-Ambroise, Le Fjord-du-Saguenay, 2,297 Saint-Ambroise-de-Kildare, Jollette, 3,406	Saint-Anaclet-de-Lessard,	Rimouski-Neigette, 2,546	Saint-André-Est, Argenteuil, 1,471	Saint-Anicet, Le Haut-Saint-Laurent, 2,549	Coint-Amerime, Deliversese, 1,912
Napierville, <i>Les Jardins-de-Napierville</i> , 3,004 Neuville, <i>Portneuf</i> , 1,013	Vew C	New F	Normal Survey	Norme	Votre	Votre-	Notre-	Notre-	Notre-	7 e C	Notre:	2men	Comment	Otterb	Pabos	Papin	Pincol	Plessi	Pohén	Pointe	Pointe	Pointe	Sointe	Pontia	Pont-F	20rt-C	Portne	Povun	Prévo	Price,	Prince Prince	Sagille	3awd	-Jepen	Richel	Richm	Rigatu	i de	Rivière	Rivière	Rivière	Tober	3ock	Roser	Rouge	Sague	Saint-	Saint	Saint	Saint-	Saint-	Saint	Saint-	Rim	Saint-	Saint-	Caint-America / a Diviona du Mard 10 006
	-		_			_				-	_ <		_	~	_		-	_	-		- 1				-	_	_		- 1	- 1	_	- 4	-		-			- 4	_	_		_ 4		-		_ 0,	-	3, 6			5,76	0.			, 0)	5) (

APPENDIX F

Example of Request for reimbursement


	APPENDIX F / ANNEXE F													
	Request for reimbursement / Demande de remboursement													
Name / Nom				Host province or territory / Province ou territoire d'accueil										
Position / Fonction				Reimbursement for / Remb	oursement pou	r:								
Name of employer / Nom de l'employeur				Training / Formation										
Mailing address / Adresse postale				Other (specify) / Autre (préci	iser)									
				-										
For instructions on expenses, cont Please print legibly. / Écrire lisible	act your coordinator. / Pour obtenir des renseignements su ement en lettres moulées s.v.p.	· les condition	s de remboursement, comm	uniquer avec votre coordons	ateur.									
Date	Details / Détails	Receipts / Reçus*	Transportation / Transport	Living expenses / Frais de séjour	Othe Auti		TOTAL							
							0.00							
							0.00							
							0.00							
							0.00							
							0.00							
							0.00							
							0.00							
							0.00							
							0.00							
							0.00							
							0.00							
							0.00							
							0.00							
	TOTAL		0.00	0.00	0.0	0	0.00							
TOTAL 0.00 0.00 0.00 0.00 0.00 0.00 0.00 I hereby certify that this is a true statement of my expenses and that reimbursement for any of the above will not be made by any other party. / I' atteste que le présent état de dépenses est exact et que le remboursement d'une partie quelconque du montant ci-dessus ne sera pas effectué par un tiers. Name / Nom Signature (Please print. / En lettres moulées s.v.p.) Date YYYY/MM/DD AAAA/MM/JJ														
For employer's use only / F	Réservé à l'usage de l'employeur													
Name / Nom(Please	e print. / En lettres moulées s.v.p.)	Title / Titre												
Signature / Signature	- **													
DateYYY	(Y/MM/DD AAAA/MM/JJ	-	Amount paid / Montant pa	yé										
For coordinator's use only	/ Réservé à l'usage du coordonnateur													
	ū		Date											
	ottock anisinal associate for transportation and ladeing	- :c	Date	YYYY/MM/DD AAAA/MM/JJ										
	attach original receipts for transportation and lodging, lez joindre les reçus originaux du transport et de l'héb		il y a lieu.											

CENC Control Control Control Control Control Control Control Control Control Control Control Control Control Control Control Control Control Control Control Control Control Control Control Control Control Control Control Control Control Control Control Control Control Control Control Control Control Control Control Control Control Control Control Control Control Control Control Control Control Control Control Control Control Control Control Control Control Control Control Control Control Control Control Control Control Control Control Control Control Control Control Control Control Control Control Control Control Control Control Control Control Control Control Control Control Control Control Control Control Control Control Control Control Control Control Control Control Control Control Control Control Control Control Control Control Control Control Control Control Control Control Control Control Control Control Control Control Control Control Control Control Control Control Control Control Control Control Control Control Control Control Control Control Control Control Control Control Control Control Control Control Control Control Control Control Control Control Control Control Control Control Control Control Control Control Control Control Control Control Control Control Control Control Control Control Control Control Control Control Control Control Control Control Control Control Control Control Control Control Control Control Control Control Control Control Control Control Control Control Control Control Control Control Control Control Control Control Control Control Control Control Control Control Control Control Control Control Control Control Control Control Control Control Control Control Control Control Control Control Control Control Control Control Control Control Control Control Control Control Control Control Control Control Control Control Control Control Control Control Control Control Control Control Control Control Control Control Control Control Control Control Control Control Control Control C

APPENDIX G

Example of Confirmation of completed duties up to November 30

(The exact format of this appendix is subject to change)






APPENDIX H

Example of Summary of disbursements

(The exact format of this appendix is subject to change)



APPENDIX I

List of coordinators

BRITISH COLUMBIA

Mr. Marc Labelle

Coordinator

French Education Branch Ministry of Education

P.O. Box 9887, STN PROV GOVT

Victoria BC V8W 9T6

Tel.: (778) 677-4286 Fax: (250) 387-1470

Email: EDUC.Explore.Clic.Odyssey@gov.bc.ca

ALBERTA

Mr. Théodorique Zidzou

Coordinator Official Languages in Education Programs

Government of Alberta - Education 9th Floor, Commerce Place 10155 102 Street NW Edmonton AB T5J 4L5

Tel.: (780) 415-0614 Fax: (780) 422-1947

Email: EDC.Officiallang@gov.ab.ca

SASKATCHEWAN

Ms. Mariève Duguay

Coordinator Programs Branch Ministry of Education

409A Park street Regina, SK S4N 5B2

Tel.: (306) 787-6048 Fax: (306) 787-2029

Email: prog.fedprov@gov.sk.ca

MANITOBA

Ms. Michelle Landry-Nanka

Coordinator

Bureau de l'éducation française

Manitoba Education and Advanced Learning

1181 Portage Avenue, Suite 509

Winnipeg MB R3G 0T3

Tel.: (204) 945-6935 Fax: (204) 945-1625

Email: languesofficielles@gov.mb.ca

ONTARIO

Ms. Catherine Teixeira

Coordinator

French-Language Education Policy and Programs

315 Front Street West, 14th Floor

Toronto, ON M7A 0B8

Tel.: (416) 566-3657 Fax: (416) 325-2472

Email: odyssey.program@ontario.ca

QUEBEC

Mr. Aurèle Veczan

Coordinator

Direction des relations extérieures et avec les communautés autochtones, anglophone et culturelle

Ministère de l'Enseignement supérieur

Édifice Marie-Guyart

1035 rue de la Chevrotière, 26e étage

Québec QC G1R 5A5

Tel.: (418) 644-1259 ext. 2875

Fax: (418) 646-9170

Email: Odyssee-Quebec@mes.gouv.qc.ca

NEW BRUNSWICK

French as a second language

Ms. Julie McAllister

Coordinator

Department of Education and Early Childhood

Development

P.O. Box 6000 / E3B 5H1

250 King Street, Place 2000, 2nd Floor

Fredericton NB E3B 9M9

Tel.: (506) 470-0022 (celliphone)

Fax: (506) 457-7835

Email: odyssee.odyssey@gnb.ca

English as a second language and French as a first language

Mr. Marc-André Comeau

Coordinator

Department of Education and Early Childhood

Development

250 King Street, Place 2000 Fredericton NB E3B 9M9

Tel.: (506) 444-4348 Fax: (506) 457-7835

Email: odyssee.odyssey@gnb.ca

NOVA SCOTIA

Mr. Brian Marchand

Coordinator

Department of Education and Early Childhood

Development

2021 Brunswick Street P.O. Box 578

Halifax NS B3J 2S9

Tel.: (902) 424-8532 Fax: (902) 424-3937

Email: moniteur@novascotia.ca

PRINCE EDWARD ISLAND

Ms. Cécile Arsenault

Coordinator

Ministry of Education, Early Learning and Culture

Holman Centre

250 Water Street, Suite 101 Summerside PE C1N 1B6

Tel.: (902) 438-4859 Fax: (902) 438-4884

Email: ccarsenault@gov.pe.ca

NEWFOUNDLAND AND LABRADOR

Ms. Emanuela Mascarin

Coordinator

Programs and Services Division

Department of Education and Early Childhood

Development

P.O. Box 8700 St. John's NL A1B 4J6

Tel.: (709) 729-6041

Fax: (709) 729-1400

Email: emanuelamascarin@gov.nl.ca

YUKON

Mr. Pascal St-Laurent

Coordinator, French Programs Department of Education

1000 Lewes Boulevard Whitehorse YK Y1A 3H9

Tel.: (867) 332-0485 Fax: (867) 393-6339

Email: Pascal.St-Laurent@gov.yk.ca

NORTHWEST TERRITORIES

Ms. Danielle Couture Coordinator

Education operations and development

Department of Education, Culture and Employment

P.O. Box 1320, Lahm Ridge Tower, 2nd Floor Yellowknife NT X1A 2L9

Tel.: (867) 767-9353, ext: 71267

Fax: (867) 873-0109

Email: danielle_couture@gov.nt.ca

NUNAVUT

Ms. Martine St-Louis

Director

Bureau of French Education & Services (BFES)

Ministry of Education

P.O. Box 1000, STN 960 Igaluit NU XOA 0H0

Tel.: (867) 975-5627 Fax: (867) 975-5610 Email: MStlouis@gov.nu.ca

COUNCIL OF MINISTERS OF EDUCATION, CANADA

Mr. Marcel Courchesne

National Coordinator, Official Languages Council of Ministers of Education, Canada

95 St. Clair Avenue West, Suite 1106 Toronto ON M4V 1N6

Tel.: (416) 962-8100, ext. 264

Fax: (416) 962-2800

Email: m.courchesne@cmec.ca

COUNCIL OF MINISTERS OF EDUCATION, CANADA

Mr. Youssef Sammi

Senior Bookeeper

Council of Ministers of Education, Canada

95 St. Clair Avenue West, Suite 1106

Toronto ON M4V 1N6

Tel.: (416) 962-8100 Fax: (416) 962-2800 Email: y.sammi@cmec.ca

COUNCIL OF MINISTERS OF EDUCATION, CANADA

Mr. Jeremy Putt

Manager, Official Languages Council of Ministers of Education, Canada

95 St. Clair Avenue West, Suite 1106

Toronto ON M4V 1N6

Tel.: (416) 962-8100, ext. 230

Fax: (416) 962-2800 Email: j.putt@cmec.ca



